JBA consulting

Nuneaton and Bedworth Borough Council Strategic Flood Risk Assessment - Level 2

Appendix B: Flood Zone Mapping

NBBC_IND31 to NBBC_IND34

November 2012

Nuneaton and Bedworth Borough Council Town Hall Coton Road NUNEATON Warwickshire CV11 5AA

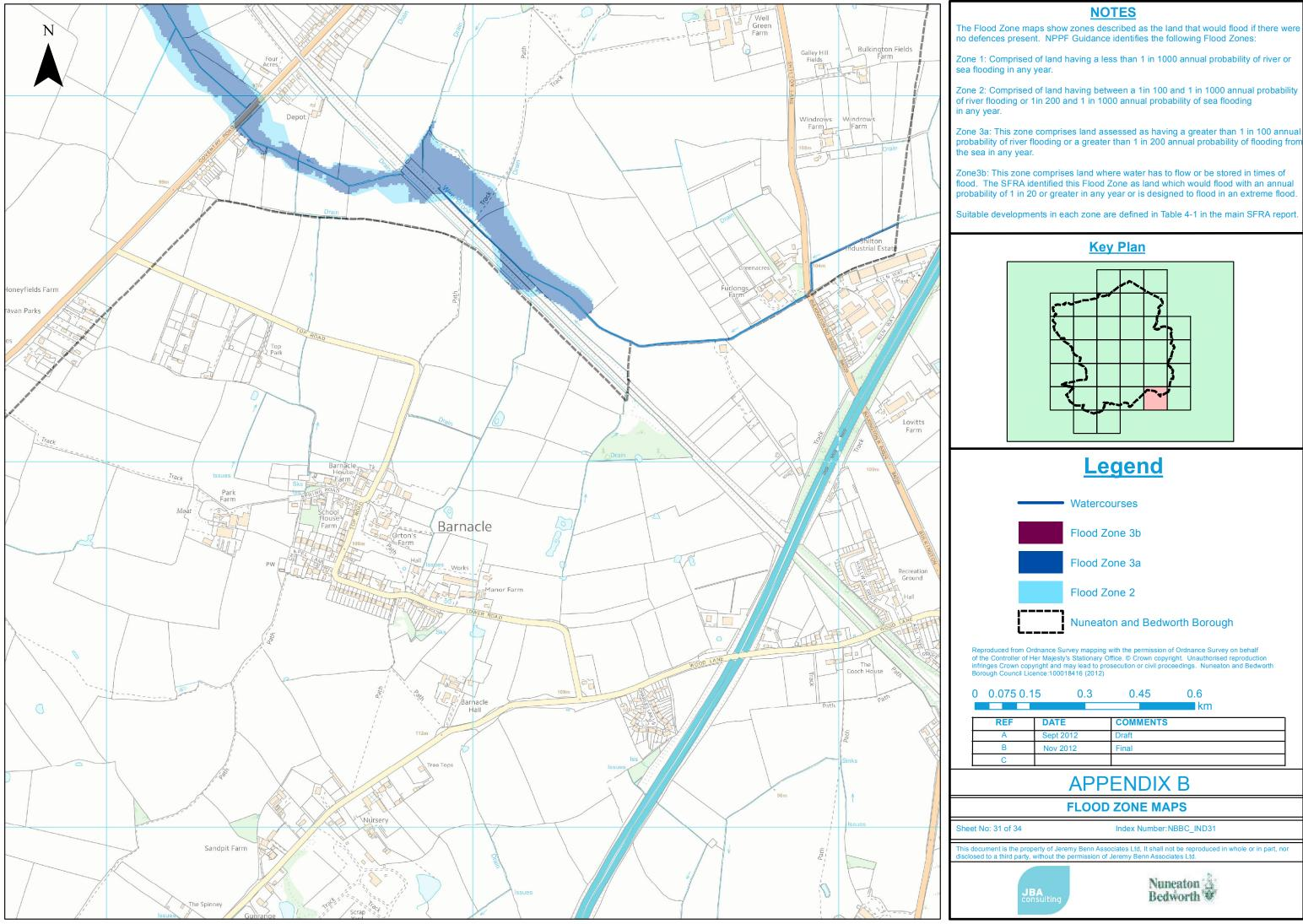


This page is intentionally left blank



B Flood Zone Mapping



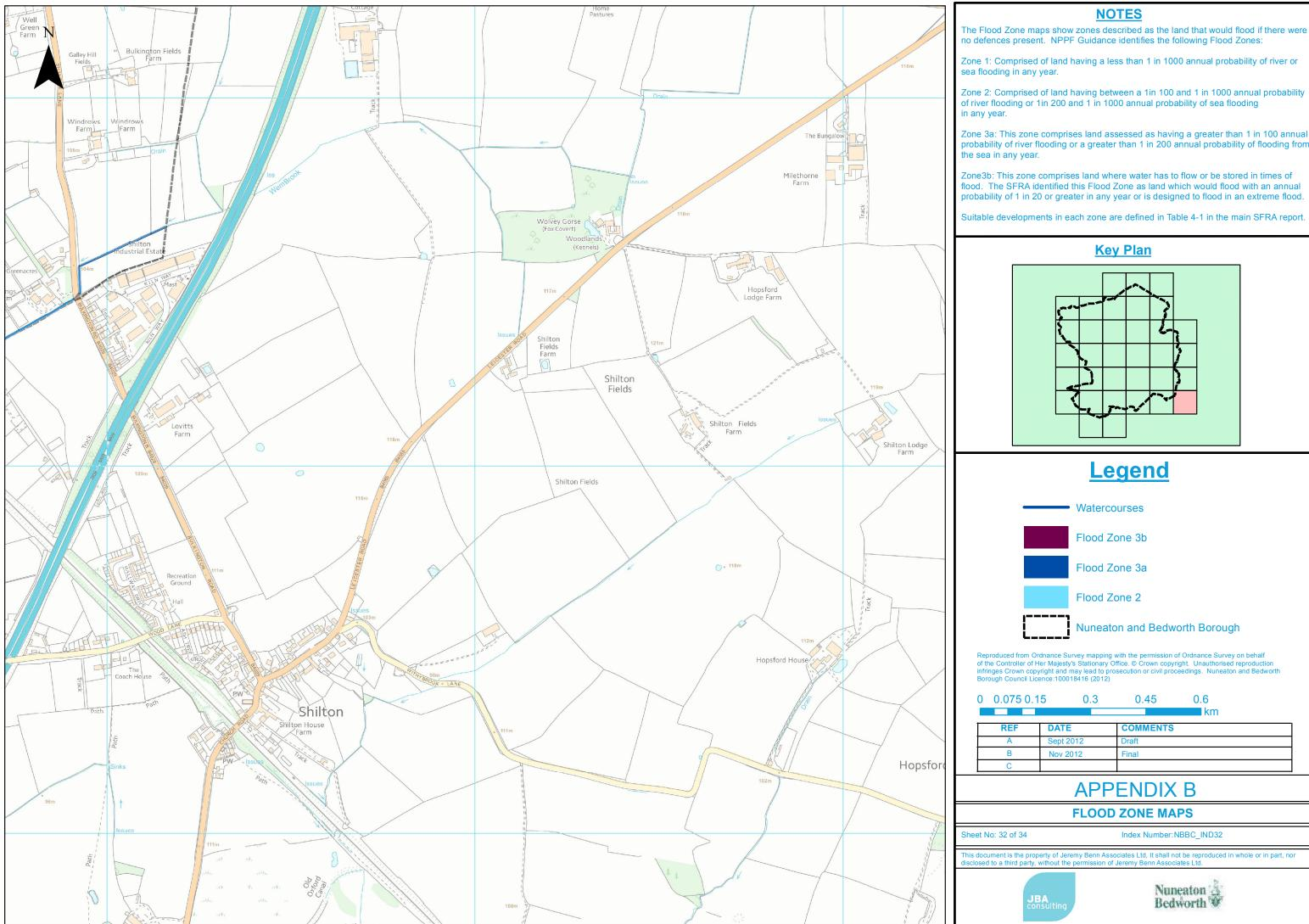


The Flood Zone maps show zones described as the land that would flood if there were

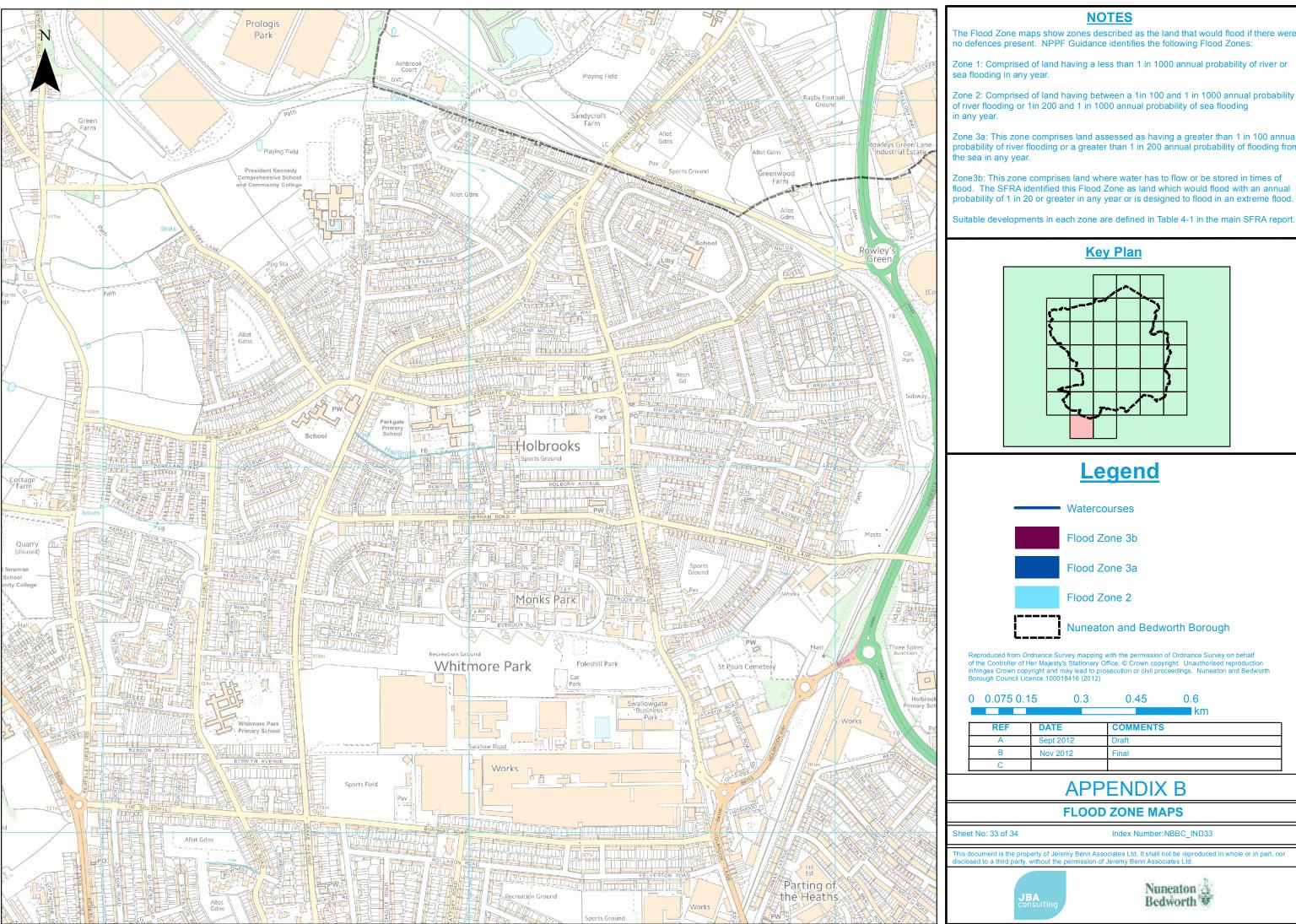
probability of 1 in 20 or greater in any year or is designed to flood in an extreme flood.

	Watercourses
	Flood Zone 3b
	Flood Zone 3a
	Flood Zone 2
[]	Nuneaton and Bedworth Borough

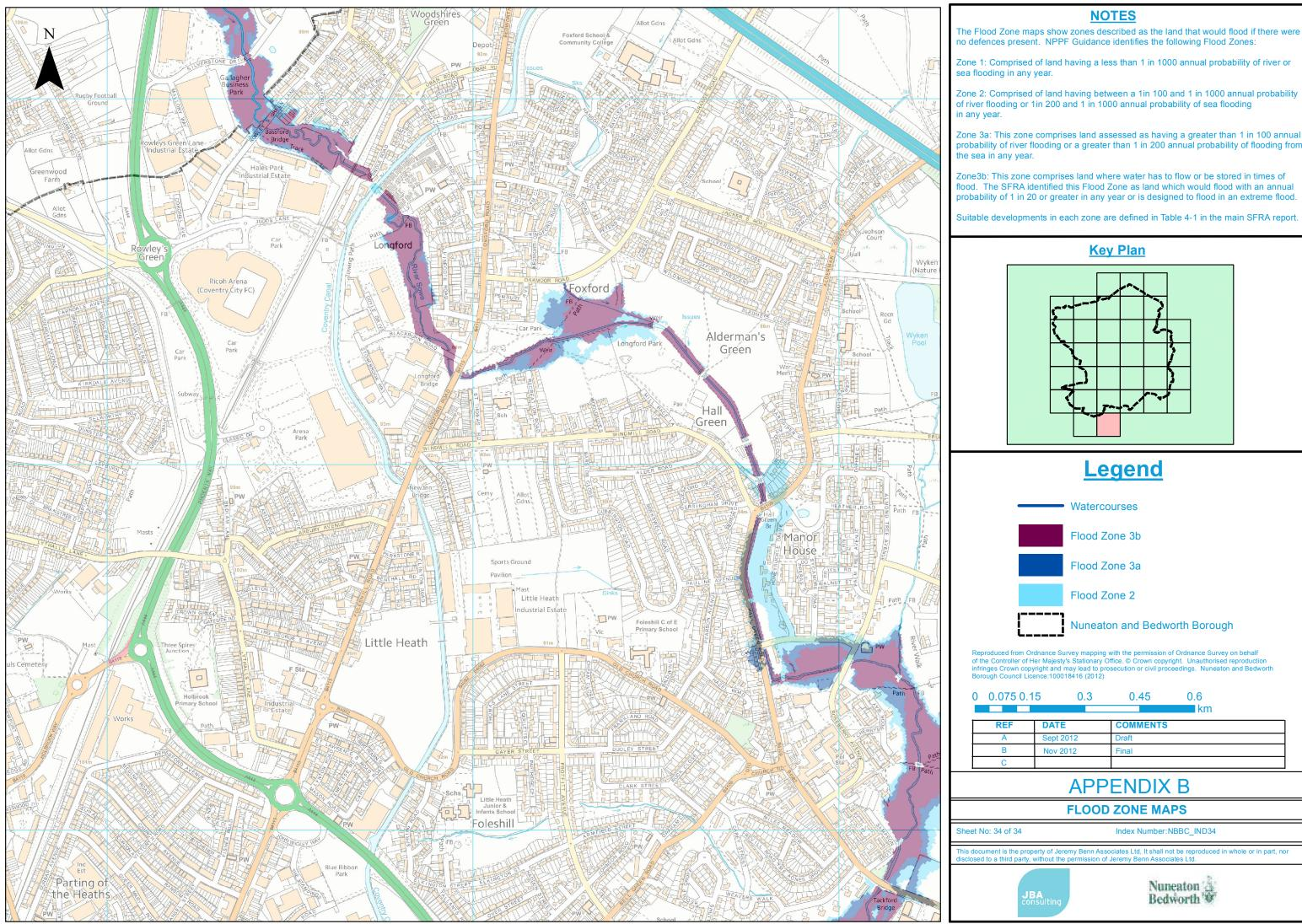
075 0.1	5 0.3	0.45	0.6	
			km	
REF	DATE	COMMENTS		
А	Sept 2012	Draft		
В	Nov 2012	Final		
С				



075 0.	15 0.3	0.45	0.6	
			km	
REF	DATE	COMMENTS		
А	Sept 2012	Draft		
В	Nov 2012	Final		
С				



075 0.	15 0.3	0.45	0.6	
			km	
REF	DATE	COMMENTS		
А	Sept 2012	Draft		
В	Nov 2012	Final		
С				



075 0.1	5 0.3	0.45	0.6	
			km	
REF	DATE	COMMENTS		
А	Sept 2012	Draft		
В	Nov 2012	Final		
С				



Offices at

Atherstone

Doncaster

Edinburgh

Haywards Heath

Limerick

Newcastle upon Tyne

Newport

Saltaire

Skipton

Tadcaster

Thirsk

Wallingford

Warrington

Registered Office South Barn Broughton Hall SKIPTON North Yorkshire BD23 3AE

t:+44(0)1756 799919 e:info@jbaconsulting.com

Jeremy Benn Associates Ltd Registered in England 3246693







Visit our website www.jbaconsulting.com