



This page is intentionally left blank



JBA Project Manager

Claire Gardner The Library St Philip's Courtyard Church Hill Coleshill B46 3AD

Revision History

Revision Ref / Date Issued	Amendments	Issued to
Draft version 1.0		 Gemma Yardley (Nuneaton and Bedworth Borough Council) Darren Henry (Nuneaton and Bedworth Borough Council) Becky Clarke (Environment Agency)
Final version 1.0	Amendments based on EA and Nuneaton and Bedworth Borough Council comments	 Gemma Yardley (Nuneaton and Bedworth Borough Council) Darren Henry (Nuneaton and Bedworth Borough Council)
Final version 1.0	Minor adjustments to Appendix A and Appendix D based on Nuneaton and Bedworth Borough Council comments	 Gemma Yardley (Nuneaton and Bedworth Borough Council) Darren Henry (Nuneaton and Bedworth Borough Council)
Draft Updated version 1.0	Updated to account for policy and data changes since 2012. Site summary tables updated and moved to Appendix D. Depth, hazard and velocity mapping moved to site summary tables Site names/codes updated	Linzi Melrose (Nuneaton and Bedworth Borough Council)
Draft Updated version 2.0	Site summary tables updated and moved to Appendix D. Depth, hazard and velocity mapping moved to site summary tables Section on updated climate change guidance provided in Chapter 6	Linzi Melrose (Nuneaton and Bedworth Borough Council)
Final Updated version 1.0	Minor text amendments	Linzi Melrose (Nuneaton and Bedworth Borough Council)

Contract

This report describes work commissioned by Nuneaton and Bedworth Borough Council. Nuneaton and Bedworth Borough Council's representative for the contract was Linzi Melrose. Andrew Waite and Claire Gardner of JBA Consulting carried out this work.

Prepared by	. Andrew Waite BSc MRes
	Analyst
Reviewed by	.Alastair Dale BSc PGDip MIAHR
	Director
	.Claire Gardner BSc MSc MCIWEM C.WEM
	Chartered Senior Analyst



Purpose

This document has been prepared as a Final Updated Report for Nuneaton and Bedworth Borough Council. JBA Consulting accepts no responsibility or liability for any use that is made of this document other than by the Client for the purposes for which it was originally commissioned and prepared.

The modelling undertaken for the SFRA is of a strategic nature and more detailed FRAs should seek to refine the understanding of flood risk from all sources to any particular site.

JBA Consulting has no liability regarding the use of this report except to Nuneaton and Bedworth Borough Council.



Acknowledgements

JBA would like to acknowledge the support of Linzi Melrose, Gemma Yardley and Darren Henry of Nuneaton and Bedworth Borough Council and Chris Clarke and Becky Clarke of the Environment Agency.

Copyright

© Jeremy Benn Associates Limited 2016

Carbon Footprint



A printed copy of the main text in this document will result in a carbon footprint of 676g if 100% post-consumer recycled paper is used and 861g if primary-source paper is used. These figures assume the report is printed in black and white on A4 paper and in duplex.

JBA is aiming to achieve carbon neutrality.



This page is intentionally left blank



Executive Summary

Nuneaton and Bedworth Borough Council is required to undertake a Level 2 Strategic Flood Risk Assessment (SFRA) as an essential part of the evidence gathering stage of the Local Plan and Local Development Plan Documents (LDPDs). The SFRA provides baseline information for use in the preparation of the Sustainability Appraisal (SA).

The requirement for the preparation of SFRAs is outlined in the National Planning Policy Framework (NPPF) and Planning Policy Guidance. This requires Local Planning Authorities (LPAs) to take a lead role in local flood risk and development planning. This is needed in order to demonstrate that sufficient consideration has been given to flood risk at all stages of the planning process. The objective is to avoid inappropriate development in higher risk areas.

The SFRA constitutes one of a number of planning tools that enables the Local Authorities to select and develop sustainable site allocations away from areas of greatest vulnerability of flooding in the Nuneaton and Bedworth Borough. The assessment includes allocations sites that are proposed for the Borough Plan.

The report discusses the flood risk within Nuneaton and Bedworth Borough as a whole, allowing informed decisions to be taken when allocating future development sites, and sets out the procedure to be followed when assessing sites in the future. The SFRA will form part of the evidence base used to inform the Borough Plan and assist the authority to make the spatial planning decisions required.

Changes to high level planning, policy and guidance since the Level 1 SFRA have been identified and taken into account in preparing this SFRA.

A review of existing information and execution of additional flood modelling work has identified the level of flood risk in the Nuneaton and Bedworth Borough from fluvial and other sources. An assessment of the impact of climate change on flood risk in the catchment has also been assessed. A review of flood defence and flood risk management measures has also been undertaken, including an assessment of residual and future risk.

Canal breach assessment has been undertaken for proposed development sites where the canal flows through, or bounds, the site. Breach extent, depth, hazard and velocity mapping has been provided with the report. In addition, the residual risk from Seeswood Pool reservoir has been considered.

The Flood Map for Surface Water has been used in this SFRA to determine the level of risk from surface water. This is consistent with the Locally Agreed Surface Water Information defined in the Warwickshire Preliminary Flood Risk Assessment. In addition, critical drainage areas have been identified and Green Infrastructure assessed.

Maps and GIS layers have been provided with the report showing the extents of Flood Zones 2, 3a and 3b, and the effects of climate change on the extent of Flood Zone 3a.

An overview of flood risk within the Borough has been undertaken, allowing the Council to apply the Sequential Test. This SFRA provides advice on any site-specific requirements for a flood risk assessment, and advises the Council on the use of the Exception Test should the Sequential Test be passed.

In addition, concise outline information has been included that describes the requirements for developers preparing Flood Risk Assessments, with supporting guidance on reducing flood risk and making development safe, including Sustainable Urban Drainage Systems (SUDS) and flood mitigation measures. Advice is also given on environmental improvement opportunities and other issues to consider as part of a development proposal.

Recommendations

- It is recommended that the mapping produced for the Level 2 SFRA is used in preference to the Level 1 SFRA when identifying flood risk within the Nuneaton and Bedworth Borough.
- It is recommended that developers refer to the FRA recommendations provided in the proposed development site summary tables in Section 8.3 as well as the general guidance on flood risk assessment in Section 12.



The key requirements for future development are summarised below:

- All sites within Zones 2 and 3 will require a detailed Flood Risk Assessment in accordance with NPPF, making reference to Sections 8.3 and 12, and associated maps of this report. Consultation with the Environment Agency is strongly recommended at an early stage in the FRA process.
- The layout of buildings and access routes should adopt a sequential approach, steering buildings (and hence people) towards areas of lowest risk within the boundaries of the site. This will also ensure that the risk of flooding is not worsened by, for example, blocked flood flow routes.
- The FRA requirements defined in Section 12 of this Level 2 SFRA must be considered for all future development brought forward.
- Investigation of further flood defence measures within the Borough is recommended as part of the LLFA' Local Flood Risk Management Strategy. Suggested measures for investigation include storage or wetland areas upstream on the Wem or Bar Pool Brooks.
- Any development adjacent to the canals should take account of residual risk from breach
 or failure and it is recommended the development incorporates a buffer zone next to the
 canal to allow access for maintenance and repair, should it be required.
- Any development downstream of Seeswood Pool, shown to be at risk on the EA's
 reservoir flood map, should take account of this residual risk and consider using the
 areas of the sites potentially affected by reservoir failure as public open space.
- Where critical structures/features have been identified it is recommended the council
 investigate ownership of these structures/features, and undertake further assessment
 where required, to determine whether designation of the structure/feature is needed.
- Nuneaton and Bedworth Borough Council, the Environment Agency, Severn Trent Water and Warwickshire County Council should work closely together, using the Critical Drainage Area outputs from the SFRA as a starting point, to identify any requirement for, potential locations of, and priorities for SWMPs. They should identify particular hotspots where surface water solutions can be identified or more detailed modelling is needed.
- The evidence base provided in the Level 2 SFRA should be used to enhance the Nuneaton and Bedworth Green Infrastructure Plan¹. River corridors identified as functional floodplains are an excellent linkage of GI and can provide storage during a flood event. Areas identified within the urban environment or upstream of a critical surface water flood area should be incorporated into council GI strategies. Opening up land to create flow paths or flood storage areas can help protect current and future property.
- The Level SFRA is a living document and should be periodically updated when new information on flood risk, flood warning or new planning guidance or legislation becomes available.

Use of SFRA Data

Whilst all data used in the preparation of this SFRA has been supplied to the LPA (including, for example, reports, mapping, GIS and modelled data) there is a need to maintain controls over the data and how it is applied and modified. It is anticipated that the SFRA and associated maps will be published on the Council's website as PDFs. As the central source of SFRA data, these maps will be available to download.

The LPA will be able to use the modelled output (depths, hazards and outlines) for internal use. The use of this information must consider the context within which it was produced. The use of this data will fall under the license agreement between the LPA and the Environment Agency as it has been produced using Environment Agency data. It should be remembered that the modelling undertaken for the SFRA is of a strategic nature and more detailed FRAs should seek to refine the understanding of flood risk from all sources to any particular site.

SFRA data should not be passed on to third parties outside of the LPA. Any third party wishing to use existing Environment Agency flood risk datasets should contact External Relations in the Environment Agency Midlands Region.

¹ Nuneaton and Bedworth Green Infrastructure Plan: Final Report (Nuneaton and Bedworth Borough Council, 2009) 2016s4010 NBBC SFRA Updated FINAL v1.0.doc



Contents

Execut	ive Summary	. VI
1	Introduction	. 1
1.1	About this report	
1.2 1.3	SFRA objectives	
1.4	Approach	
1.5	Consultation	. 4
2	The Planning Framework and Flood Risk Policy	
2.1	Introduction	
2.2	Flood Risk Regulations (2009) and Flood and Water Management Act (2010) Localism Act	
2.4	National Planning Policy Framework	. 8
2.5	Water Cycle Strategy	
2.6 2.7	Surface Water Management Plans Catchment Flood Management Plans	
2.8	Association of British Insurers: Guidance on Insurance and Planning in Flood	. 10
	Risk Areas for Local Planning Authorities in England	
2.9	Implications for Nuneaton and Bedworth	
3	Understanding flood risk in Nuneaton and Bedworth	
3.1 3.2	Historic flooding	
3.2	Topography, geology, soils and hydrology Catchment Flood Management Plans	
3.4	Defences	
3.5	Flood Warning Areas	. 18
4	How flood risk is assessed	. 21
4.1	Definitions	
4.2 4.3	Using SFRA risk information Possible responses to flooding	
5	Mapping and risk based approach	
5.1	Summary of mapping for all sources of flood risk	
5.2	Other relevant flood risk information	
5.3	Sequential approach	. 28
5.4	Applying the Sequential Test and Exception Test to individual planning applications	. 29
6	Climate Change	. 31
6.1	Revised Climate Change Guidance	. 31
6.2	Peak River Flows	
6.3 6.4	Peak rainfall intensity allowance	
6.5	Climate change mapping in the SFRA	
7	Overview of future development	
7.1	Review of future development	. 35
8	Summary assessment of proposed development sites	. 37
8.1	Introduction	. 37
8.2	Surface Water Drainage Assessment	
8.3	Updated summary tables and maps	
9	Flood Risk from Canals	
9.1 9.2	IntroductionFlood Risk from Canals	
9.2	Canal Inundation Methodology	
	<u> </u>	-



Contents

9.4 9.5 9.6 9.7	Data Availability	41 41
10	Flood defences and critical structures	45
10.1 10.2	Flood defences	_
11	Critical Drainage Areas and Green Infrastructure	51
11.1 11.2	Critical Drainage Areas Green Infrastructure	
12	FRA requirements	55
12.1 12.2	Over-arching principles	55
12.3 12.4 12.5	Mitigation Measures	56
12.6 12.7 12.8	Managing Flood Risk from other Sources	62 63
12.0 13	Making Space for Water Summary and recommendations	
13.1 13.2 13.3	Summary Recommendations Use of SFRA Data	65 65
Appen	dices	I
Α	Level 1 SFRA Supplement	II
В	Flood Zone Mapping	V
С	Climate Change Mapping	VII
D	Detailed site summary tables	IX
E	Canal Inundation Mapping	
F	Surface Water Mapping	XIII



List of Figures

Figure 1-1: Study extent	1
Figure 1-2: Flood Risk Management Hierarchy	3
Figure 2-1: Flood Risk Regulation Requirements	5
Figure 2-2: Flood risk and the preparation of Local Plans†	9
Figure 3-1: Extent of River Anker & Associated Watercourses	14
Figure 3-2: Extent of River Sowe & Associated Watercourses	15
Figure 3-3: Nuneaton flood defences	17
Figure 3-4: Bedworth flood defences	18
Figure 3-5: Flood Warning Areas	20
Figure 4-1: Uses of SFRA information	22
Figure 4-2: Flood Zone definition	22
Figure 9-1: Canal Inundation at site HSG11	41
Figure 9-2: Canal inundation at Site HSG3 (Scenario One)	42
Figure 9-3: Canal inundation at Site HSG3 (Scenario Two)	43
Figure 10-1: Overtopping of cut-off embankments in an extreme event (1 in 1000 year)	46
Figure 10-2: Removal of cut-off embankments in a 1 in 20-year event	46
Figure 10-3: Removal of cut-off embankments in a 1 in 100-year event	47
Figure 10-4: Assessment of future flood risk on the River Anker if current defence level is maintained.	48
Figure 11-1: Possible Critical Drainage Areas	52
Figure 12-1: Four pillars of SuDS design	56
Table 12-2: Overcoming SuDS constraints	59



List of Tables

Table 1-1: SFRA Report Contents	2
Table 2-1: Roles and Responsibilities in Warwickshire	11
Table 3-1: Defence asset condition rating	16
Table 3-2: Summary of flood defences in Nuneaton and Bedworth	17
Table 4-1: Flood Zone descriptions	23
Table 6-1: Peak river flow allowances for the Severn river basin district (River Sowe and tributaries)	31
Table 6-2: Peak river flow allowances for the Humber river basin district (River Anker and tributaries)	31
Table 6-3: Peak rainfall intensity allowance in small and urban catchments	32
Table 8-1: Summary of SUDS Categories	38
Table 10-1: Designation conditions	49
Table 11-1: Possible Critical Drainage Areas	51
Table 11-2: GI Zones	54
Table 12-1: Example SUDS Techniques	58



Abbreviations and Glossary of Terms

Term	Definition	
1D model	One-dimensional hydraulic model	
2D model	Two-dimensional hydraulic model	
AEP	Annual Exceedance Probability	
CC	Climate change- Long term variations in global temperature and weather patterns caused by natural and human actions.	
CDA	Critical Drainage Area - A discrete geographic area (usually a hydrological	
CDA	catchment) where multiple and interlinked sources of flood risk (surface water, groundwater, sewer, main river and/or tidal) cause flooding in one or more Local Flood Risk Zones during severe weather thereby affecting people, property or local infrastructure.	
CFMP	Catchment Flood Management Plan- A high-level planning strategy through which the Environment Agency works with their key decision makers within a river catchment to identify and agree policies to secure the long-term sustainable management of flood risk.	
CIRIA	Construction Industry Research and Information Association	
Cumecs	The cumec is a measure of flow rate. One cumec is shorthand for cubic metre per second; also m ³ /s (m ³ s-1).	
Defra	Department for Environment, Food and Rural Affairs	
DEM	Digital Elevation Model	
Designated Feature	A form of legal protection or status reserved for certain key structures or features that are privately owned and maintained, but which make a contribution to the flood or coastal erosion risk management of people and property at a particular location.	
DG5 Register	A water-company held register of properties which have experienced sewer flooding due to hydraulic overload, or properties which are 'at risk' of sewer flooding more frequently than once in 20 years.	
DPD	Development Plan Documents	
DTM	Digital Terrain Model	
EA	Environment Agency	
EU	European Union	
FEH	Flood Estimation Handbook	
Flood defence	Infrastructure used to protect an area against floods as floodwalls and embankments; they are designed to a specific standard of protection (design standard).	
Flood Risk Area	An area determined as having a significant risk of flooding in accordance with guidance published by Defra and WAG (Welsh Assembly Government).	
Flood Risk Regulations	Transposition of the EU Floods Directive into UK law. The EU Floods Directive is a piece of European Community (EC) legislation to specifically address flood risk by prescribing a common framework for its measurement and management.	
Floods and Water Management Act	Part of the UK Government's response to Sir Michael Pitt's Report on the Summer 2007 floods, the aim of which is to clarify the legislative framework for managing surface water flood risk in England.	
Fluvial Flooding	Flooding resulting from water levels exceeding the bank level of a main river	
FRA	Flood Risk Assessment - A site specific assessment of all forms of flood risk to the site and the impact of development of the site to flood risk in the area.	
FZ	Flood Zones	
GI	Green Infrastructure – a network of natural environmental components and green spaces that intersperse and connect the urban centres, suburbs and urban fringe	
Ha	Hectare	
HOST	A delineation of UK soil types according to their hydrological properties to produce the 29-class Hydrology of Soil Types (HOST) classification. It is available as a 1km grid.	
IDB	Internal Drainage Board	
JBA	Jeremy Benn Associates	
LDDs	Local Development Documents	



LDF	Local Development Framework		
LFRMS	Local Food Risk Management Strategy		
LIDAR	Light Detection and Ranging		
LLFA	Lead Local Flood Authority - Local Authority responsible for taking the lead		
	on local flood risk management		
LPA	Local Planning Authority		
mAOD	metres Above Ordnance Datum		
Main River	A watercourse shown as such on the Main River Map, and for which the Environment Agency has responsibilities and powers		
NBBC	Nuneaton and Bedworth Borough Council		
NFCDD	National Flood and Coastal Defence Database		
NPPF	National Planning Policy Framework		
NRD	National Receptor Dataset – a collection of risk receptors produced by the Environment Agency		
Ordinary Watercourse	All watercourses that are not designated Main River. Local Authorities or, where they exist, IDBs have similar permissive powers as the Environment Agency in relation to flood defence work. However, the riparian owner has the responsibility of maintenance.		
OS NGR	Ordnance Survey National Grid Reference		
PFRA	Preliminary Flood Risk Assessment		
Pitt Review	Comprehensive independent review of the 2007 summer floods by Sir Michael Pitt, which provided recommendations to improve flood risk management in England.		
PPG	Planning Policy Guidance – superseded by the NPPF		
PPS25	Planning and Policy Statement 25: Development and Flood Risk		
ReFH	Revitalised Flood Hydrograph		
Resilience Measures	Measures designed to reduce the impact of water that enters property and businesses; could include measures such as raising electrical appliances.		
Resistance Measures	Measures designed to keep flood water out of properties and businesses; could include flood guards for example.		
Risk	In flood risk management, risk is defined as a product of the probability or likelihood of a flood occurring, and the consequence of the flood.		
Return Period	Is an estimate of the interval of time between events of a certain intensity or size, in this instance it refers to flood events. It is a statistical measurement denoting the average recurrence interval over an extended period of time.		
SAB	SUDS Approval Body - responsible for approving, adopting and maintaining drainage plans and SUDS schemes that meet the National Standards		
Sewer flooding	Flooding caused by a blockage or overflowing in a sewer or urban drainage system.		
SHLAA	Strategic Housing Land Availability Assessment - The Strategic Housing Land Availability Assessment (SHLAA) is a technical piece of evidence to support the Core Strategy and Sites & Policies Development Plan Documents (DPDs). Its purpose is to demonstrate that there is a supply of housing land in the District which is suitable and deliverable.		
SFRA	Strategic Flood Risk Assessment		
Stakeholder	A person or organisation affected by the problem or solution, or interested in the problem or solution. They can be individuals or organisations, includes the public and communities.		
SPRHOST	Standard Percentage Runoff (%) associated with each HOST soil class		
SUDS	Sustainable Drainage Systems - Methods of management practices and control structures that are designed to drain surface water in a more sustainable manner than some conventional techniques		
Surface water flooding	Flooding as a result of surface water runoff as a result of high intensity rainfall when water is ponding or flowing over the ground surface before it enters the underground drainage network or watercourse, or cannot enter it because the network is full to capacity, thus causing what is known as pluvial flooding.		
SWMP	Surface Water Management Plan - The SWMP plan should outline the preferred surface water management strategy and identify the actions, timescales and responsibilities of each partner. It is the principal output from the SWMP study.		
uFMfSW	Updated Flood Map for Surface Water		
WFD	Water Framework Directive		



1 Introduction

1.1 About this report

Nuneaton and Bedworth Borough Council's Level 2 Strategic Flood Risk Assessment (SFRA) report compliments the supporting document "Strategic Flood Risk Assessment for Local Development Framework Level 1, January 2008". This Level 2 SFRA has been prepared to build on the work that was included in the Level 1 SFRA and provide appropriate supporting evidence for the Nuneaton and Bedworth Borough Plan.

In particular Nuneaton and Bedworth Borough Council have identified that the Level 2 SFRA should provide a detailed assessment of the following areas, taking into consideration the Council's future growth and the onset of climate change.

- · Provide a detailed assessment of the flood hazard within the flood zone
- Provide information on existing defences and flood risk management measures
- Provide information on breaching and overtopping of flood defences

This document has been prepared under the requirements of the National Planning Policy Framework (NPPF) and Planning Practice Guidance published in March 2012 and 2014 respectively.

The extent of the study area, including the principal watercourses, is shown in Figure 1-1.

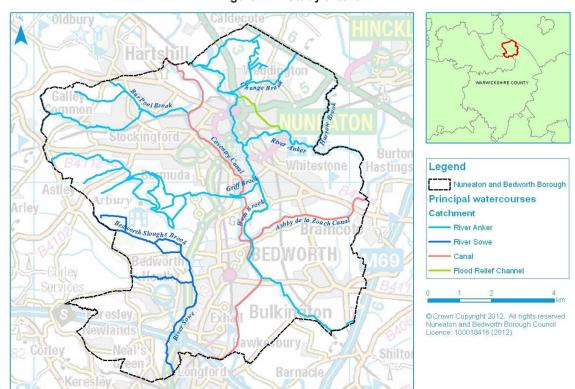


Figure 1-1: Study extent

1.2 SFRA objectives

The SFRA will form an integral part of the Council's evidence base in terms of identifying locations for development and preparation of flood risk policies in the Local Development Framework. The primary objective of the SFRA is to be part of the evidence base supporting the Borough Plan to inform Core Strategy allocations so they are in accordance with the NPPF².

² National Planning Policy Framework (Department for Communities and Local Government, March 2012) 2016s4010 NBBC SFRA Updated FINAL v1.0.doc



In order to achieve this, the Planning Practice Guidance³ states that SFRAs need to provide sufficient detail on all types of flood risk to enable the Local Planning Authority (LPA) to:

- Apply the Sequential and, where necessary, Exception Tests in determining land use allocations
- Refine information on the areas that may flood, taking into account other sources of flooding and the impacts of climate change;
- Inform the Sustainability Appraisal of local development documents
- Prepare appropriate policies for flood risk management for these areas
- Identify the level of detail required for site-specific flood risk assessments
- Determine the acceptability of flood risk in relation to emergency planning capability.

The SFRA should also

- · Identify strategic measures (if required) that are needed to support new development
- Influence and provide evidence that assists when making decisions on windfall planning applications.

1.3 SFRA user guide

Table 1-1 summarises the contents of this report.

Table 1-1: SFRA Report Contents

tano i ii ci i i i i i i i i i i i i i i i				
Section	Contents			
1. Introduction	Provides a background to the study, defines objectives, outlines the approach adopted and the consultation performed			
2 The Planning Framework and Flood Risk Policy	Provides details on recent changes to planning and flood risk policies.			
Understanding flood risk in Nuneaton and Bedworth	Gives an introduction to the assessment of flood risk and provides an overview of the characteristics of flooding affecting the Nuneaton and Bedworth area. Provides a summary of responses that can be made to flood risk, together with policy and institutional issues that should be considered.			
4. How Flood Risk is Assessed	Provides an overview of flooding and risk and flood zones			
5. Mapping and Risk-based Approach	Summary of the modelling used for the assessment. Description of mapping that should be used for Sequential and Exception testing. Application of the Sequential Approach and Sequential/Exception Test process.			
6. Climate Change	Overview of climate change policy and guidance.			
7. Overview of future development	Summarises the development proposals for the Nuneaton and Bedworth area			
Summary assessment of proposed development sites	Summary of risk to site allocations proposed in the Borough Plan. Tabulated information and maps summarising risks to site allocations located within Flood Zones, including specific requirements for FRAs.			
9. Flood risk from canals	Summarises main flood risk from canals, assessment methodology and canal breach flood risk to proposed development sites, where applicable.			

 ³ Planning Practice Guidance (March 2014)
 2016s4010 NBBC SFRA Updated FINAL v1.0.doc



Section	Contents	
10. Flood defences and "critical structures"	Assessment of residual risk from flood defences, including future protection from climate change. Identification of possible 'designated features' that affect flood risk.	
11. Critical Drainage Areas and Green Infrastructure	Identification of Critical Drainage Areas (CDAs) which, if developed, may significantly increase flood risk downstream or to the wider community.	
12. FRA requirements	Identifies the scope of the assessments that must be submitted in FRAs supporting applications for new development.	
13. Summary and recommendations	Reviews Level 2 SFRA and its implications.	

1.4 Approach

1.4.1 General Assessment of Flood Risk

The flood risk management hierarchy underpins the risk-based approach and is the basis for making all decisions involving development and flood risk. When using the hierarchy, account should be taken of

- the nature of the flood risk (the source of the flooding);
- the spatial distribution of the flood risk (the pathways and areas affected by flooding);
- climate change impacts; and
- the degree of vulnerability of different types of development (the *receptors*).

Site allocations should reflect the application of the Sequential Test using the maps produced for this SFRA. The information in this SFRA should be used as evidence and, where necessary, reference should also be made to relevant evidence in other documents referenced in this report. The Flood Zone maps and flood risk information on other sources of flooding contained in this SFRA should be used where appropriate to apply the Sequential Test.

Where other sustainability criteria outweigh flood risk issues, the decision making process should be transparent. Information from this SFRA should be used to justify decisions to allocate land in areas at high risk of flooding.

The flood risk management hierarchy is summarised in Figure 1-2.

STEP ONE **STEP FOUR** STEP FIVE **STEP TWO** STEP THREE **MANAGE MITIGATE ASSES AVOID ASSES** e.g. SuDS, e.g. Flood Appropriate Apply the Apply the Sequential Flood Risk Sequential resilient design, flood approach Test at site Assessment construction defences

Figure 1-2: Flood Risk Management Hierarchy

1.4.2 Technical Assessment of Flood Hazards

Flood risk within the Nuneaton and Bedworth Borough has been assessed by using and enhancing computer models supplied by the Environment Agency, existing Environment Agency Flood Zone mapping, and additional modelling undertaken as part of this SFRA. In particular:

- The River Anker hydraulic model, supplied by the Environment Agency, has been run for a suite of return periods to improve understanding of flood risk along the River Anker.
- Modelled outlines using Jflow+ have been developed to determine Flood Zone 3a, Flood Zone 3b and Flood Zone 2 for the following watercourses
 - Change Brook
 - Un-named drains flowing into Seeswood Pool



- o Un-named drains at Arbury Park and Dennis Farm
- o Un-named drains at Arbury Mill Farm and Griff Lodge
- Un-named drain to the north of Nuneaton, flowing from the A5 south west to join the Anker downstream of Weddington.
- Un-named drain flowing southwards joining the Change Brook at Glenfield Avenue, Weddington
- Un-named drain joining Bedworth Sloughs Brook downstream of Bedworth Sloughs
- The updated Flood Map for Surface Water (uFMfSW) has been used to assess the level of risk from surface water

1.4.3 Scope of Assessment

A Level 1 SFRA was completed in January 2008, comprising of a desk-based study collating existing information to allow application of the Sequential Test and to identify whether the application of the Exception Test is likely to be necessary. Nuneaton and Bedworth Borough Council has undertaken an initial Sequential Test to identify sites with medium and high flood risk.

To progress with or discount these sites, it is necessary to undertake an increased level of assessment throughout the study area. This Level 2 SFRA has been prepared to provide sufficient details to apply the Exception Test. This includes providing information such as:

- Flood probability
- Flood depth
- Flood velocity
- Other information which might be used to define the outcomes of the Exception Test

1.5 Consultation

The following parties (external to Nuneaton and Bedworth Borough Council) have been consulted during the preparation of this version of the SFRA:

- The Environment Agency
- Severn Trent Water

Warwickshire County Council has also provided data for use in this study.



2 The Planning Framework and Flood Risk Policy

2.1 Introduction

The overarching aim of planning policy on development and flood risk is to ensure that flood risk is taken into account at all stages of the planning process. The purpose of this section of the report is to highlight the main changes to the planning framework and flood risk responsibilities since the Level 1 SFRA was published in 2008. These changes have been taken into account in preparing this Level 2 SFRA.

2.2 Flood Risk Regulations (2009) and Flood and Water Management Act (2010)

2.2.1 Background

The Flood Risk Regulations (2009) are intended to translate the current EU Floods Directive into UK law and place responsibility upon all Lead Local Flood Authorities (LLFAs) to manage localised flood risk. Under the Regulations, the responsibility for flooding from rivers, the sea and reservoirs lies with the Environment Agency; however, responsibility for local and all other sources of flooding rests with LLFAs. In the instance of this SFRA, the LLFA is Warwickshire County Council.

Figure 2-1 illustrates the steps that have / are being taken to implement the requirements of the EU Directive in the UK via the Flood Risk Regulations.

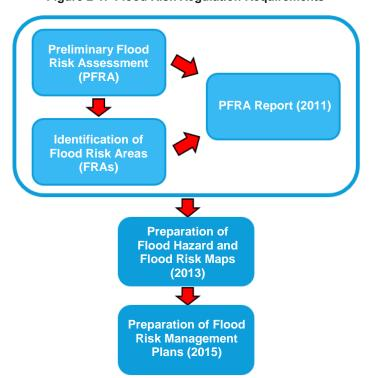


Figure 2-1: Flood Risk Regulation Requirements

Under this action plan and in accordance with the Regulations, LLFAs had the task of preparing a Preliminary Flood Risk Assessment (PFRA) report. The PFRA document that covers the study area was published by Warwickshire County Council in 2011.

Under the Regulations the Environment Agency exercised an 'Exception' and did not prepare a PFRA for risk from rivers, reservoirs and the sea. This then made it a requirement for the Environment Agency to prepare and publish a Flood Risk Management Plan (FRMP). The



FRMP process adopts the same catchments as used in the preparation of River Basin Management Plans, in accordance with the Water Framework Directive. Nuneaton and Bedworth Borough falls under two FRMPs – the River Severn FRMP and the River Humber FRMP. The FRMPs summarise the flooding affecting the area and describes the measures to be taken to address the risk in accordance with the Flood Risk Regulations.

2.2.2 Flood and Water Management Act, 2010

The Flood and Water Management Act (2010)⁴ aims to create a simpler and more effective means of managing both flood risk and coastal erosion and implements Sir Michael Pitt's recommendations following his review of the 2007 floods. The FWMA received Royal Assent in April 2010.

Warwickshire County Council as LLFA has to develop a Local Flood Risk Management Strategy under the Act, in consultation with local partners. This is discussed further in Section 2.2.5. This Strategy acts as the basis and discharge of duty for Flood Risk Management co-ordinated by Warwickshire County Council. The draft strategy was consulted on twice, firstly between January and March 2015 and then secondly in September 2015. The second consultation process closed on 9th January 2016.

Local authorities are responsible for flooding management relating to 'Ordinary Watercourses' (i.e. smaller ditches, brooks), with the Environment Agency responsible for 'Main Rivers'.

When considering planning applications, Local Planning Authorities should consult LLFAs on the management of surface water in order to satisfy that:

- the proposed minimum standards of operation are appropriate
- through the use of planning conditions or planning obligations, there are clear arrangements for on-going maintenance over the development's lifetime.

The FWMA will also update the Reservoirs Act 1975 by reducing the capacity of reservoir regulation from 25,000m³ to 10,000m³. Phase 1 has been implemented in 2013 requiring large raised reservoirs to be registered to allow the Environment Agency to categorise whether they are 'high risk' or 'not high risk'.

2.2.3 Lead Local Flood Authorities

The FWMA established Lead Local Flood Authorities (LLFAs). Warwickshire County Council are the LLFA for the Nuneaton and Bedworth administrative area. Duties for LLFAs include:

- Local Flood Risk Management Strategy (LFRMS): LLFAs must develop, maintain, apply and monitor an LFRMS to outline how they will manage flood risk, identify areas vulnerable to flooding and target resources where they are needed most.
- Flood Investigations: When appropriate and necessary LLFAs must investigate and report on flooding incidents (Section 19 investigations).
- Register of Flood Risk Features: LLFAs must establish and maintain a register of structures or features which, in their opinion, are likely to have a significant effect on flood risk in the LLFA area.
- Designation of Features: LLFAs may exercise powers to designate structures and features that affect flood risk, requiring the owner to seek consent from the authority to alter, remove or replace it.
- Consenting: When appropriate LLFAs will perform consenting of works on Ordinary Watercourses.

On 18 December 2014 a Written Ministerial Statement laid by the Secretary of State for Communities and Local Government set out changes to the planning process that would apply for major development from 6 April 2015. In considering planning applications, local planning authorities should consult the LLFA on the management of surface water, satisfy themselves that the proposed minimum standards of operation are appropriate and ensure, and through use of planning conditions or obligations, that there are clear arrangements in place for ongoing maintenance over the lifetime of the development.

⁴ Flood and Water Management Act (2010): http://www.legislation.gov.uk/ukpga/2010/29/pdfs/ukpga_20100029_en.pdf 2016s4010 NBBC SFRA Updated FINAL v1.0.doc



In March 2015 the LLFA was made a statutory consultee which came into effect on 15 April 2015. As a result, Warwickshire County Council, will be required to provide technical advice on surface water drainage strategies and designs put forward for new major developments.

Major developments are defined as

- residential development: 10 dwellings or more, or residential development with a site area of 0.5 hectares or more where the number of dwellings is not yet known; and
- Non-residential development: provision of a building or buildings where the total floor space to be created is 1,000 square metres or more or, where the floor area is not yet known, a site area of 1 hectare or more.

2.2.4 Warwickshire Preliminary Flood Risk Assessment (2011)

In the first instance, the regulations required Warwickshire County Council (as the LLFA) to prepare and publish a Preliminary Flood Risk Assessment (PFRA) on past and future flood risk from local sources of flooding. The Regulations also require the LLFA to identify significant Flood Risk Areas. The PFRA reports on significant past and future flooding from all sources except Main River and Reservoir (covered by Environment Agency) and sub-standard performance of the adopted sewer network (under the remit of Severn Trent Water).

Key outputs of the Warwickshire PFRA include⁵:

- Six past flooding events in Warwickshire were noted as having significant harmful consequences:
 - January 1992 (flooding known to have occurred in Nuneaton)
 - o Easter 1998
 - o August 1999
 - June 2005
 - o Summer 2007
 - o December 2008 (flooding known to have occurred in Bedworth)
- No Indicative Flood Risk Areas (IFRAs) were identified, although proximity to the West Midlands IFRA has been recognised.
- Flood risk 'clusters' affecting Nuneaton, Rugby and Leamington Spa were recognised, although these did meet the IFRA criteria of a population greater than 30,000 at risk of flooding.

2.2.5 Warwickshire County Council Local Flood Risk Management Strategy (2016)

Warwickshire County Council under the Flood and Water Management Act (2010) is responsible as Lead Local Flood Authority for managing local flood risk from surface water, groundwater and ordinary watercourses throughout the County. The Strategy is used as a means by which the LLFA co-ordinates Flood Risk Management on a day to day basis helping to develop a mechanism with which local flood risk can be managed and monitored.

The high-level objectives proposed in the Strategy are:

- 1. Develop a better understanding of local flood risk in Warwickshire to better manage flood risk to people, property, infrastructure and the natural environment.
- 2. Seek to reduce local flood risk in Warwickshire in an economically, socially and environmentally sustainable way.
- 3. Adopt a collaborative approach to local flood risk management.
- 4. Promote community preparedness and resilience to local flood risk
- 5. Enable planning decisions to take full account of local flood risk and seek to reduce local flood risk through development.

The strategy was published in April 2016.

As part of the LFRMS a draft Surface Water Management Strategy (SWMP) was completed outlining the methodology for prioritising flooding across the County. The outputs of the SWMP

⁵ Warwickshire Preliminary Flood Risk Assessment (Warwickshire County Council, May 2011) 2016s4010 NBBC SFRA Updated FINAL v1.0.doc



are design to help applications for external funding for investment, target additional flood spend approved by the County Council in February 2014 and help investigate flood incidents.

The strategy and SWMP are to be considered living documents, highlighting a snap shot in time of how local flood risk is managed and where the current local priorities may lie. As such it is proposed that the Strategy is annually refreshed as part of a monitoring and review process.

2.3 Localism Act

The Localism Act outlined plans to shift and re-distribute the balance of decision making from central government back to councils, communities and individuals. The Localism Act was given Royal Assent on 15 November 2011.

In relation to the planning of sustainable development, provision 110 of the Act places a duty to cooperate on Local Authorities. This duty requires Local Authorities to "engage constructively, actively and on an ongoing basis in any process by means of which development plan documents are prepared so far as relating to a strategic matter" ⁶.

The Localism Act also provides new rights to allow local communities to come together and shape new developments by preparing Neighbourhood Plans. This means that local people can decide not only where new homes and businesses should go and but also what they should look like. As neighbourhoods draw up their proposals, Local Planning Authorities will be required to provide technical advice and support.

2.4 National Planning Policy Framework

The National Planning Policy Framework (NPPF)⁷ was issued on 27 March 2012 to replace the previous documentation as part of reforms to, firstly, make the planning system less complex and more accessible, and, secondly, to protect the environment and promote sustainable growth. It replaces most of the Planning Policy Guidance Notes (PPGs) and Planning Policy Statements (PPSs) that were referred to in the previous version of the SFRA. The NPPF is a source of guidance for local planning authorities to help them prepare Local Plans and for applicants preparing planning submissions.

Paragraph 100 of the NPPF:

"Local Plans should be supported by a strategic flood risk assessment and develop policies to manage flood risk from all sources, taking account of advice from the Environment Agency and other relevant flood risk management bodies, such as Lead Local Flood Authorities and Internal Drainage Boards. Local Plans should apply a sequential, risk-based approach to the location of development to avoid, where possible, flood risk to people and property and manage any residual risk, taking account of the impacts of climate change".

Planning Practice Guidance on flood risk was published in March 2014 and sets out how the policy should be implemented. NPPF sets out Flood Zones, the appropriate land uses for each zone, flood risk assessment requirements and the policy aims for developers and authorities regarding each Flood Zone. Further details on Flood Zones and associated policy is provided in Table 4-1 and throughout this report.

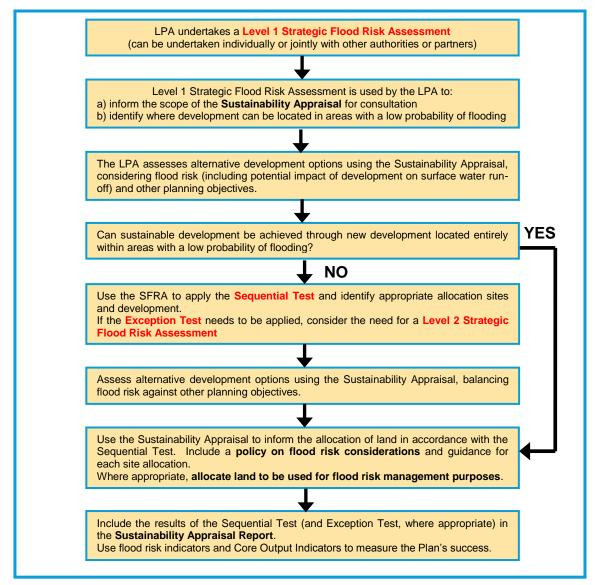
A description of how flood risk should be taken into account in the preparation of Local Plans is outlined in Diagram 1 contained within the Planning Practice Guidance (Figure 2-2).

⁶ Localism Act 2011: Section 110. http://www.legislation.gov.uk/ukpga/2011/20/section/110

⁷ National Planning Policy Framework (Department for Communities and Local Government, March 2012) 2016s4010 NBBC SFRA Updated FINAL v1.0.doc



Figure 2-2: Flood risk and the preparation of Local Plans†



† Based on Diagram 1 of NPPF Planning Practice Guidance: Flood Risk and Coastal Change (paragraph 004, Reference ID: 7-005-20140306) March 2014

2.5 Water Cycle Strategy

A Water Cycle Strategy (WCS) for the Nuneaton and Bedworth Borough was completed in 2010⁸. As part of the Water Cycle Strategy, assessment was made of Severn Trent Water's infrastructure to identify any need for extra capacity and where surface water connections to existing infrastructure are appropriate. If new development was implemented so that there were separate pipe systems to convey surface and foul flows respectively this would have implications for flood risk management strategies and could be used as a means of reducing sewer flooding.

New homes require the provision of clean water, safe disposal of wastewater and protection from flooding. A large number of homes may cause existing infrastructure to be overwhelmed and can adversely affect the environment. Climate change brings with it new challenges such as increased rainfall that can put greater pressure on the existing infrastructure; planning for water has to take this into account.

⁸ Warwickshire sub-regional Water Cycle Study: Nuneaton and Bedworth Borough Council Final Report (Halcrow Group Ltd. March 2010)



The WCS aims to assist local authorities to select and develop sustainable development allocations where there is minimal impact on the environment, water quality, water resources, infrastructure, and flood risk. This can be achieved by identifying areas where there may be conflict between any proposed new development and the requirements and capacity of the environment and using this information to select potential solutions.

Nuneaton and Bedworth Borough Council are continuing to consult with Severn Trent Water to identify appropriate infrastructure requirements.

2.6 Surface Water Management Plans

Surface Water Management Plans (SWMPs) outline the preferred surface water management strategy in a given location and are undertaken, when required, by LLFAs in consultation with key local partners who are responsible for surface water management and drainage in their area. SWMPs establish a long-term action plan to manage surface water in an area and should influence future capital investment, drainage maintenance, public engagement and understanding, land-use planning, emergency planning and future developments. There is currently no published SWMP solely for the Nuneaton and Bedworth Borough. However, as part of Warwickshire County Council's LFRMS a draft SWMP was prepared for the whole County. This document aims to provide a robust understanding of surface water flood risk across the county as well as developing holistic and multifunctional recommendations for surface water management. As part of the study a matrix was developed based on historic and predicted surface water flood risk to identify flooding hotspots. Based on this information Nuneaton was identified as historic and predicted hotspot.

Additionally, as part of the Level 2 SFRA, an assessment has been prepared to identify possible Critical Drainage Areas (CDAs). The CDAs can provide a good indication of areas that, if developed, may significantly increase flood risk downstream or to the wider community by the generation of increased surface runoff. The identification of possible CDAs will aid the development of further SWMPs by highlighting areas with surface water sewer flooding issues.

2.7 Catchment Flood Management Plans

Catchment Flood Management Plans (CFMPs) are a high-level strategic plan providing an overview of flood risk across each river catchment. The Environment Agency use CFMPs to work with other key-decision makers to identify and agree long-term policies for sustainable flood risk management.

There are six pre-defined national policies provided in the CFMP guidance and these are applied to specific locations through the identification of 'Policy Units'. These policies are intended to cover the full range of long-term flood risk management options that can be applied to different locations in the catchment.

The six national policies are:

- 1. no active intervention (including flood warning and maintenance). Continue to monitor and advise.
- 2. reducing existing flood risk management actions (accepting that flood risk will increase over time).
- 3. continue with existing or alternative actions to manage flood risk at the current level (accepting that flood risk will increase over time from this baseline).
- 4. take further action to sustain the current level of flood risk (responding to the potential increases in risk from urban development, land use change and climate change).
- 5. take action to reduce flood risk (now and/or in the future)
- 6. take action with others to store water or manage run-off in locations that provide overall flood risk reduction or environmental benefits, locally or elsewhere in the catchment.

2.8 Association of British Insurers: Guidance on Insurance and Planning in Flood Risk Areas for Local Planning Authorities in England

The Association of British Insurers (ABI) and the National Flood Forum have published guidance for local authorities on planning in flood risk areas. The guidance aims to help local authorities in



England when producing local plans and dealing with planning applications in flood risk areas. The guidance complements the National Planning Policy Framework. The key recommendations from the guidance are9:

- Ensure strong relationships with technical experts on flood risk
- Consider flooding from all sources, taking account of climate change
- Take potential impacts on drainage infrastructure seriously
- Ensure that flood risk is mitigated to acceptable levels for proposed developments
- Make sure Local Plans take account of all relevant costs and are regularly reviewed

2.9 **Implications for Nuneaton and Bedworth**

The new and emerging responsibilities under the Flood and Water Management Act and the Flood Risk Regulations are summarised in Table 2-1.

Table 2-1: Roles and Responsibilities in Warwickshire

Risk Management Authority (RMA)	Strategic Level	Operational Level	
Environment Agency	National Statutory Strategy Reporting and supervision (overview role)	Main rivers, reservoirs Preliminary Flood Risk Assessment (per River Basin District)¹ Identify Significant Flood Risk Area¹ Flood Risk and Hazard Maps² Flood Risk Management Plan³ Enforcement authority for Reservoirs Act 1975	
Lead Local Flood Authority (Warwickshire County Council)	Input to national strategy. Formulate and implement local flood risk management strategy.	Surface water, groundwater, other sources of flooding Prepare and publish a PFRA Identify Flood Risk Areas ⁴ Prepare Flood Hazard and Flood Risk Maps ⁴ Prepare Flood Risk Management Plans ⁴	
Borough Councils (Nuneaton and Bedworth Borough Council)	Input to National and Local Authority Plans and Strategy (e.g. Local Development Framework Documents) • Nuneaton and Bedworth Borough Plan	Ordinary watercourse	

^{1 -} Environment Agency did not prepare a PFRA; instead they submitted an exception permitted under the Regulations

Figure 2-3 shows the key strategic planning links for flood risk and associated documents. It shows how the Flood Risk Regulations and Flood and Water Management Act, in conjunction with the Localism Act's "duty to cooperate", introduce a wider requirement for the exchange of information and the preparation of strategies and management plans.

SFRAs contain information that should be referred to in responding to the Flood Risk Regulations and the formulation of local flood risk management strategies and plans. SFRAs are also linked to the preparation of Catchment Flood Management Plans (CFMPs), Shoreline

^{2 -} Environment Agency will be preparing flood risk and hazard maps by 2013

^{3 -} Environment Agency consulting on scope of Flood Risk Management Plans from August to October 2012

^{4 -} Since the level of risk in NBBC is below the threshold for an area of significant flood risk (flood risk area) then there is no requirement to prepare flood hazard and flood risk maps and a flood risk management plan

⁹ Guidance on Insurance and Planning in Flood Risk Areas for Local Planning Authorities in England (Association of British Insurers and National Flood Forum, April 2012)



Management Plans (SMPs) and Surface Water management plans (SWMPs) and water cycle strategies.

EU "Floods" Directive ΕU National Flood and Water Management Flood Risk **Planning Acts** Act **NPPF** Regulations Statutory National Strategy for Flood Risk and Coastal Erosion Risk Management District / Catchment Preliminary Flood Catchment Flood Risk Assessment Management Plan (PFRA) & significant * can be flood risk areas† harmonised Shoreline with FWMA Management Plan requirements Flood Risk and Flood Hazard Mapping Statutory Local Flood Risk Management Strategy (Local) Flood Risk Management Plan* Surface Water Management Plan* Local * * also influenced by Strategic Flood requirements Local Development Framework (Plan) Risk of the River Including: Assessment Basin Management Levels 1 and 2 Urban Extensions SPD; Plan Infrastructure Delivery Plan; Green Infrastructure Plan; Emergency planning; and Water Cycle Sustainability, climate change & environment Strategy*3 Site **Planning** Flood Risk **Applications** Assessments **Planning** Decisions

Figure 2-3: Strategic Planning Links and Key Documents for Flood Risk

Legend: Responsibilities are indicated using colour coding as follows

European	National	Local Planning	EA/LLFA/Maritime	Developer
Union	Government	Authority	Local Authorities	
Union	Government	Authority	Local Authorities	

† See Table 2-1 for roles and responsibilities for preparation of information



3 Understanding flood risk in Nuneaton and Bedworth

3.1 Historic flooding

The Level 1 Nuneaton and Bedworth SFRA published in 2008 included an assessment of historic flooding in the county. To summarise, it describes how there have been a number of large scale flood events, most notably October 1998, autumn 2000, February 2002, New Year 2003, February 2004 and in the summer of 2007. Major flooding occurred in 1968, after which a flood relief channel was constructed to protect the town. Since the publication of the Level 1 SFRA, there has also been flooding in Bedworth in December 2008. More recently flooding has been noted on Queens Road in July 2014 and in Weddington (February 2016) resulting from the River Anker bursting its banks.

As described in section 2.2, Warwickshire County Council was required to assess past flooding as part of the Warwickshire PFRA. As part of this assessment information was gathered from a number of sources including:

- Parish Councils
- Key interviews
- Strategic Flood Risk Assessments
- Partner organisations (including, the Environment Agency, British Waterways and Severn Trent Water.

3.2 Topography, geology, soils and hydrology

The Nuneaton and Bedworth Borough encompasses an area of 78.9 km². For the purposes of this SFRA, the borough can be separated into two catchments, the River Anker and the River Sowe.

3.2.1 River Anker catchment

Topography and geology

The topography of the borough is comprised of higher elevations and steeper slopes in the west. In the north and east there are gradual changes in elevation, whilst the elevation in the centre of Nuneaton is lower and less steep¹⁰.

The geology of a catchment can be an important influencing factor on the way that a catchment responds to rainfall due to variations in permeability of the strata. According to the Level 1 SFRA, the River Anker catchment is represented by major geological periods from the Pre-Cambrian to the younger Triassic period. The catchment is dominated by clay based soils that have lower permeability.

Soils

The Level 1 SFRA identifies that the catchment is mainly composed of loamy and clay soil types. This type of soil can have slow permeability and is seasonal wet, with a tendency to become waterlogged in the winter months. Although the main geology is moderately permeable, the drainage is impeded by the underlining loamy clay soils, resulting in a lowering of permeability. This coupled with high rainfall events could lead to increases in surface runoff. In particular, the north and east of the Borough are effect by the clay soils.

Hydrology

The River Trent CFMP¹² indicates that the River Anker catchment is approximately 415km² in its entirety and is one of eight major tributaries of the River Trent. The river rises near Nuneaton and flows in a north western direction to Tamworth running in parallel with the Coventry Canal.

¹⁰ Nuneaton and Bedworth Borough Council Strategic Flood Risk Assessment Level 1 (Halcrow Group Ltd, January 2008)

¹¹ http://www.itv.com/news/central/story/2016-02-07/heavy-rain-causes-waterways-to-swell-and-burst-their-banks/

¹² River Trent Catchment Flood Management Plan (Environment Agency, December 2010) 2016s4010 NBBC SFRA Updated FINAL v1.0.doc



The river drains the Charnwood area that encompasses Hinckley and Coalville as well as Nuneaton along it route.

There are a number of smaller watercourses that join the River Anker in the Borough including:

- Harrow Brook (main river)
- Wem Brook (non main river in upper reaches)
- Change Brook (main river)
- Bar Pool Brook (non main river)
- Griff Brook (non main river)

The extent of the River Anker and associated watercourses is shown in Figure 3-1.

After severe flooding in Nuneaton in 1968 a flood relief channel was built to protect the town centre. The Level 1 SFRA suggests the purpose of this channel is to divert excessive runoff volumes from Nuneaton and is designed to handle up to 1 in 100-year event, protecting up to a 1,000 properties. The flood relief channel can be found to the north east of Attleborough and runs for approximately 1.9km before re-joining the River Anker.

The Coventry Canal and the Ashby-de-la-Zouch Canal also run through the catchment. The Coventry Canal runs directly through the centre of the Borough, passing through Nuneaton Centre. The Ashby-de-la-Zouch Canal starts at the junction with the Coventry Canal south of Nuneaton and travels north east through the town of Hinckley. According to the Level 1 SFRA and Warwickshire PFRA, there have been no recorded canal breaches in the Nuneaton and Bedworth Boroughs.

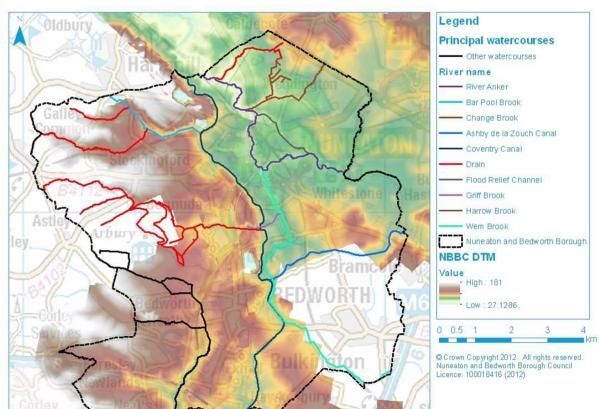


Figure 3-1: Extent of River Anker & Associated Watercourses

3.2.2 River Sowe catchment

Topography

The topography of the River Sowe catchment shows slight and graduate changes in elevation with the highest elevation found in the west of the catchment. Analysis of LIDAR information shows for this particular catchment that Bedworth is a region of less dramatic and lower elevations.



The River Sowe catchment comprises of similar geological conditions to the River Anker. The geology has been influence by four major geology periods; Pre-Cambrian, Cambrian, Carboniferous and Triassic periods and is dominated by loamy clay based soils that are seasonally wet and have low permeability.

Soils

The Level 1 SFRA for the Borough describes the majority of the River Sowe catchment as being composed of loamy and clay soil types. Although the main geology is moderately permeable, the drainage is impeded by the underlining loamy clay soils, resulting in a lowering of permeability. This would impede drainage and result in greater runoff being generated from rainfall.

Hydrology

The River Sowe is one of the tributaries of the River Avon. During its course it passes through the town of Bedworth before proceeding south, running through the eastern suburbs of Coventry before joining the River Avon south of Nuneaton and Bedworth Borough.

A number of small watercourses flow into the River Sowe with the most significant being the Bedworth Slough Brook. This brook is located downstream of the Bedworth Sloughs and flows in a southerly direction before eventually becoming the River Sowe. Another brook, Breach Brook, enters from the south west and flows in an easterly direction before joining the River Sowe near Bedworth Heath. An overview of the River Sowe and associated watercourses is shown in Figure 3-2.

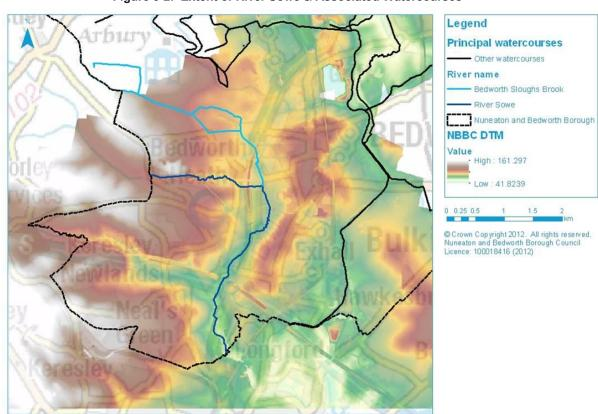


Figure 3-2: Extent of River Sowe & Associated Watercourses

3.3 Catchment Flood Management Plans

Catchment Flood Management Plans (CFMPs) are a high-level strategic plan providing an overview of flood risk across each river catchment. The Environment Agency will use CFMPs to work with other key-decision makers to identify and agree long-term policies for sustainable flood risk management.

There are six pre-defined national policies provided in the CFMP guidance and these are applied to specific locations through the identification of 'Policy Units'. These policies are intended to



cover the full range of long term flood risk management options in the catchment that can be applied to different locations.

The six national policies are:

- No active intervention (including flood warning and maintenance). Continue to monitor and advise
- 2. Reducing existing flood risk management actions
- 3. Continue with existing or alternative actions to manage flood risk at the current level
- 4. Take further action to sustain the current level of flood risk
- 5. Take action to reduce flood risk (now and/or in the future)
- 6. Take action to increase the frequency of flooding to deliver benefits locally or elsewhere (through use of flood storage areas, wetlands etc.)

3.3.1 Trent CFMP

The policy unit of importance to Nuneaton and Bedworth is Policy Unit 9. Within this policy unit the CFMP states that Policy 4 applies, which is, take further action to sustain current scale of flood risk into the future (responding to the potential in flood risk from urban development, land use change and climate change. This policy unit covers a wider area than Nuneaton and Bedworth, and in comparison Nuneaton and Bedworth is considered an area at low risk of flooding.

3.3.2 Severn CFMP

The policy unit of importance to Nuneaton and Bedworth is Policy Unit 13. Within this policy unit the CFMP states that Policy 5 applies, which is take further actions to reduce risk (now and/or in the future). Only a small section to the south of the Nuneaton and Bedworth Borough at Bedworth (the River Sowe) falls within the Severn CFMP.

3.4 Defences

3.4.1 Summary

A high level review of formal flood defences was carried out for the Level 1 SFRA. This review described how the standard of protection provided by the Nuneaton and Bedworth flood relief channel varies through the town centre. The majority of the town centre is thought to be protected to a 1 in 100-year flood event, whilst the museum and Sainsbury buildings on the periphery of the town centre are considered to have a lower standard, 1 in 25 years in places.

As part of this Level 2 SFRA, an assessment of the formal flood defences and their condition has been undertaken. Details of the flood defences, their standard of protection and condition were provided by the Environment Agency for the purpose of preparing this assessment.

A summary of the grading system used by the Environment Agency is provided in Table 3-1. This information is supplemented with a summary of the formal flood defences in Nuneaton and Bedworth as shown in Table 3-2. The location of these structures is shown in Figure 3-3 and Figure 3-4.

Rating **Grade Description** 1 Very Good Cosmetic defects that will have no effect on performance: Good Minor defects that will not reduce the overall performance of the assets. Defects that could reduce performance of assets. 3 Fair Defects that would significantly reduce the performance of the asset. 4 Poor Further investigation required. Very Poor Severe defects resulting in complete performance failure. Source: Condition Assessment Manual - Environment Agency 2006

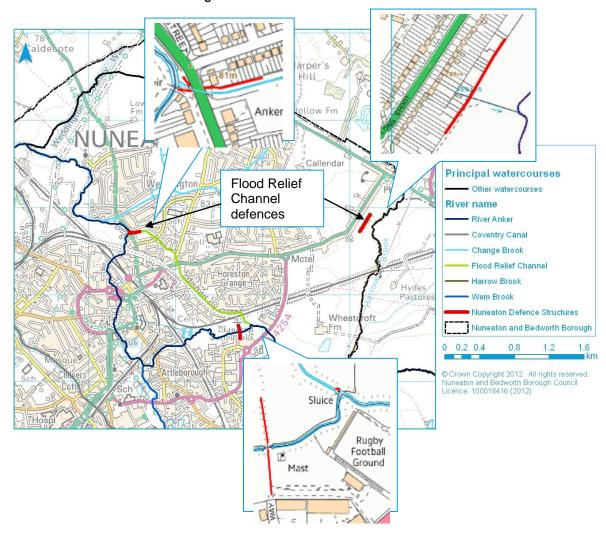
Table 3-1: Defence asset condition rating



Table 3-2: Summary of flood defences in Nuneaton and Bedworth

Defence	Description	Location	Year Built	Standard of Protection	Overall Condition	Worst Condition
Nuneaton						
Flood relief channel	Inlet weir structure	SP3786 9166	1978 - 1979	1 in 100 years	Grade 2	Grade 2
	Cut off embankments				Grade 2	Grade 3
	Channel and flood walls				Grade 2	Grade 4
	Outfall Piling				Grade 2	Grade 3
Long Shoot defences	Flood bank tying onto concrete flood wall	SP3910 9281	2006	1 in 100 years	Grade 2	Grade 2
	Concrete flood wall				Grade 2	Grade 2
Bedworth						
Channel and flood wall	Roughly 86m of channel and flood walls	SP3486 8684	2011	1 in 100 years	Grade 1	Grade 1

Figure 3-3: Nuneaton flood defences





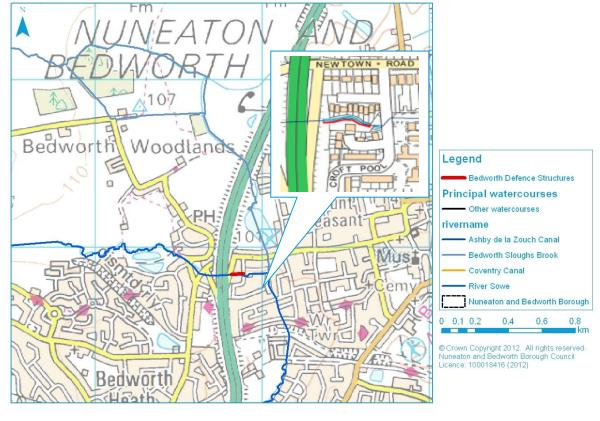


Figure 3-4: Bedworth flood defences

The Environment Agency has confirmed the flood relief channel has scheduled inspections every six months, and grass cutting is undertaken every three months. In addition, debris clearance is carried out as and when it is required.

Large debris in the relief channel may reduce the effectiveness or block the channel and increase the risk of flooding. To report a blockage incident please call the Environment Agency's **incident hotline** on **0800 80 70 60** (24-hour service). You should not use e-mail to report an incident, as this could delay the response.

The River Trent CFMP assigned a Policy 4 to the Nuneaton and Bedworth area. This policy requires the current level of flood risk to be sustained in the future. An assessment has been undertaken, as part of this Level 2 SFRA, to determine the areas benefitting from the defences within Nuneaton and Bedworth and whether the level of protection provided by the defences can be sustained in the future. Where this assessment suggests the current standard of protection afforded by the defences is not sufficient to sustain the same level of protection in the future, recommendations have been made on the measures that could be taken to meet the policy requirement.

3.5 Flood Warning Areas

Nuneaton is currently covered by the following Flood Alert and Flood Warning Areas (FWAs):

Flood Alert

River Anker

• 033WAF307 - River Anker and River Sence

River Sowe

A33WAF202 – River Sowe, River Sherbourne and Canley Brook



Flood Warnings

River Anker

- 033FWF3ANKR001 River Anker at Attleborough, Nuneaton including Hemdale Business Park, Ribbonbrook and Seymour Road area
- 033FWF3ANKR002 River Anker at Nuneaton Town Centre
- 033FWF3ANKR003 River Anker at Weddington including Cleaver Gardens, Church Lane and Ankerfields business area

River Sowe

• 033FWF3SOWE001 – River Sowe at Bedworth including Heather Drive, Brooklea, Croft Pool and Delamere Road areas

The location of the Flood Alert and Flood Warning Areas are shown in Figure 3-5.



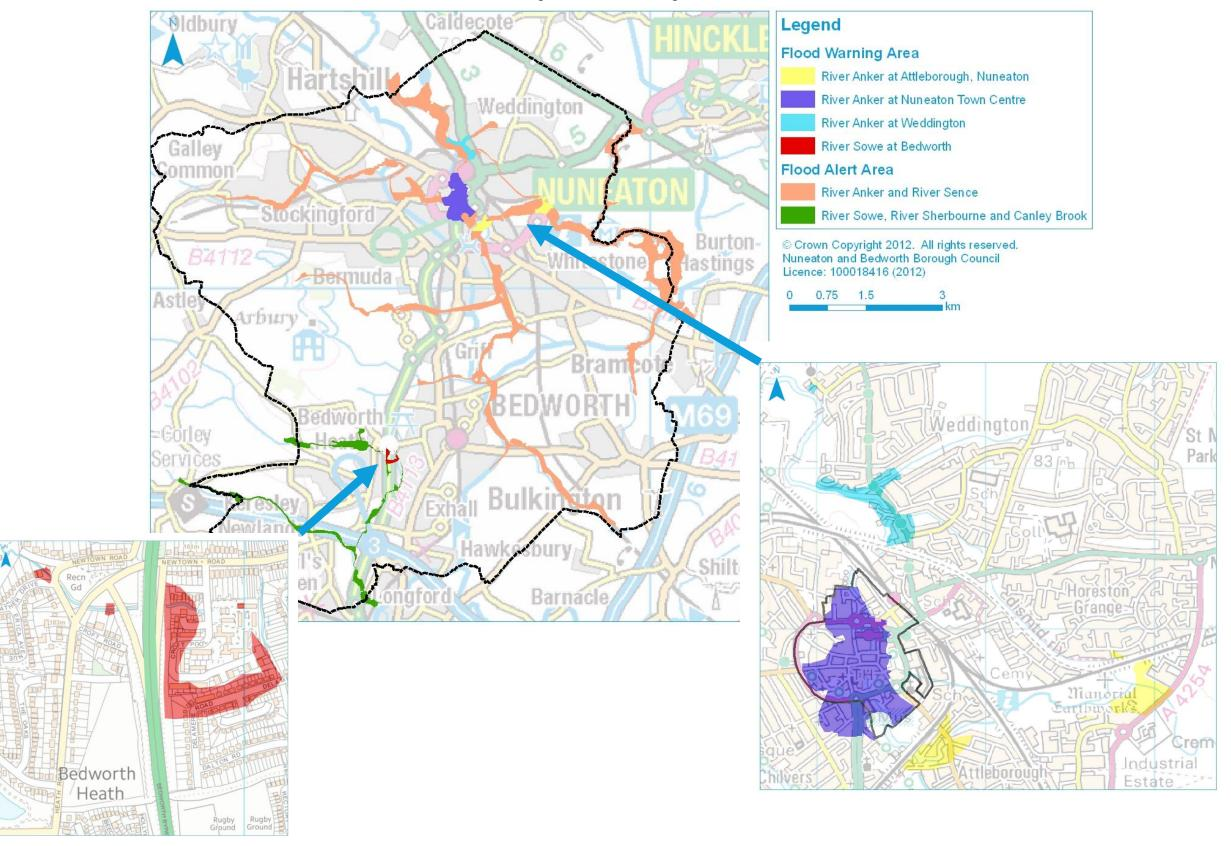
Flood Alerts are used to warn people of the possibility of flooding and encourage them to be alert, stay vigilant and make early preparations. It is issued earlier than a flood warning, to give customers advice notice of the possibility of flooding, but before we are fully confident that flooding in Flood Warning Areas is expected.



Flood Warnings warn people of expected flooding and encourage them to take action to protect themselves and their property.



Figure 3-5: Flood Warning Areas



2016s4010 NBBC SFRA Updated FINAL v1.0.doc



4 How flood risk is assessed

4.1 Definitions

4.1.1 Flood

Section1 (subsection 1) of the FWMA defines a flood as:

'any case where land not normally covered by water becomes covered by water'.

Section1 (subsection 2) states 'it does not matter for the purposes of subsection (1) whether a flood is caused by –

- (a) Heavy rainfall
- (b) A river overflowing or its banks being breached
- (c) A dam overflowing or being breached
- (d) Today waters
- (e) Groundwater, or
- (f) Anything else (including any combination of factors).

Note: Source does not include the following – flood from any part of a sewerage system, unless caused by an increase in the volume of rainwater, entering or affecting the system, or a flood caused by a burst water main.

4.1.2 Flood Risk

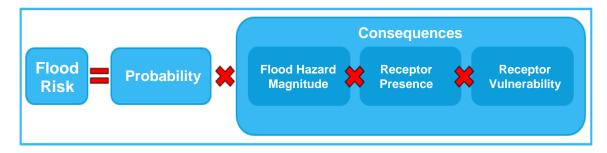
Section 3 (subsection 1) of the FWMA defined flood risk as:

'a risk in respect of an occurrence assessed and expressed (as for insurance and scientific purposes) as a combination of the probability of the occurrence with its potential consequences.'

Thus it is possible to define flood risk as:

Flood Risk = (Probability of a flood) x (Scale of the Consequences)

On that basis it is useful to express the definition as follows:



Using this definition, it can be seen that

- Increasing the probability or chance of a flood being experienced increases the flood risk. In situations where the probability of a flood being experienced increases gradually over time, for example due to the effects of climate change, then the severity of the flood risk will increase (flooding becomes more frequent or has increased effect).
- The scale of the consequences can increase the flood risk.
 - Flood Hazard Magnitude: If the direct hazard posed by the depth of flooding, velocity of flow, the speed of onset, rate of risk in flood water or duration of inundation is increased, then the consequences of flooding, and therefore risk, is increased.



- Receptor presence: The consequences of a flood will be increased if there are more receptors affected, for example with an increase in extent or frequency of flooding. Additionally, if there is new development that increases the probability of flooding (for example, increase in volume of runoff due to increased impermeable surfaces) or increased density of infrastructure then consequences will also be increased.
- Receptor vulnerability: If the vulnerability of the people, property or infrastructure is increased then the consequences are increased. For example, old or young people are more vulnerable if there is a flood.

4.2 Using SFRA risk information

This Level 2 SFRA contains information that can be used at strategic, operational and tactical levels as shown in Figure 4-1.

Assess risk

Avoid or reduce risk

Control or mitigate risk

Tactical response to flood event

Post event recovery support

Before a flood

During a flood

After a flood

Figure 4-1: Uses of SFRA information

The SFRA will be an important source of information in the preparation of the Local Flood Risk Management Strategy prepared by the Lead Local Flood Authority (Warwickshire County Council).

The assessment of flood risk in the SFRA is primarily based on the following three types of information

4.2.1 Flood Zones

The SFRA includes maps that show the flood zones. These zones describe the land that would flood if there were no defences present. The NPPF Guidance identifies the following Flood Zones and these are used in the Nuneaton and Bedworth Level 2 SFRA, see Figure 4-2 and Table 4-1.

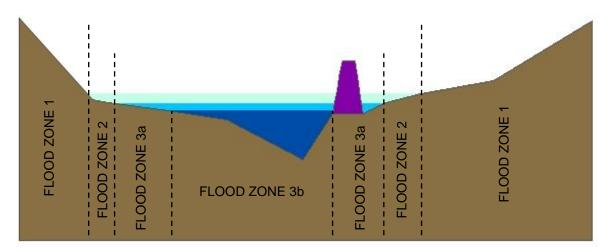


Figure 4-2: Flood Zone definition



Table 4-1: Flood Zone descriptions

	Probability	Description
Zone 1	Low	This zone comprises land assessed as having a less than 1 in 1000 annual probability of river or sea flooding in any year (<0.1%).
Zone 2	Medium	This zone comprises land assessed as having between a 1 in 100 and 1 in 1000 annual probability of river flooding (0.1% - 1%) or between 1 in 200 and 1 in 1000 annual probability of sea flooding (0.1% $-$ 0.5%) in any year.
Zone 3a	High	This zone comprises land assessed as having a greater than 1 in 100 annual probability of river flooding (>1.0%) or a greater than 1 in 200 annual probability of flooding from the sea (>0.5%) in any year.
Zone 3b	Function Floodplain	This zone comprises land where water has to flow or be stored in times of flood. SFRAs should identify this Flood Zone (land which would flood with an annual probability of 1 in 20 (5%) or greater in any year or is designed to flood in an extreme (0.1%) flood, or at another probability to be agreed between the LPA and the Environment Agency, including water conveyance routes.

The preference when allocating land is, whenever possible, to place all new development on land in Zone 1. Since the Zones identify land that is not reliant on flood defences then placing development on Zone 1 land means that in future there is no commitment to spending money on Flood banks or flood alleviation measures and not committing future generations to costly long term expenditure that would become increasingly unsustainable as the effects of climate change increase. However, the runoff from development on Zone 1 land can potentially cause an increase in the probability of flooding to existing downstream development. Information in the SFRA should be used to address this issue.

4.2.2 Actual Flood Risk

If it has not been possible for all future development to be situated in Zone 1 then a more detailed assessment is needed to understand the implications of locating proposed development in Zones 2 or 3. This is accomplished by considering information on the "actual risk" of flooding. The assessment of actual risk takes account of the presence of flood defences and provides a picture of the safety of existing and proposed development. It should be understood that the standard of protection afforded by flood defences is not constant and it is presumed that the required minimum standards for new development are:

- Residential development should be protected against and flooding with an annual probability of river flooding of 1% in any year; and
- Residential development should be protected against flooding with an annual probability of tidal (sea) flooding of 0.5% in any year.

The assessment of the actual risk should take the following issues into account:

- The level of protection afforded by existing defences might be less than the appropriate standards and hence may need to be improved if further growth is contemplated;
- The flood risk management policy for the defences will provide information on the level
 of future commitment to maintain existing standards of protection. If there is a conflict
 between the proposed level of commitment and the future needs to support growth, then
 it will be a priority for the Flood Risk Management Strategy to be reviewed;



- The standard of safety must be maintained for the intended lifetime of the development (assumed to be 100 years for residential development). Over time the effects of climate change will erode the present day standard of protection afforded by defences and so commitment is needed to invest in the maintenance and upgrade of defences if the present day levels of protection are to be maintained; and
- The assessment of actual risk can include consideration of the magnitude of the hazard posed by flooding. By understanding the depth, velocity, speed of onset and rate of rise of floodwater it is possible to assess the level of hazard posed by flood events from the respective sources. This assessment will be needed in circumstances where consideration is given to the mitigation of the consequences of flooding or where it is proposed to place lower vulnerability development in areas that are at risk from inundation.

Those using the Warwickshire Level 2 SFRA should refer to the Environment Agency's National Flood and Coastal Defence Dataset (NFCDD) for details on the standard of protection of defences.

4.2.3 Residual Risk

The residual risk refers to the risks that remain in circumstances where measures have been taken to alleviate flooding. It is important that these risks are quantified to confirm that the consequences can be safely managed. The residual risk can be:

- The effects of a flood with a magnitude greater than that for which the defences or management measures have been designed to alleviate. This can result in over topping of flood banks, failure of flood gates to cope with the level of flow or failure of pumping systems to cope with the incoming discharges; or
- Failure of the defences or flood risk management measures to perform their intended duty. This could be breach failure of flood embankments, failure of flood gates to operate in the intended manner or failure of pumping stations.

The assessment of residual risk demands that attention be given to the vulnerability of the receptors and the response to managing the resultant flood emergency. In this instance attention should be paid to the characteristics of flood emergencies and the roles and responsibilities during such events.

4.3 Possible responses to flooding

4.3.1 Assess

The first response to flooding must be to understand the nature and frequency of the risk. The assessment of risk is not just performed as a "one off" during the process, but rather the assessment of risk should be performed during all subsequent stages of responding to flooding.

4.3.2 Avoid

The sequential approach requires that the first requirement is to avoid the hazard. If it is possible to place all new growth in areas at a low probability of flooding, then the flood risk management considerations will relate solely to ensuring that proposed development does not increase the probability of flooding to others. This can be achieved by implementing SUDS systems and other measures to control and manage run-off. In some circumstances it might be possible to include measures within proposed growth areas that reduce the probability of flooding to others and assist existing communities to adapt to the effects of climate change. In such circumstances the growth proposals should include features that can deliver the necessary levels of mitigation so that the standards of protection and probability of flooding are not reduced by the effects of climate change. In Nuneaton and Bedworth, consideration should be given not only to the peak flows generated by new development but also to the volumes generated during longer duration storm events

4.3.3 Substitute, Control and Mitigate

These responses all involve management of the flood risk and thus require an understanding of the consequences (the magnitude of the flood hazard and the vulnerability of the receptor).



There are opportunities to reduce the flood risk by lowering the vulnerability of the proposed development. For instance, changing existing residential land to commercial uses will reduce the risk provided that the residential land can then be located on land in a lower risk flood zone.

Flood risk management responses in circumstances where there is a need to consider growth or regeneration in areas that are affected by a medium or high probability will include:

- Strategic measures to maintain or improve the standard of flood protection so that the
 growth can be implemented safely for the lifetime of the development (must include
 provisions to invest in infrastructure that can adapt to the increased chance and severity
 of flooding presented by climate change);
- Design and implement measures so that the proposed development includes features
 that enables the infrastructure to adapt to the increased probability and severity of
 flooding whilst ensuring that new communities are safe and that the risk to others is not
 increased (preferably reduced);
- Flood resilient measures that reduce the consequences of flooding to infrastructure so
 that the magnitude of the consequences is reduced. Such measures would need to be
 considered alongside improved flood warning, evacuation and welfare procedures so
 that occupants affected by flooding could be safe for the duration of a flood event and
 rapidly return to properties after an event had been experienced.



This page is intentionally left blank



5 Mapping and risk based approach

5.1 Summary of mapping for all sources of flood risk

5.1.1 Fluvial

The data used to prepare mapping is based on the results from hydraulic models either provided by the Environment Agency or prepared for the purposes of this Level 2 SFRA.

- Detailed 1D-2D modelling of the River Anker
- 1D modelling of the River Sowe
- Modelled outlines using Jflow+ have been developed to determine Flood Zone 3a, Flood Zone 3b and Flood Zone 2 for the following watercourses, as well as the effects of climate change.
 - Change Brook
 - o Un-named drains flowing into Seeswood Pool
 - o Un-named drains at Arbury Park and Dennis Farm
 - Un-named drains at Arbury Mill Farm and Griff Lodge
 - Un-named drain to the north of Nuneaton, flowing from the A5 south west to join the Anker downstream of Weddington.
 - Un-named drain flowing southwards joining the Change Brook at Glenfield Avenue, Weddington
 - Un-named drain joining Bedworth Sloughs Brook downstream of Bedworth Sloughs

5.1.2 Canal Breach

The Coventry canal and Ashby-de-la-Zouch canal run through the Nuneaton and Bedworth borough. Where the canals run through or adjacent to a proposed development site, breach modelling has been undertaken using Jflow+ to produce breach flood extent, depth, velocity and hazard maps.

5.1.3 Surface Water

Mapping of surface water flood risk has been taken from the locally agreed surface water information prepared by Warwickshire Council and described in the PFRA. The information is based on a national scale map (updated Flood Map for Surface Water) identifying those areas where surface water flooding poses a risk. The mapping is based on the following rainfall events:

- 1 in 30-year
- 1 in 100-year
- 1 in 1,000-year

5.1.4 Hazard Maps

Hazard mapping has also been produced for the potential development areas. The hazard rating is calculated directly within the Jflow modelling package and utilises the classifications of hazard presented in DEFRA R&D Technical Note FD2320: Flood Risk Assessment.

It should be noted that the hazard mapping prepared for the SFRA using JFlow+ will need to be refined when more detailed consideration is given to preparing development proposals at the respective sites where development is proposed. This should be done at the detailed Flood Risk Assessment (FRA) stage. At that time, it is likely that more detailed 1D - 2D modelling will have to be prepared to enable results with an appropriate level of detail and resolution.

5.1.5 Suite of Maps

All of the mapping can be found in the appendices and is presented in the following structure



- Flood Zones, including flooding from ordinary watercourses, modelled as part of the Level 2 SFRA
- Climate change outlines
- Hazard Mapping contained within the individual site summary tables
- Canal Breach Mapping
- Surface Water Flood Risk Mapping

5.2 Other relevant flood risk information

The mapping prepared for this Level 2 SFRA provides information on

- The extent of flooding
- The depth of flooding (where available)
- Flood water velocity (where available)
- Hazard from flood water (where available)

Other relevant information on flood risk should be referred to by users of this SFRA, where available and appropriate. This information includes

- Nuneaton and Bedworth Strategic Flood Risk Assessment: Level 1 (2008) Nuneaton and Bedworth Borough Council
- Warwickshire Preliminary Flood Risk Assessment (2011) Warwickshire County Council
- River Trent Catchment Flood Management Plan (2010) Environment Agency
- River Basin Management Plan: Severn River Basin District (2009) Environment Agency
- Hazard and Risk Mapping prepared for the Flood Risk Regulations (available in 2013) Environment Agency
- Flood Risk Management Plan in accordance with the Flood Risk Regulations (– Environment Agency and Lead Local Flood Authority
- Surface Water Management Plans Warwickshire County Council's SWMP as part of the LFRMS and any future studies focussing on the Nuneaton and Bedworth administrative area.
- Environment Agency's National Flood and Coastal Defences Dataset (NFCDD) users should note that recently completed schemes may not yet be included in this dataset.

5.3 Sequential approach

This approach is designed to ensure areas with little or no risk of flooding (from any source) are developed in preference to areas at higher risk, with the aim of keeping development outside of medium and high flood risk areas (Flood Zones 2 and 3) and other sources of flooding, where possible.

It is often the case that it is not possible for all new development to be allocated on land that is not at risk from flooding. In these circumstances the Flood Zone maps (that show the extent of inundation assuming that there are no defences) are too simplistic. A greater understanding of the scale and nature of the flood risks is required.

When deciding on the ability to manage flood risk for new development located in Zones 2 and 3, consideration must be given to a wide range of issues. The issues to be addressed include how any evacuation of the occupants would be handled, how the new development fits in with the existing flood management provision and, in circumstances where flooding is experienced, how quickly the wider area would recover and return to normal. At some locations it could be found that Flood Risk Management (FRM) measures are more easily integrated alongside proposed new development to address the flood risk issues, usually as a consequence of the prevailing natural or artificial topography. In these circumstances the FRM proposals could be deployed without causing a significant alteration to the design and its place setting. However, even in these circumstances it should be recognised that FRM measures at one location can have the



potential to cause an alteration to the flood risk to adjacent property or in flood cells on the opposite bank.

5.4 Applying the Sequential Test and Exception Test to individual planning applications

The NPPF Planning Practice Guidance¹³ sets out how developers and planners need to consider flood risk to, and from, the development site, following the broad approach of assessing, avoiding, managing and mitigating flood risk. A checklist for site-specific Flood Risk Assessments is provided in Paragraph 68 of the Guidance.

A site-specific Flood Risk Assessment should be carried out to assess flood risk to, and from, a development. The assessment should demonstrate how flood risk will be managed over a development's lifetime, taking climate change and the user vulnerability into account.

The NPPF Planning Practice Guidance sets out the following objectives for a site-specific Flood Risk Assessment (FRA) and states it should establish

- whether a proposed development is likely to be affected by current or future flooding from any source;
- whether it will increase flood risk elsewhere:
- whether the measures proposed to deal with these effects and risks are appropriate;
- the evidence for the local planning authority to apply (if required) the Sequential Test; and
- whether the development will be safe and pass the Exception Test (where applicable).

5.4.1 Sequential Test

The Sequential Test must be performed when considering the placement of future development and for planning application proposals. The sequential approach to locating development should be followed for all sources of flooding. The Flooding and Coastal Change Planning Practice Guidance to the NPPF gives detailed instructions on how to perform the test.

The Sequential Test does not need to be applied for individual developments under the following circumstances:

- The site has been identified in development plans through the Sequential Test.
- Applications for minor development or change of use (except for a change of use to a caravan, camping or chalet site, or to a mobile home or park home site).

It is normally reasonable to presume and state that individual sites that lie in Zone 1 satisfy the requirements of the Sequential Test; however, consideration should be given to risks from all sources, areas with critical drainage problems and critical drainage areas (as defined in SWMPs).

For developments that do not fall under the above categories, local circumstances must be used to define the area of application of the Sequential Test (within which it is appropriate to identify reasonably available alternatives). The criteria used to determine the appropriate search area relate to the catchment area for the type of development being proposed. For some sites this may be clear, in other cases it may be identified by other Local Plan policies¹³. A pragmatic approach should be taken when applying the Sequential Test.

Huntingdonshire District Council, with advice from the Environment Agency, are responsible for considering the extent to which Sequential Test considerations have been satisfied, and will need to be satisfied that the proposed development would be safe and not lead to increased flood risk elsewhere.

The information provided in this SFRA can be used to:

- Identify the area to be assessed (including alternatives) on the Flood Zone Maps that are provided with this assessment.
- Establish the risk of flooding from other sources.

¹³ NPPF Planning Practice Guidance: Flood Risk and Coastal Change (paragraph 033, Reference ID: 7-056-20140306)
March 2014



• Follow the instructions given in the Planning Practice Guidance.

5.4.2 Exception Text

If, following application of the Sequential Test it is not possible for the development to be located in areas with a lower probability of flooding the Exception Test must then be applied if deemed appropriate. The aim of the Exception Test is to ensure that more vulnerable property types, such as residential development can be implemented safely and are not located in areas where the hazards and consequences of flooding are inappropriate. For the Test to be satisfied, both of the following elements have to be accepted for development to be allocated or permitted:

- 1. It must be demonstrated that the development provides wider sustainability benefits to the community that outweigh flood risk, informed by a SFRA where one has been prepared.
- Local Planning Authorities will need to consider what criteria they will use to assess whether this part of the Exception Test has been satisfied, and give advice to enable applicants to provide evidence to demonstrate that it has been passed. If the application fails to prove this, the Local Planning Authority should consider whether the use of planning conditions and / or planning obligations could allow it to pass. If this is not possible, this part of the Exception Test has not been passed and planning permission should be refused¹⁴.
- 2. A site-specific Flood Risk Assessment must demonstrate that the development will be safe for its lifetime, taking account of the vulnerability of its users, without increasing flood risk elsewhere, and, where possible, will reduce flood risk overall.
- The site-specific Flood Risk Assessment should demonstrate that the site will be safe and the people will not be exposed to hazardous flooding from any source. The following should be considered^{15:}
 - The design of any flood defence infrastructure.
 - · Access and egress.
 - Operation and maintenance.
 - Design of the development to manage and reduce flood risk wherever possible
 - Resident awareness.
 - Flood warning and evacuation procedures.
 - Any funding arrangements required for implementing measures.

•

The NPPF and Planning Practice Guidance provide detailed information on how the Test can be applied.

¹⁴ NPPF Planning Practice Guidance: Flood Risk and Coastal Change (paragraph 037, Reference ID: 7-056-20140306) March 2014

¹⁵ NPPF Planning Practice Guidance: Flood Risk and Coastal Change (paragraph 038, Reference ID: 7-056-20140306)
March 2014



6 Climate Change

6.1 Revised Climate Change Guidance

The Environment Agency published updated climate change guidance on 19 February 2016, which must now be considered in all new developments and planning applications. The Environment Agency can give a free preliminary opinion to applicants on their proposals at preapplication stage. There is a charge for more detailed pre-application planning advice. The LLFA should be contacted for advice on flood risk from local watercourses, surface, or groundwater.

6.2 Peak River Flows

The peak river flow allowances show the anticipated changes to peak flow by river basin district which the subject watercourse resides. Once this is determined, guidance on uplift in peak flows are assigned for three allowance categories, Central, Higher Central and Upper End which are based on the 50th, 70th and 90th percentiles respectively. The allowance category to be used is based on the vulnerability classification of the development and the flood zones within which it resides.

These allowances (increases) are provided for three climate change 'epochs':

- Total potential change anticipated for '2020s' (2015 to 2039)
- Total potential change anticipated for '2050s' (2040 to 2069)
- Total potential change anticipated for '2080s' (2070 to 2115)

One or two of the percentiles are provided for each combination of vulnerability and flood zone, which in the latter case provides a 'range' of allowances. The watercourses in Nuneaton and Bedworth fall within two different River Basin Districts – allowances for the Severn River Basin District are provided in Table 6-1 and the Humber River Basin District are provided in Table 6-2.

Table 6-1: Peak river flow allowances for the Severn river basin district (River Sowe and tributaries)

Allowance category	Total potential change anticipated for '2020s' (2015 to 39)	Total potential change anticipated for '2050s' (2040 to 2069)	Total potential change anticipated for '2080s' (2070 to 2115)
Upper end	25%	40%	70%
Higher central	15%	25%	35%
Central	10%	20%	25%

Table 6-2: Peak river flow allowances for the Humber river basin district (River Anker and tributaries)

Allowance category	Total potential change anticipated for '2020s' (2015 to 39)	Total potential change anticipated for '2050s' (2040 to 2069)	Total potential change anticipated for '2080s' (2070 to 2115)
Upper end	25%	40%	50%
Higher central	15%	25%	30%
Central	10%	20%	20%

6.2.1 High++ allowances

High++ allowances only apply in assessments for developments that are very sensitive to flood risk and that have lifetimes beyond the end of the century. Further information is provided in the Environment Agency publication, Adapting to Climate Change: Advice for Flood and Coastal Erosion Risk Management Authorities.



6.2.2 Which peak river flow allowance to use?

The flood zone and flood risk vulnerability classification should be considered when deciding which allowances apply to the development or the plan. The guidance states the following

Flood Zone 2

Vulnerability classification	Central	Higher Central	Upper end
Essential infrastructure		✓	✓
Highly vulnerable		✓	✓
More vulnerable	✓	✓	
Less vulnerable	✓		
Water compatible		None	

Flood Zone 3a

Vulnerability classification	Central	Higher Central	Upper end
Essential infrastructure			✓
Highly vulnerable		Development not peri	mitted
More vulnerable		✓	✓
Less vulnerable	✓	✓	
Water compatible	✓		

Flood Zone 3b

Vulnerability classification	Central	Higher Central	Upper end
Essential infrastructure			✓
Highly vulnerable			
More vulnerable		Development not per	mitted
Less vulnerable			
Water compatible	✓		

6.3 Peak rainfall intensity allowance

Increased rainfall affects river levels and land and urban drainage systems. The table below shows anticipated changes in extreme rainfall intensity in small and urban catchments.

For Flood Risk Assessments, both the central and upper end allowances should be assessed to understand the range of impact.

Table 6-3: Peak rainfall intensity allowance in small and urban catchments

Applies across all of England	Total potential change anticipated for 2010 to 2039	Total potential change anticipated for 2040 to 2059	Total potential change anticipated for 2060 to 2115
Upper end	10%	20%	40%
Central	5%	10%	20%

6.4 Using climate change allowances

To help decide which allowances to use to inform the flood levels that the flood risk management strategy will be based on for a development or development plan allocation, the following should be considered:

 likely depth, speed and extent of flooding for each allowance of climate change over time considering the allowances for the relevant epoch (2020s, 2050s and 2080s)



- vulnerability of the proposed development types or land use allocations to flooding
- 'built in' resilience measures used, for example, raised floor levels
- capacity or space in the development to include additional resilience measures in the future, using a 'managed adaptive' approach

6.5 Climate change mapping in the SFRA

The SFRA was originally completed in 2012 before the new guidance was published, therefore climate change outlines provided in the SFRA and summary tables show the increase in Flood Zone 3a (100-year event) with an allowance of 20%, where detailed modelling was available or additional modelling was undertaken for the SFRA.

Detailed modelling of climate change allowances should be undertaken as part of a detailed sitespecific flood risk assessment to support planning applications.



This page is intentionally left blank



7 Overview of future development

7.1 Review of future development

The Nuneaton and Bedworth Borough Plan will outline how Nuneaton and Bedworth will change up to 2031.

The Plan will determine future planning policies within the Borough. The dwelling and employment land targets for the borough are regularly updated according to the most up to date SHMA assessment which is published on the council website.

The Level 2 SFRA assessment will form part of the evidence base used by the Council when deciding future allocations and sites.



This page is intentionally left blank



8 Summary assessment of proposed development sites

8.1 Introduction

An initial scoping assessment of the sites was undertaken to identify the level of flood risk and potential requirement for further, more detailed, assessment. The sites were compared against Flood Zones 1, 2 and 3 and the Flood Map for Surface Water. The sites were placed into one of four categories.

- · Sites in Flood Zone One but not shown at risk from surface water
- Sites in Flood Zone One and shown as being at risk from surface water
- Sites in Flood Zone Two
- Sites in Flood Zone Two and Three
- Sites with ordinary watercourses flowing through, or nearby, not included in flood zones which require further assessment of risk

Note: Environment Agency guidance provided with the updated Flood Map with Surface Water places limitations on the base map scale and zoom scale at which it can be displayed as scales larger than these implies an inappropriate degree of accuracy which may lead to increased risk of misinformed decision making.

Thus when using the maps, it should be appreciated that the level of detail of the analysis does not reflect the high resolution inferred by the scale of the mapping. To understand the risk of flooding at an individual property scale would require more detailed modelling to be prepared.

8.2 Surface Water Drainage Assessment

A simple scoping assessment was conducted to provide a broad and generalised assessment of the hydraulic and geological characteristics of each development site to determine the constraining factors for surface water management at the proposed development sites. This assessment is designed to inform the early-stage site planning process and is not intended to replace site-specific detailed drainage assessments.

Greenfield runoff rates for each ward have been calculated using the Revitalised Flood Hydrograph (ReFH) method for non-permeable areas and the FEH Statistical method for permeable areas. The data required for these calculations was derived on a ward-by-ward basis using the FEH CD-ROM, a database of numerical descriptors representing the hydrological characteristics of watercourse catchments in the UK. Catchments were chosen which were considered to be representative of the ward, generally with a small area and fully contained within the ward boundaries. The catchment descriptors used are as follows:

BFIHOST A measure of the catchment permeability (%)

DPLBAR A measure of drainage path length and a function of site area (km)

DPSBAR A measure of the average catchment slope (m/km) SAAR4170 A measure of the average annual rainfall (mm)

The required attenuation volume was estimated using the Quick Storage Estimate tool in the software package WinDES by MicroDrainage. This tool derives a range of attenuation volumes by comparing post development runoff rates with maximum allowable discharge rates (i.e. greenfield runoff rates) for two extreme drainage outfall schematisations, assuming one large storage feature serving the entire site. For the purposes of this scoping assessment it has been assumed that development of the sites will create 75% impervious surfaces.

From the catchment characteristics derived above and additional datasets (areas susceptible to groundwater flooding map, Soil map of England and Wales, Environment Agency 'What's in your Backyard' online mapping) a broad criterion for the applicability of SUDS techniques was determined. These criteria were then used to carry out a simple assessment of the likely 2016s4010 NBBC SFRA Updated FINAL v1.0.doc



feasibility of different types of SUDS techniques at each of the proposed development sites. SUDS techniques were categorized into 5 main groups as follows.

Table 8-1: Summary of SUDS Categories

SUDS Type	Technique
Source Controls	Green Roof, Rainwater Harvesting, Pervious Pavements, Rain Gardens
Infiltration	Infiltration Trench, Infiltration Basin, Soakaway
Detention	Pond, Wetland, Subsurface Storage, Shallow Wetland, Extended Detention Wetland, Pocket Wetland, Submerged Gravel Wetland, Wetland Channel, Detention Basin
Filtration	Surface Sand filter, Sub-Surface Sand Filter, Perimeter Sand Filter, Bioretention, Filter Strip, Filter Trench
Conveyance	Dry Swale, Underdrained Swale, Wet Swale

The suitability of each SUDS type for the proposed developments has been displayed using a traffic light colour system in the summary tables.

Suitability	Description
	The SUDS Group and its associated techniques are unlikely to be suitable at the development site based on the results of this assessment
	More detailed assessment may demonstrate that this type of SUDS is suitable for use at this site
	The SUDS Group and its associated techniques may be suitable at the development but is likely to require additional engineering works. Some techniques from this group may not be suitable for use at the development.
	The SUDS Group and its associated techniques are likely to be suitable at the development site based on the results of this assessment.
	More detailed assessments should be carried out during the site planning stage to confirm the feasibility of this type of SUDS.

8.3 Updated summary tables and maps

In August 2016, the original SFRA has been updated to include the following:

- Changes to site boundaries of existing sites.
- Inclusions of additional sites
- Changes in naming convention of the sites.
- Inclusion of depth, velocity and hazard information for each site (where available) within the summary table.

The revised detailed summary tables can be found in Appendix A.



9 Flood Risk from Canals

9.1 Introduction

Two canals, the Coventry Canal and the Ashby-de-la-Zouch Canal are located in the Nuneaton and Bedworth Borough. Primary flood risk from canal breaches for the proposed development sites in this SFRA is from the Coventry Canal. The Coventry Canal flows from the Coventry Basin to Atherstone Locks in one continuous pound (a stretch of canal between two locks) before continuing on towards Tamworth. The canal flows north through Nuneaton and is adjacent to a number of the proposed development sites. Along the course of the Coventry Canal there are numerous sections where watercourses run either adjacent or underneath the canal. Therefore, understanding the interactions of the canal and main rivers are integral to understanding of flood risk in the area.

As part of assessing flood risk from the canals, worst case canal inundation assessments have been identified based on areas of raised embankments in close proximity to proposed development sites. These assessments do not take the structural integrity of the embankment into account or quantify a risk of failure. Flooding may occur at any location along the canal system where there is a raised embankment. Canal inundation analysis is therefore indicative and digital plans only have been submitted as part of this SFRA. At locations that could be affected by inundation from canal breach more detailed assessments should be included in the site FRAs. This should be based on a more detailed appreciation of the hazard and the implications during a flood emergency.

9.2 Flood Risk from Canals

Canals do not generally pose a direct flood risk as they are a regulated water body. The residual risk from canals tends to be associated with lower probability events such as overtopping and embankment failure.

The residual risk associated with canals is more difficult to determine as it depends on a number of factors including, for example, the source and magnitude of surface water runoff into the canal, the size of the canal, construction materials and level of maintenance. The probability of a breach is managed by continued maintenance.

No attempt is made in this SFRA to assess the probability of failure other than noting that such events are very rare. However, in accordance with NPPF, all sources of flooding need to be considered. If a breach event were to occur then the consequences, to people and property, could be high. In order to understand the possible impacts, a series of inundation models have been generated for this SFRA. It should be noted that the canal breach locations have been identified based on areas of the canal that includes raised embankments. The mapping is intended to provide an indication of the likely impact of selected failure scenarios. It is not intended that inundation mapping provides a comprehensive analysis of all failure scenarios and further site specific analysis will need to be considered at all sites located within the vicinity of a canal system. Developers should be aware that any site that is at or below canal bank level may be subject to canal flooding and this should be taken into account when building resilience into low level properties

According to the Warwickshire PFRA there are no known records of flooding events that relate to the Coventry Canal and the Ashby-de-la-Zouch Canal within the Nuneaton and Bedworth Borough.

A "Canal Hazard Zone" has been created for proposed development sites, where applicable, to show areas that could potentially be affected by flooding in the event of breach of selected raised canal embankments. These are based on broad scale modelling techniques and should only be taken as an indication of the extent of flooding at potential risk. The methodologies used to derive the risk from canal inundation are outlined in the next section.



9.3 Canal Inundation Methodology

Canal breaches can be caused by overtopping and erosion of canal embankments. In general, failure is more commonly caused by degradation of the canal lining and erosion within the embankment slope until failure occurs.

Flooding from a breach of a canal embankment is largely dictated by canal and ground levels, canal embankment construction, breach characteristics and the volume of water within the canal that can discharge into the lower lying areas behind the embankment. For this study, the potential maximum flood extent is limited by the maximum volume of water within a pound length. However, during a joint probability flood event or if there is an interaction between a canal and watercourse then the volume and extent of flooding may increase.

The potential breach outflow volume is dictated either by the upstream canal pound length or, for long pound lengths, how quickly the operating authorities can react to prevent further water loss. A pound length was calculated for the Coventry Canal and possible breach locations at the proposed development sites were identified. Areas lower than the estimated minimum canal water levels were assumed to be at potential risk from a canal breach. Canal water levels and surrounding ground levels were determined using LIDAR data.

There are a number of uncertainties associated with the simulation of flooding from canals in either overtopping or breach conditions. A number of assumptions have been used in the simulation of flooding for Nuneaton and Bedworth Borough for this SFRA:

- Generally, the Coventry Canal is 10-12 metres wide.
- The minimum depth of approximately 1.2metres
- The canal is typically shallow but variability in depth along the course has not been taken into account.
- An impound length of water was calculated from the Coventry Basin to the next nearest locks located in Atherstone.
- That British Waterways would be notified of the break immediately and have engineers on site within one hour.

These assumptions should be considered when using and reviewing the mapping produced from the modelling.

A breach hydrograph was developed using a 1-D HECRAS model to represent the three stage mechanism with the starting water level as bank full. The respective pound lengths were applied to the model. The breach hydrographs obtained from HECRAS were fed into a two dimensional JFLOW model to assess potential flood inundation extents along the length of the canal. Inflows were applied to the JFLOW model along the canal at potential breach locations.

9.4 Flooding from Coventry Canal in Nuneaton & Bedworth

Canal flooding is an unlikely occurrence and so should be considered to be a residual risk. The locations at the proposed development sites where canal inundation was assessed are detailed below:

- On the right bank of the Coventry Canal (SP3529 9303) at the junction of the canal and an overflow channel. Land situated in the development site HSG11 is significantly lower than the canal channel therefore would be at risk should canal inundation occur.
- On the right bank of the Coventry Canal (SP 3655 8962). The Griff Brook flows perpendicular to the canal at this location. Although two proposed development sites (HSG3 & EMP1) border the canal downstream of this location, site EMP1 is shown to be on higher ground and therefore not at significant risk. Ground levels for development site HSG3 are significantly lower, therefore increasing the flood risk should canal inundation occur.
- Although there are no previous records of flooding along the canal the primary flood risk appears to be from overtopping.



9.5 Data Availability

A series of worst case canal inundation appraisals have been undertaken at selected locations along the canal system in Nuneaton and Bedworth. Due to the potentially numerous locations for failure scenarios, the canal mapping is considered indicative only and will need to be reviewed and updated as part of any detailed site specific FRA. The location of inundation scenarios was based on the location of elevated canal systems and vulnerable infrastructure. The actual probability of failure, at any location, has not been assessed in this SFRA.

9.6 Inundation Results

Simulated inundation from the Coventry Canal was conducted at the locations described in section 9.4. This section provides a summary of the canal inundation from these breach points. Figure 9-1 shows the inundation from a canal breach on the Coventry Canal adjacent to development site HSG_11. Flooding extends directly into the development site due to the sloping topography. Flood water is shown to be restricted by a former railway embankment that runs directly through the site. However, this embankment is overtopped at two low points located in the centre and south of the site (SP3527 9341 & SP3575 9292). From these locations flooding follows the topography, entering the River Anker's floodplain and extending along the watercourse.

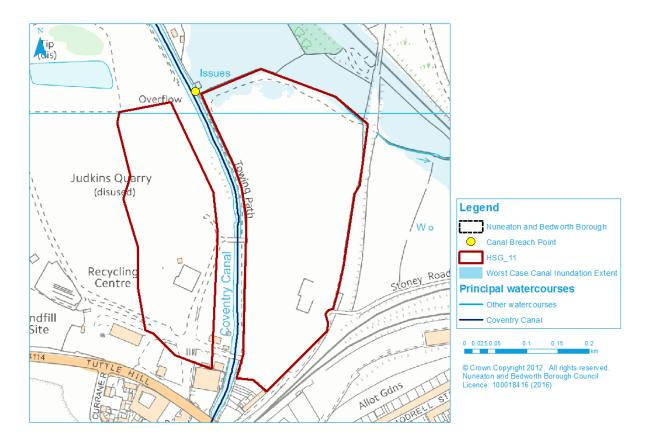


Figure 9-1: Canal Inundation at site HSG11

In order to best represent canal inundation at HSG3, two scenarios were run for the breach of the Coventry Canal at this development site. The first scenario was a canal breach at the location of Griff Brook flowing underneath the canal. The extent of flooding from this breach is shown in Figure 9-2. Flood water affects the northern and eastern boundary of the development site, with water following low points in the topography. Flood water predominately flows north away from the site, following the course of Wem Brook.



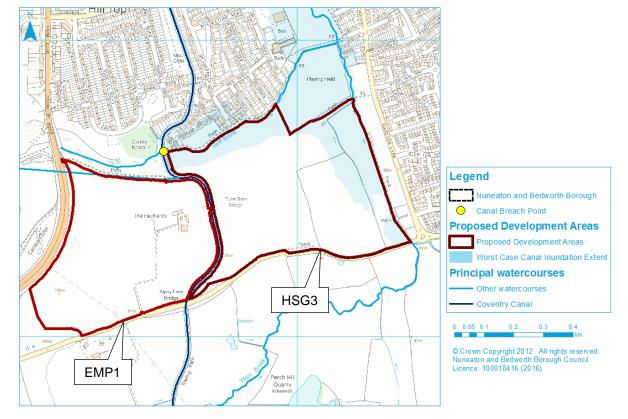


Figure 9-2: Canal inundation at Site HSG3 (Scenario One)

The second scenario was a canal breach located between development sites EMP1 and HSG3 where a bridge crosses the canal. The extent of flooding is shown in Figure 9-3. From this breach site, flooding is more widely spread than the previous scenario, covering the majority of the site with only a small portion in the south remaining unaffected. This extent of flooding can be attributed to the location of the canal breach, breaching onto higher ground than the rest of the site. Flood water therefore flows into lower land rather than be restricted by higher land, as shown in Scenario 1. Like Scenario 1, flooding extends along the course of the Wem Brook in both a northern and southern direction.



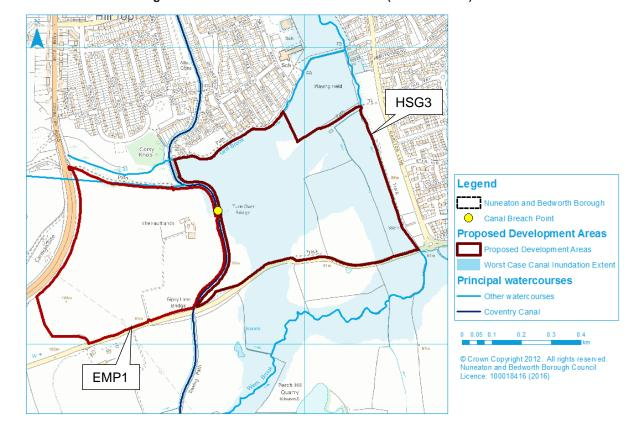


Figure 9-3: Canal inundation at Site HSG3 (Scenario Two)

9.6.1 Implications

The modelled scenarios show a worst case situation should canal inundation occur but does not assess the probability of failure. The mapping shows the residual risk as the canal should be well maintained.

However, development at sites adjacent to the canal will need to consider this residual risk as part of a detailed FRA. Any development should be set back eight metres from the canal, providing a buffer strip to 'make space for water' and to allow access for maintenance or repair should it be required.

9.7 Seeswood Pool

Consultation with the Environment Agency has identified one reservoir held on the EA's reservoir register: Seeswood Pool (SP32800 90500). Environment Agency records show the undertaker of Seeswood Pool to be Warwickshire County Council. Undertakers are the operators, users or owners of the reservoir and have ultimate responsibility for the safety of the reservoir.

The EA are the enforcement authority for the Reservoirs Act 1975 in England and Wales. The EA ensure reservoirs are regularly inspected and essential safety work carried out if required.

According to the Level 1 SFRA, there is no history of any recorded breach or overtopping of this reservoir.

The extent of flooding from Seeswood Pool is shown in the EA's Interactive Maps on their website (http://www.environment-agency.gov.uk/homeandleisure/37793.aspx). These maps show the largest area that might be flooded if a reservoir were to fail and release the water it holds. As with the canal inundation maps, the maps on the EA website show a worst case scenario and do not give any information about the likelihood of flooding to an area.

The map of flooding from Seeswood Pool shows inundation follows the path of the un-named watercourse downstream of the reservoir. The extent of the reservoir inundation is slightly greater than Flood Zone Two upstream of the A444. Downstream of the A444 the extent is very similar to that of Flood Zone Two.



In the unlikely event of failure of Seeswood Pool, small areas of the following proposed development sites would be at risk.

• HSG2

Developers should consider reservoir flooding during the planning stage. Given the relatively small proportion of the sites that would be affected should there be a failure at Seeswood Pool, developers should consider using these areas of the sites as public open space and green infrastructure.



10 Flood defences and critical structures

10.1 Flood defences

10.1.1 Residual Risk

The Nuneaton and Bedworth Level 2 SFRA presents the risk of flooding from watercourses across the borough. It focuses on those areas at greatest risk, where strategic development sites have been proposed by the council. The river modelling that has been developed for the SFRA is of a strategic nature. Detailed studies should seek to refine the understanding of flood risk from all sources where a specific site risk assessment is required.

Consideration of residual risk behind flood defences has been undertaken as part of this study. The residual risk of flooding in an extreme flood event or from failure of defences should always be carefully considered.

The condition of existing flood defences and whether they will continue to be maintained and/or improved in the future is an issue that needs to be considered as part of the risk based sequential approach and in the light of this, whether proposed land allocations are appropriate and sustainable. In addition, detailed Flood Risk Assessments (FRAs) will need to explore the condition of defences thoroughly, especially where these defences are informal and contain a wide variation of condition grades. It is important that all of these assets are maintained in a good condition.

A review of key defences across the borough and their condition has been included in Section 3.4.

The following scenarios have been assessed as part of this SFRA

- Scenario One: An extreme (1000-year event) causing overtopping of the cut-off embankments on the River Anker
- Scenario Two: Removal of the cut-off embankments on the River Anker in a 1 in 20vear event
- Scenario Three: Removal of the cut-off embankments on the River Anker in a 1 in 100year event.

The results of these scenarios are shown in Figure 10-2 to Figure 10-3.

Figure 10-1 shows the residual risk should an extreme event cause overtopping of the cut-off embankments on the River Anker. The extent of flooding in Nuneaton town centre is increased, notably to the left of the A444. Additionally, the flood relief channel is overwhelmed during an extreme event, with water overtopping on both banks.

Figure 10-2 and Figure 10-3 show the flood extent in Nuneaton town centre if the cut-off embankments were removed (i.e. an undefended scenario). The effect during a 1 in 20-year flood event is negligible, with flood water being stored in the area at Attleborough Fields. A similar result is shown during a 1 in 100-year flood event, with negligible increases in flood extent through the town centre.

The similarity of the results from the 1 in 100 year defended against the 1 in 100-year undefended outline (shown in Figure 10-3) suggest the standard of protection provided by the cut-off embankments may be less than 1 in 100 years SoP. If the SoP were 100-years, then it would be expected that the outlines would be significantly different.

Developers should consider the standard of protection provided by defences and residual risk as part of a detailed flood risk assessment.



Legend

Watercourse

Cut off embankments

Nuneaton Town Centre

1% AEP defended

0.1% AEP defended

0.1% AEP defended

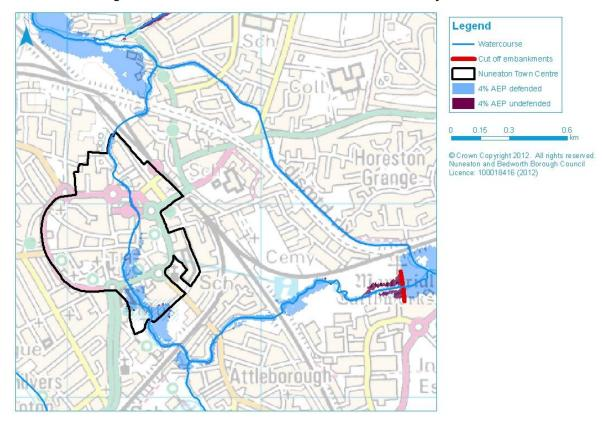
10 0.15 0.3 0.6 km

Corown Copyright 2012. All rights reserved.

Nuneaton and Bedworth Borough Council Licence: 100018416 (2012)

Figure 10-1: Overtopping of cut-off embankments in an extreme event (1 in 1000 year)







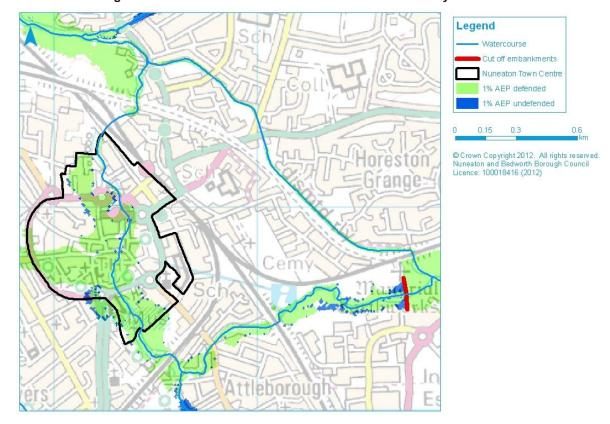


Figure 10-3: Removal of cut-off embankments in a 1 in 100-year event

10.1.2 Future Risk

Section 3.4 describes how a Policy 4 was applied to policy unit containing the Nuneaton and Bedworth Area in the Trent CFMP. This policy requires the current level of flood risk to be sustained in the future. The River Anker detailed model was run with defences for the 1 in 100 years (1% AEP) event and the 1% AEP plus climate change event, to assess the possible protection of the River Anker flood defences in the future, assuming the defences are maintained to the current level. A comparison of the flood extents produced is shown in Figure 10-4.

The modelling results indicate that if the current level of defence is sustained into the future the extent of flooding from the River Anker in Nuneaton town centre from a 1 in 100-year flood will increase. In addition, the increase in water levels as a result of climate change will cause overtopping of the flood relief channel.

The modelling suggests that maintaining the current level of defence into the future will increase the level of risk from the current situation. Further defence measures may be required to maintain the current level of risk into the future.

For example,

 Flood risk to Nuneaton Town Centre may be reduced through attenuation of flows on the Wem Brook or Bar Pool Brook using flood storage or wetland areas

Creation of wetland and storage areas would not only provide space to store water and attenuate flows. It would also provide Green Infrastructure within the Nuneaton and Bedworth Borough, improving accessibility to waterways and improving water quality, supporting regeneration and improving opportunity for leisure, economic activity and biodiversity. The ability to implement any flood defence measures will be affected by land availability and funding.

These measures should be investigated and incorporated into the Local Flood Risk Management Strategy being prepared by the LLFA (Warwickshire County Council). Consideration should be given to the timing and funding of the measures, as well as the communities that will benefit from the implementation, which could include new development proposed in the plan.



Legend

Watercourse
Cut off embankments
Nuneaton Town Centre

1% AEP defended
1% AEP + climate change (def)

0 0.15 0.3 0.6 Nm

Ocrown Copyright 2012. All rights reserved.
Nuneaton and Bedworth Borough Council Licence: 100018416 (2012)

Figure 10-4: Assessment of future flood risk on the River Anker if current defence level is maintained.

10.2 "Critical Structures"

In addition to the Environment Agency's formal flood defence assets, there are other flood risk management (FRM) measures in place in the borough. These include:

- Council owned assets
- Environment Agency Flood Warning Areas (FWAs)
- Critical structures such as bridges, weirs, culverts and trash screens which may affect local hydraulics and flood risk.

10.2.1 Designation of features/structures

Under the FWMA 2010 EA, LLFAs, district councils, the EA and internal drainage boards have legal powers to "designate" structures and features that affect flood or coastal erosion risk (whether or not it was originally intended to do so) and are not directly maintained by these organisations.

A designation is a legally binding notice served by the designating authority on the owner of the feature and will automatically apply to anyone dealing with the land and to successive owners or occupiers of a particular property of parcel of land.¹⁶

Four conditions must be satisfied to enable a structure or feature to be designated. These are outlined in Table 10-1. If any of the four conditions cannot be met than designation is not possible.

Should a feature/structure be designated the owner should be able to continue to use the structure/feature. They may also alter, remove or replace the structure of feature providing they have the prior consent of the designating authority.

Information Note: Designation of structures and features for flood and coastal erosion risk management purposes (Defra, July 2012).



Table 10-1: Designation conditions

Condition		
1	The designating authority thinks the existence of the structure or feature affects a flood or coastal erosion (or both) risk.	
2	The designating authority has flood or coastal erosion risk management functions in respect of the risk being affected.	
3	The structure or feature is not already designated by another designating authority.	
4	The owner of the structure or feature is not a designating authority.	

The following factors should also be considered¹⁶.

- An assessment of flood or coastal risk associated with the structure/feature in terms of the consequences of its alteration, removal or replacement.
- Consider the general circumstances of the owner of the structure/feature. (A designating authority may reach an agreement with a third party, with respect to flood risk management, without recourse to a designation.)
 - If the designating authority is confident that the owner is aware of the flood or coastal erosion risk management function that their structure/feature serves, then designation may not be relevant
 - If the designating authority is confident that the management, use or treatment of the structure/feature does not give rise to adverse risks then designation may not be relevant.
- Assess the vulnerability of the structure/feature to change or damage
- Assess any need for emergency repairs by the owner or intervention by the designating authority.

Further information on the designating of structures and features can be found in the Defra Information Note: Designation of structures and features for flood and coastal erosion risk management purposes (July 2012).

10.2.2 Critical structures within Nuneaton and Bedworth Borough

As part of the Level 2 SFRA, we have prepared an outline assessment of potential critical structures which may affect flood risk.

Possible critical structures identified in the Level 2 SFRA include:

- Change Brook: A5 culvert. Surcharging of this culvert may cause backing up of Change Brook to the north of the A5, increasing risk to Overbrook Grange
- Change Brook: Coniston Way culvert: surcharging or failure of this culvert, in an extreme event, may cause backing up of Change Brook increasing risk to properties in the area.
- Railway embankments at Attleborough
- Railway embankments at Bedworth Heath

It is recommended that the ownership of these structures is identified to determine whether they are owned by a designating authority. Designation is not possible on any structures owned by a designating authority.

For any of the structures/features not owned by a designating authority it is recommended the factors outlined in Section 10.2.1 above should be considered and a more detailed assessment be prepared, if required. The resolution of the assessment possible for the Level 2 SFRA is probably less than required to identify all appropriate features.



This page is intentionally left blank



11 Critical Drainage Areas and Green Infrastructure

11.1 Critical Drainage Areas

11.1.1 Introduction

The Town and Country Planning Order 2006 defines Critical Drainage Areas (CDAs) as "an area within Flood Zone 1 which has critical drainage problems and which has been notified...[to]...the local planning authority by the Environment Agency". However, the Environment Agency Standing Advice also recognises the part that SFRAs play in identifying areas with drainage problems and in doing so highlighting areas that need a FRA to consider drainage in detail.

Certain locations are particularly sensitive to an increase in the rate of surface water runoff and or/volume from a new development. There are generally known local flooding problems associated with these areas. These areas have been defined as possible CDAs in the SFRA. Specific drainage requirements are required in these areas to help reduce local flood risk. These are areas with complex surface water flooding problems that would benefit from a Surface Water Management Plan and subsequent drainage strategy.

The SFRA has identified possible Critical Drainage Areas where:

- 2. There is a high risk of localised flooding from ordinary watercourses including culverts surcharging and overland surface water flows, including the potential for flooding from the sewer network due to failure/blockage or exceedance events when the storm return period is greater than the sewer was designed for, or
- 3. Where there are areas of significant redevelopment planned that could have a significant impact on surface water runoff to local watercourses and the sewer network.

Screening for possible CDAs within the Nuneaton and Bedworth area was undertaken using data from the following sources:

- Past flooding information from the Warwickshire PFRA
- The Flood Map for Surface Water (FMfSW)
- An assessment of properties at risk based on the FMfSW
- Severn Trent Water DG5 register

The historical flood records from Severn Trent Water (STW), the Environment Agency and Warwickshire County Council were analysed to help identify any possible CDAs throughout the borough. It was assumed that where a historical record exceeded an eight metre distance from a watercourse, the event was presumed to be from surface water runoff or by exceeding sewer capacities.

Severn Trent Water provided historical flooding records from this SFRA. Details of the sewer network were not made available for use in the assessment. The sewer network can have a significant impact on the location of surface water and sewer flooding for more frequent events. It can also affect the distribution of water throughout urban catchments during flood events, passing excess flows from the combined network into watercourses through combined sewer overflows.

Using the available data, possible CDAs have been provided as part of the SFRA and are detailed in Table 11-2 and Figure 11-1.

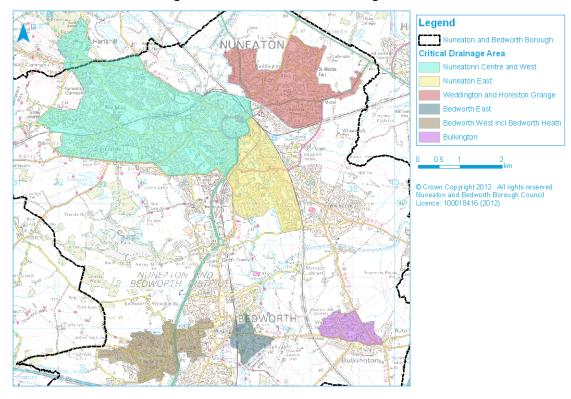
Table 11-1: Possible Critical Drainage Areas

Possible Critical Drainage Area	Reason
Nuneaton Centre and West	 Reported sewer and surface water flooding incidences SFRA analysis shows significant surface water flooding hotspot Properties shown as affected in the DG5 register



Possible Critical Drainage Area	Reason
Nuneaton East	 Reported sewer and surface water flooding incidences SFRA analysis shows significant surface water flooding hotspot Properties shown as affected in the DG5 register
Weddington and Horeston Grange	 SFRA analysis shows significant surface water flooding hotspot Properties shown as affected in the DG5 register
Bedworth East	 Reported sewer and surface water flooding incidences Properties shown as affected in the DG5 register
Bedworth West including Bedworth Heath	 Reported sewer and surface water flooding incidences SFRA analysis shows significant surface water flooding hotspot Properties shown as affected in the DG5 register
Bulkington	 Reported sewer and surface water flooding incidences SFRA analysis shows significant surface water flooding hotspot Properties shown as affected in the DG5 register

Figure 11-1: Possible Critical Drainage Areas



The possible CDAs are shown in Figure 11-1 and it can be seen that without risk based information for the sewer network the CDAs cover an extensive area. Sewer network details such as sewer capacities and drainage direction would help refine CDAs. The CDAs provided in



the SFRA should be refined over time as more detailed information on flood risk and local flood management assets, including Severn Trent Drainage Areas and sewered catchments, becomes available. In addition, it should be noted that the delineation of SFRAs utilised existing historic flooding data including the DG5 register. These data sets only include reported and known flooding events. There may have been other flood events within the borough that are not included in these datasets and therefore were unavailable for this analysis. The possible CDAs identified here should therefore only be taken as a starting point in the identification of areas for which a SWMP would be beneficial.

11.1.2 Recommendations for Surface Water Management

Under the FWMA county councils and unitary authorities are responsible for a leadership role in local flood risk management, of which the production of a SWMP may be required. However, unitary and county local authorities can delegate the production of a SWMP to a lower tier. A SWMP is undertaken in consultation with key local partners who are responsible for surface water management and drainage in their area.

Warwickshire County Council, as the lead for local flood risk management, should co-ordinate any future surface water management work. The Defra Surface Water Management Plan Guidance (2010) supports the use of SFRAs in providing the evidence base for where SWMPs are required.

Nuneaton and Bedworth Borough Council, the Environment Agency, Severn Trent Water and Warwickshire County Council should work closely together, using the outputs from the SFRA as a starting point, to identify any requirement for, potential locations of, and priorities for SWMPs. They should identify particular hotspots where surface water solutions can be identified or more detailed modelling is needed.

Surface water management needs to take a holistic approach, taking into account all the sources of local flood risk, including from sewers, overland flow, culverted and open watercourses and groundwater. A suite of options is available for surface water management including source control, such as the implementation of SUDs, increasing the capacity of sewers or watercourses, storing excess water and managing exceedance flows through urban design and "Green Infrastructure". SWMPs should provide the opportunity to undertake detailed sewer modelling and pool together the knowledge and understanding from different organisations to help assess options to reduce surface water flood risk to new and existing development.

Options to reduce flood risk in one location should not increase risk upstream or downstream. SWMP areas may cross one or more local authority area and different local authorities, the Environment Agency and Severn Trent Water can be brought together in a SWMP partnership to develop sustainable options to manage surface water flood risk. Where there are possible interactions with canals the Canal and Rivers Trust should also be involved.

There is the potential for groups of development sites coming forward to share a central and integrated solution for managing surface water runoff. This is best investigated further through a Drainage Strategy during the detailed FRA stage. Such solutions can provide great benefits besides water management, including providing recreational facilities, improving biodiversity and making communities a better place to live. Where there are several sites that would share a communal facility, such sites may be funded through developer Section 106 or Community Infrastructure Levy payments. Drainage Strategies can be particularly useful for considering, recommending the implementation of, and long term management arrangements for, SUDS and setting appropriate runoff rates from new development.

11.2 Green Infrastructure

Green Infrastructure is a planned and managed network of natural environmental components and green spaces that intersperse and connect the urban centres, suburbs and rural fringe and consist of:

- Open spaces parks, woodland, nature reserves, lakes
- Linkages River corridors and canals, and pathways, cycle routes and greenways
- Networks of "urban green" private gardens, street trees, verges and green roofs.



The identification and planning of Green Infrastructure is critical to sustainable growth. It merits forward planning and investment as much as other socio-economic priorities such as health, transport, education and economic development. GI is also central to climate change action and is a recurring theme in planning policy.

With regards to flood risk, green spaces can be used to manage storm flows and free up water storage capacity in existing infrastructure to reduce risk of damage to urban property, particularly in city centres and vulnerable urban regeneration areas. Green infrastructure can also improve accessibility to waterways and improve water quality, supporting regeneration and improving opportunity for leisure, economic activity and biodiversity.

The evidence base provided in the Level 2 SFRA should be used to enhance the Nuneaton and Bedworth Green Infrastructure Plan¹⁷. River corridors identified as functional floodplains are an excellent linkage of GI and can provide storage during a flood event. Areas identified within the urban environment or upstream of a critical surface water flood area should be incorporated into council GI strategies. Opening up land to create flow paths or flood storage areas can help protect current and future property.

In certain circumstances runoff green space can cause flooding in developed areas. This should be considered through further detailed work in a Surface Water Management Plan.

GI Zones identified in the 2009 Green Infrastructure Plan relevant to flood risk are outlined in Table 11-2.

Table 11-2: GI Zones

GI Zone	Project	Description	Flood risk implications	
2 Post-industrial discovery zone	2d. Midland Quarry water body	Enhance link with the adjacent canal. Future development such as a marina and diving centre	Increased provision of water storage through attenuation and balancing scheme for the canal and associated hydrology	
3 Urban Waterways and wetlands zone	3a. Wetland enhancement and improved management presence/access enhancement to valley at Camp Hill	Widening and diversifying wetlands and riparian habitats	Linking of existing wetland habitats and expansion/buffering of riparian habitat corridors providing space for water	
	3b. Floodplain Parklands	Linked network (along Anker, Ashby Canal and Wem Brook) of wetland spaces – flood meadow parklands and lakes	Increased space for water storage	
	3c. Urban river corridor	A greenway along the River Anker from Hartshill railway bus station to town centre north, providing a north-south link.	Increased space for water storage	
	3d. Restoration and enhancement of the river edges within George Eliot and Riversley Parks	Enhanced wetland character along the watercourse, expanding and linking wetland habitat.	Flood attenuation. Vegetated banks will help aid future flood risk management	
	3e. Anker Valley east	Restoration, enhancement and expansion of the wetland landscape character around Nuneaton East.	Wetland habitat creation and enhancement will help reduce flood risk through increased flood storage potential	
	3f. Keresley Wetland Park	Creation of an enhanced and better linked series of wetland habitats	Expanded and more flexible wetland habitat with greater resilience to flood risk.	

¹⁷ Nuneaton and Bedworth Green Infrastructure Plan: Final Report (Nuneaton and Bedworth Borough Council, 2009) 2016s4010 NBBC SFRA Updated FINAL v1.0.doc



12 FRA requirements

12.1 Over-arching principles

The Nuneaton and Bedworth SFRA focuses on delivering a strategic assessment of flood risk within the area. Prior to development, site-specific assessments will need to be undertaken to ensure all forms of flood risk at a site are fully addressed. In addition, following the Sequential Test, some sites may be put forward for the Exception Test. These will require further work in a detailed FRA. Any site that does not pass the Exception Test should not be allocated for development. It is normally the responsibility of the developer to provide a FRA with an application. However, a LPA can decide to commission a detailed, site-specific FRA to help them decide upon allocations in the high risk zone. The Level 2 SFRA cannot provide this level of site-specific information.

It should be acknowledged that a detailed FRA may show that a site is not appropriate for development of a particular vulnerability, or at all. Where the FRA shows that a site is not appropriate for a particular usage, a lower vulnerability classification may be appropriate.

12.2 Requirements for flood risk assessments

The aim of a FRA is to demonstrate that the development is protected to the 1% annual probability event and is safe during the design flood event, including an allowance for climate change and any historic or extreme events. This includes assessment of mitigation measures required to safely manage flood risk. Development proposals requiring FRAs should:

- Apply the Sequential, and when necessary Exception, Tests
- Not increase flood risk, either upstream or downstream, of the site, taking into account the impacts of climate change
- Not increase surface water volumes or peak flow rates, which would result in increased flood risk to the receiving catchments
- Use opportunities provided by new development to, where practicable, reduce flood risk within the site and elsewhere
- Ensure that where development is necessary in areas of flood risk (after application of Sequential and Exception Tests), it is made safe from flooding for the lifetime of the development, taking into account the impact of climate change
- All sources of flood risk, including fluvial, surface water and drainage need to be considered.

FRAs for proposed developments in the Nuneaton and Bedworth Borough area should follow the approach recommended by the NPPF and associated guidance, and guidance provided by the Environment Agency.

12.3 Mitigation Measures

Mitigation measures should be seen as a last resort to address flood risk issues. Consideration should first be given to minimising risk by planning sequentially across a site. Once risk has been minimised, only then should mitigation measures be considered.

The fact that mitigation measures are discussed in this SFRA should not be taken as a presumption that the Sequential Test has been bypassed. It is included to give a fuller picture of the implications of allocating a site, and for use in a subsequent SA. Normally, suitable mitigation measures for a proposed development will be determined through assessment of flood depths via hydrological and hydraulic modelling (or use of existing models) carried out as part of a FRA.

Often the determining factor in deciding whether a particular development is appropriate is the practical feasibility, financially viability and long term maintenance implications of flood risk mitigation rather than technical limitations. Detailed technical assessments are required in the FRA to assess the practical feasibility, together with a commercial review by the developer of the cost of the mitigation works and how contributions will be made for their long term maintenance.

2016s4010 NBBC SFRA Updated FINAL v1.0.doc



At the SFRA stage, broad assumptions must be made regarding the feasibility of flood risk mitigation to highlight sites with greater development potential. The formulation of measures that not only provides an appropriate standard of protection to new development, but also reduces the risk to existing communities will be an important consideration.

Attention must also be paid to the provision of safe access and egress during flood events, including climate change, and how this is linked to flood warning and emergency evacuation where necessary. The Emergency Services and local authority should be consulted on the evacuation and rescue capabilities and any advice or requirements included.

There should be no interruption to flood flows or loss of flood storage as a result of any proposed development. Flood storage compensation may be appropriate for sites on the edge of the existing floodplain or within a flood cell.

Whilst it might be possible to identify appropriate flood mitigation measures for some sites, it is worth noting that in some instances the findings of individual FRAs may determine that the risk of flooding to a proposed development is too great and mitigation measures are not feasible or appropriate. In these instances, the development is likely to be subject to an objection by the Environment Agency.

The minimum acceptable standard of protection against flooding for new residential property within flood risk areas is the 1 in 100-year event for fluvial flooding and 1 in 100-year storm for surface water flooding, Developments susceptible to flood risk resulting from blockage or exceedance of structures should be protected beyond the 1 in 100 years plus climate change scenario. An allowance for climate change over the lifetime of the development must be made when assessing each of these scenarios. The measures chosen will depend on the nature of the flood risk.

12.4 Sustainable Urban Drainage Systems

Sustainable Drainage Systems (SuDS) are designed to maximise the opportunities and benefits that can be secured from surface water management practices. The primary benefits of SuDS can be categorised into four distinct groups. These are highlight in Figure 12-1 and are referred to as the four pillars of SuDS design.

Control the quantity Manage the quality of the runoff to prevent of runoff to pollution support the management of flood risk, and maintain and protect the natural water Water Water Quantity Quality SuDS Design Amenity Biodiversity Create and sustain Create and sustain better places for better places for nature people

Figure 12-1: Four pillars of SuDS design

Source: The SuDS Manual (C753)



SuDS provide a means of dealing with dealing with the quantity and quality of surface water whilst offering additional benefits over traditional systems of improving amenity and biodiversity. The correct use of SuDS also developments to counteract over of the negative impact that urbanisation has on the water cycle by promoting infiltration and replenishing ground water supplies. SuDS if properly designed can improve the quality of life within a development offering additional benefits such as:

- Improving air quality
- Regulating building temperatures
- Reducing noise
- Providing education opportunities
- Cost benefits over underground piped systems

SuDS should approach surface water management in the following way to maximise the benefits of such systems:

- Aim to use surface water as a resource
- Manage rainwater as close to the source as possible
- Manage runoff on the surface
- Promote infiltration
- Promote evapotranspiration
- Mimic natural processes to achieve natural runoff rates and volumes
- Treat urban runoff, providing contamination.

Given the flexible nature of SuDS they can be used in most situations within new developments as well as being retrofitted into existing developments. SuDS can also be designed to fit into the majority of spaces. For example, permeable paving could be used in parking spaces or rainwater gardens into traffic calming measures. However, it is important that SuDS be considered at the outset and during preparation of the initial conceptual site layout to ensure that enough land is given to design spaces that will be an asset to the development as opposed to an ineffective afterthought.

All new major development proposals should ensure that sustainable drainage systems for management of run-off are put in place. The developer is responsible for ensuring the design, construction and future/ongoing maintenance of such a scheme is carefully and clearly defined, and a clear and comprehensive understanding of the existing catchment hydrological processes and existing drainage arrangements is essential.

12.4.1 Types of SuDS Systems

There are many different SuDS techniques that can be implemented in attempts to mimic predevelopment drainage (Table 12-1). The suitability of the techniques will be dictated in part by the development proposal and site conditions. Advice on best practice is available from the Environment Agency and the Construction Industry Research and Information Association (CIRIA) e.g. the CIRIA SuDS Manual C753 (2015).



Table 12-1: Example SUDS Techniques

SUDS Technique	Flood Reduction	Water Quality Treatment & Enhancement	Landscape and Wildlife Benefit
Living roofs	✓	✓	✓
Basins and ponds	✓	✓	✓
Constructed wetlands	✓	✓	✓
Balancing ponds	✓	✓	✓
Detention basins	✓	✓	✓
Retention ponds	✓	✓	✓
Filter strips and swales	✓	✓	✓
Infiltration devices	✓	✓	✓
Soakaways	✓	✓	✓
Infiltration trenches and basins	✓	✓	✓
Permeable surfaces and filter	✓	✓	
drains	✓	✓	
Gravelled areas	✓	✓	
Solid paving blocks	✓	✓	
Porous pavements	✓	✓	
Tanked systems	✓		
Over-sized pipes/tanks	✓		
Storm cells	✓		

12.4.2 SuDS constraints

The design of a SuDS system will be influenced by a number of physical and policy constraints. These should be taken into account and reflected upon during the conceptual, outline and detailed stages of SuDS design. Such physical and policy factors include:

- **topography:** steep slopes making it difficult to implement shallow SuDS and increasing the velocity of runoff to the SuDS feature:
- land availability: lack of open space suitable for certain SuDS features or SuDS within the floodplain;
- contaminated land/pollutants: presence of contaminated land and pollutants that are at risk of being mobilised by SuDS features;
- **groundwater conditions:** high groundwater levels making infiltration SuDS features unfeasible:
- **geology and soil permeability**: poor permeability limiting infiltration or stability issues; and
- **future adoption and maintenance possibilities:** uncertainty regarding future maintenance and responsibility.

Table 12-2 details how some of these constraints may be overcome and includes information from both the SuDS Manual (C753).



Table 12-2: Overcoming SuDS constraints

Constraint	Solution
Land availability	SuDS can be designed to fit into small areas by utilising different systems. For example, features such as permeable paving and green roofs can be used in urban areas where space may be limited.
Contaminated soil or groundwater below site	SuDS can be placed and designed to overcome issues with contaminated groundwater or soil. Shallow surface SuDS can be used to minimise disturbance to the underlying soil. The use of infiltration should also be investigated as it may be possible in some locations within the site. If infiltration is not possible linings can be used with features to prevent infiltration.
High groundwater levels	Non-infiltrating features can be used. Features can be lined with an impermeable line or clay to prevent the egress of water into the feature. Additional, shallow features can be utilised which are above the groundwater table.
Steep slopes	Check dams can be used to slow flows. Additionally, features can form a terraced system with additionally SuDS components such as ponds used to slow flows.
Shallow slopes	Use of shallow surface features to allow a sufficient gradient. If the gradient is still too shallow pumped systems can be considered as a last resort.
Ground instability	Geotechnical site investigation should be done to determine the extent of unstable soil and dictate whether infiltration would be suitable or not.
Sites with deep backfill	Infiltration should be avoided unless the soil can be demonstrated to be sufficiently compacted. Some features such as swales are more adaptable to potential surface settlement.
Open space in floodplain zones	Design decisions should be done to take into consideration the likely high groundwater table and possible high flows and water levels. Features should also seek to not reduce the capacity of the floodplain and take into consideration the influence that a watercourse may have on a system. Facts such as siltation after a flood event should also be taken into account during the design phase.
Future adoption and maintenance	Local Planning Authority should ensure development proposals, through the use of planning conditions or planning obligations, have clear arrangements for ongoing maintenance over the development's lifetime.

For SuDS techniques that are designed to encourage infiltration, it is imperative that the water table is low enough and a site-specific infiltration test is conducted early on as part of the design of the development. Infiltration should be considered with caution within areas of possible subsidence or sinkholes. Where sites lie within or close to groundwater protection zones (GSPZs) or aquifers, further restrictions may be applicable and guidance should be sought from the LLFA.

12.4.3 Role of Local Planning Authority

Local planning bodies should:

- Promote the use of SUDS for the management of run off
- Ensure their policies and decisions on applications support and compliment the building regulations on sustainable rainwater drainage, giving priority to infiltration over first watercourses, then sewers
- Incorporate favourable policies within development plans
- Adopt policies for incorporating SUDS requirements into Local Development Documents
- Encourage developers to utilise SUDS wherever practicable, if necessary, through the use of appropriate planning conditions
- Develop joint strategies with sewerage undertakers and the Environment Agency to further encourage the use of SUDS

12.5 Reducing Flood Risk

The minimum acceptable standard of protection against flooding for new property within flood risk areas is 1% annual probability for fluvial flooding and a breach during a 0.5% annual probability tidal event, with allowance for climate change over the lifetime of the development.



The measures chosen will depend on the nature of the flood risk. Some of the more common measures include:

12.5.1 Reducing Flood Risk through Site Layout and Design

Flood risk should be considered at an early stage in deciding the layout and design of a site to provide an opportunity to reduce flood risk within the development. A number of the Nuneaton and Bedworth allocations cover all three Flood Zones.

The NPPF states that a sequential, risk-based approach should be applied to try to locate more vulnerable land use away from flood zones, to higher ground, while more flood-compatible development (e.g. vehicular parking, recreational space) can be located in higher risk areas. However, vehicular parking in floodplains should be based on the nature of parking, flood depths and hazard including evacuation procedures and flood warning.

Waterside areas, or areas along known flow routes, can act as Green Infrastructure, being used for recreation, amenity and environmental purposes, allowing the preservation of flow routes and flood storage, and at the same time providing valuable social and environmental benefits contributing to other sustainability objectives. Landscaping should ensure safe access to higher ground from these areas, and avoid the creation of isolated islands as water levels rise.

12.5.2 Modification of Ground Levels

Modifying ground levels to raise the land above the required flood level is an effective way of reducing flood risk to a particular site in circumstances where the land does not act as conveyance for flood waters. However, care must be taken at locations where raising ground levels could adversely affect existing communities and property.

In most areas of fluvial flood risk, raising land above the floodplain would reduce conveyance or flood storage in flood the floodplain and could adversely impact flood risk downstream or on neighbouring land.

Compensatory flood storage should be provided, and would normally be on a level for level, volume for volume basis on land that does not currently flood but is adjacent to the floodplain (in order for it to fill and drain). It should be in the vicinity of the site and within the red line of the planning application boundary (unless the site is strategically allocated).

Raising ground levels can also deflect flood flows, so analyses should be performed to demonstrate that there are no adverse effects on third party land or property.

Raising levels can also create areas where surface water might pond during significant rainfall events. Any proposals to raise ground levels should be tested to ensure that it would not cause increased ponding or build-up of surface runoff on third party land.

Any proposal for modification of ground levels will need to be assessed as part of a detailed flood risk assessment.

12.5.3 Raised Defences

Construction of raised floodwalls or embankments to protect new development is not a preferred option, as a residual risk of flooding will remain. Compensatory storage must be provided where raised defences remove storage from the floodplain.

Temporary or demountable defences are not acceptable flood protection for a new development unless flood risk is residual only.

12.5.4 Developer Contributions

In some cases, and following the application of the sequential test, it may be necessary for the developer to make a contribution to the improvement of flood defence provision that would benefit both proposed new development and the existing local community. Developer contributions can also be made to maintenance and provision of flood risk management assets, flood warning and the reduction of surface water flooding (i.e. SuDS).

Defra's Flood and Coastal Risk Management Grant in Aid (FCRMGiA)¹⁸ can be obtained by operating authorities to contribute towards the cost of a range of activities including flood risk

¹⁸ Principles for implementing flood and coastal resilience funding partnerships (Environment Agency, 2012) 2016s4010 NBBC SFRA Updated FINAL v1.0.doc



management schemes that help reduce the risk of flooding and coastal erosion. Some schemes are only partly funded by FCRMGiA and therefore any shortfall in funds will need to be found from elsewhere when using Resilience Partnership Funding, for example local levy funding, local businesses or other parties benefitting from the scheme.

For new development in locations without existing defences, or where the development is the only beneficiary, the full costs of appropriate risk management measures for the life of the assets proposed must be funded by the developer.

However, the provision of funding by a developer for the cost of the necessary standard of protection from flooding or coastal erosion does not mean the development is appropriate as other policy aims must also be met. Funding from developers should be explored prior to the granting of planning permission and in partnership with the local planning authority and the Environment Agency.

The appropriate route for the consideration of strategic measures to address flood risk issues is the Local Flood Risk Management Strategy (LFRMS) prepared by the Lead Local Flood Authority. The LFRMS should describe the priorities with respect to local flood risk management, the measures to be taken, the timing and how they will be funded. It will be preferable to be able to demonstrate that strategic provisions are in accordance with the LFRMS, can be afforded and have an appropriate priority.

The Environment Agency is committed to working in partnership with Developers to reduce flood risk. Where assets are in need of improvement or a scheme can be implemented to reduce flood risk, the EA request that Developers contact them to discuss potential solutions. The Partnerships and Strategic Overview Team who manage these partnerships can be contacted by calling **03708 506 506 (Mon-Fri 8am-6pm)**

12.5.5 Building Design

Internal areas of new development should be designed to be dry during the 1 in 1000-year flood

The raising of floor levels within a development avoids damage occurring to the interior, furnishings and electrics in times of flood. If it has been agreed with the Environment Agency that, in a particular instance, the raising of floor levels is acceptable, they should be raised to 600mm above the maximum water level caused by a 1 in 100-year (1% AEP) event plus climate change. This additional height that the floor level is raised to is referred to as the "freeboard".

Allocating the ground floor of a building for less vulnerable use is an effective way of raising living space above flood levels.

Putting a building on stilts is not considered an acceptable means of flood mitigation for new development. However, it may be allowed in special circumstances if it replaces an existing solid building, as it can improve flood flow routes. In these cases, attention should always be paid to safe access and egress and a legal agreement should be entered into to ensure the ground floor use is not changed.

12.5.6 Resistance and Resilience

There may be instances where flood risk remains to a development. For example, where the use is water compatible, where an existing building is being changed, where residual risk remains behind defences, or where floor levels have been raised but there is still a risk at the 0.1% annual probability. In these cases, (and for existing development in the floodplain), additional measures can be put in place to reduce damage in a flood and increase the speed of recovery. These measures should not be relied on as the only mitigation method.

Temporary Barriers

Temporary barriers consist of moveable flood defences which can be fitted into doorways and/or windows. The permanent fixings required to install these temporary defences should be discrete and keep architectural impact to a minimum. On a smaller scale temporary snap on covers for airbricks and air vents can also be fitted to prevent the entrance of flood water.

Permanent barriers

Permanent barriers can include built up doorsteps, rendered brick walls and toughened glass barriers



Wet-proofing

Interior design to reduce damage caused by flooding, for example:

- Electrical circuitry installed at a higher level with power cables being carried down from the ceiling rather than up from the floor level
- Water-resistant materials for floors, walls and fixtures
- Non-return valves to prevent waste water from being forced up bathrooms, kitchens or lavatories
- If redeveloping existing basements for non-residential purposes, new electrical circuitry installed at a higher level with power cables being carried down from the ceiling rather than up from the floor level to minimise damage if the development floods

Resilience measures will be specific to the nature of flood risk, and as such will be informed and determined by the FRA.

Community Resilience Measures

These include demountable defences that can be deployed by local communities to reduce the risk of water ingress to a number of properties. The methods require the deployment of inflatable (usually with water) or temporary quick assembly barriers in conjunction with pumps to collect water that seeps through the systems during a flood.

12.6 Managing Flood Risk from other Sources

12.6.1 Surface water and sewer flooding

Where new development is in an area where the public sewerage network does not currently have sufficient spare capacity to accept additional development flows it is recommended that the developer discusses such issues with Severn Trent Water at the earliest possible stage. The development should improve the drainage infrastructure to reduce flood risk on site. It is important however that a drainage impact assessment shows that this will not increase flood risk elsewhere, and the drainage requirements regarding runoff rates and SUDS for new development are met.

If residual surface water flood risk remains, the likely flow routes and depths across the site should be modelled. The site should be designed so that these flow routes are preserved and building design should provide resilience against this residual risk.

When redeveloping existing buildings, the installation of some permanent or temporary flood-proofing and resilience measures could prevent against both surface water and sewer flooding. Non-return valves prevent water entering the property from drains and sewers. Non-return valves can be installed within gravity sewers or drains, within the property's private sewer upstream of the public sewerage system. These need to be carefully installed and must be regularly maintained. Additionally, manhole covers within the property's grounds could be sealed to prevent surcharging.

12.6.2 Groundwater

Groundwater flooding has a very different flood mechanism to any other and for this reason many conventional flood defence and mitigation methods are not suitable. The only way to fully reduce flood risk would be through building design, ensuring floor levels are raised above the water levels caused by a 1% annual probability fluvial / 0.5% annual probability tidal plus climate change event. Site design would also need to preserve any flow routes followed by the groundwater overland to ensure flood risk is not increased downstream.

Infiltration SuDS can cause increased groundwater levels and subsequently may increase flood risk on or off of the site. Developers should provide evidence and ensure that this will not be a significant risk.

When redeveloping existing buildings, it may be acceptable to install pumps in basements as a resilience measure. However, for new development this is unlikely to be considered an acceptable solution.



12.7 Making Development Sites Safe

12.7.1 Safe Access and Egress

The developer must ensure that safe access and egress is provided to an appropriate level for the type of development. This may involve raising access routes to a suitable level. More vulnerable development such as residential development should have safe access and egress with routes remaining 'operational' during flooding.

As part of the FRA, the developer should review the acceptability of the proposed access in consultation with the Environment Agency.

12.7.2 Flood Warning and Evacuation

Emergency/evacuation and rescue plans should be in place for all highly vulnerable and major development within the 1 in 1,000-year floodplain. Those developments which house vulnerable people (i.e. care homes and schools) will require more detailed plans. Other major development may also consider this as it is beneficial from a public safety perspective as well as a socioeconomic point of view. The responsibility for approving these plans lies with the emergency planners and emergency services. Advice should be sought from WCC's Emergency Planning team when producing an emergency/evacuation plan for developments as part of an FRA. Detailed emergency/evacuation plans for developments should undertake consultation with not only WCC's emergency planning team but also the emergency services so they know what is expected of them in the event of an emergency. Table 6-1 can assist those responsible for ensuring whether or not the emergency services can undertake evacuation and rescue.

Areas where no flood warning exists may find it difficult to demonstrate that their development is safe i.e. a car park in Flood Zone 3.

Flood warnings supplied by the Environment Agency's Floodline Warnings Direct service can be provided to homes and businesses within Flood Zones 2 and 3, although the service is not available everywhere. Developers should encourage those owning or occupying developments, where flood warnings can be provided, to sign up to receive them. This applies even if the development is defended to a high standard.

12.8 Making Space for Water

The NPPF sets out a clear policy aim in Flood Zone 3 to create space for flooding by restoring functional floodplain. As part of this Level 2 SFRA, GI Zones identified in the 2009 Green Infrastructure Plan relevant to flood risk have been identified.

All new development close to rivers should consider the opportunity presented to improve and enhance the river environment. Developments should look at opportunities for river restoration and enhancement as part of the development. Options include backwater creation, de-silting, inchannel habitat enhancement and removal of structures. When designed properly, such measures can have benefits such as reducing the costs of maintaining hard engineering structures, reducing flood risk, improving water quality and increasing biodiversity. Social benefits are also gained by increasing green space and access to the river.

Consideration for making space for water should also be applied to surface water generated by impermeable surfaces. All new developments should aim to incorporate SuDS to minimise the amount of surface water that is generated. Through a sequential design, known areas of flood risk from surface water can be set aside as open space to ensure flow routes are not blocked, preventing water from building up to potentially dangerous depths. The provision of SuDS also allows water related features to become part of the landscape, offering improved aesthetics to a development and removing the need for underground storage or culverting.

The point of making space for water is reinforced by the Trent CFMP has allocated a Policy 4 to the policy unit containing Nuneaton and Bedworth. This requires further action to sustain the current level of flood risk into the future. Identification of open spaces and potential storage facilities can be used by the local authorities to set future land use and flood management policies to protect those areas in wide, open spaces in Flood Zone 3a where development should be avoided to reduce overall flood risk. An assessment of Green Infrastructure areas is provided in Section 11.2.



12.8.1 Opportunities for River Restoration and Enhancement

All new development close to rivers should consider the opportunity presented to improve and enhance the river environment. Developments should look at opportunities for river restoration and enhancement as part of the development. Options include backwater creation, de-silting, inchannel habitat enhancement and removal of structures. When designed properly, such measures can have benefits such as reducing the costs of maintaining hard engineering structures, reducing flood risk, improving water quality and increasing biodiversity. Social benefits are also gained by increasing green space and access to the river.

12.8.2 Buffer Strips

As a minimum, developers should set back development eight metres from the landward toe of fluvial defences or top of bank where defences do not exist. This provides a buffer strip to 'make space for water', allow additional capacity to accommodate climate change and ensure access to defences is maintained for maintenance purposes.

For watercourses classed as 'Main River' a minimum eight metre easement from the top of bank is recommended for maintenance purposes to avoid disturbing riverbanks, benefiting ecology and having to construct engineered riverbank protection. Building adjacent to riverbanks can also cause problems to the structural integrity of the riverbanks and the building, making future maintenance of the river much more difficult.

12.8.3 Drainage Capacity

The capacity of internal drainage infrastructure is often limited and is at or near capacity under existing conditions. Development that leads to increased peak runoff within the drainage catchments may lead to infrastructure capacity being exceeded, with the potential for increased flood risk. Development locations should be assessed to ensure capacity exists within both the on and off site network.



13 Summary and recommendations

13.1 Summary

- The Level 2 SFRA has considered fluvial, surface water and canal flood risk in the Nuneaton and Bedworth Borough
- Flood risk has been assessed in detail on all proposed sites, including residual risk.
- The latest flood zone maps have been provided, with and without climate change, to provide advice on the fluvial flood risk.
- The Flood Map for Surface Water is provided, indicating the likelihood of surface water flooding in the Nuneaton and Bedworth Borough.
- Surface water flooding is a risk in many of the areas. Advice has been provided regarding suitable SUDS options.
- Critical Drainage Areas have been identified and recommendations made for Surface Water Management Plans. Green Infrastructure within the Borough has also been assessed.
- Guidance for the requirements for a site specific Flood Risk Assessment for the sites
 where a detailed assessment of risk was undertaken is provided (Section 8.3), as well as
 general guidance on flood risk assessment for any development proposals within the
 Nuneaton and Bedworth Borough (Section 12).

It is important to recognise that the SFRA has been developed using the best available information at the time of writing. This relates both to the current risk of flooding from rivers, and the potential impacts of future climate change. The Environment Agency regularly reviews their flood risk mapping, and it is important that they are approached to determine whether updated (more accurate) information is available prior to commencing a detailed Flood Risk Assessment.

13.2 Recommendations

- It is recommended that the mapping produced for the Level 2 SFRA is used in preference to the Level 1 SFRA when identifying flood risk within the Nuneaton and Bedworth Borough.
- It is recommended that developers refer to the FRA recommendations provided in the proposed development site summary tables in Section 8.3 as well as the general guidance on flood risk assessment in Section 12.

The key requirements for future development are summarised below:

- All sites within Zones 2 and 3 will require a detailed Flood Risk Assessment in accordance with NPPF, making reference to Sections 8.3 and 12, and associated maps of this report. Consultation with the Environment Agency is strongly recommended at an early stage in the FRA process.
- The layout of buildings and access routes should adopt a sequential approach, steering buildings (and hence people) towards areas of lowest risk within the boundaries of the site. This will also ensure that the risk of flooding is not worsened by, for example, blocked flood flow routes.
- The FRA requirements defined in Section 12 of this Level 2 SFRA must be considered for all future development brought forward.
- Investigation of further flood defence measures within the Borough is recommended as part of the Local Flood Risk Management Strategy. Suggested measures for investigation include storage or wetland areas upstream on the Wem or Bar Pool Brooks.
- Any development adjacent to the canals should take account of residual risk from breach
 or failure and it is recommended the development incorporates a buffer zone next to the
 canal to allow access for maintenance and repair, should it be required.
- Any development downstream of Seeswood Pool, shown to be at risk on the EA's reservoir flood map, should take account of this residual risk and consider using the areas of the sites potentially affected by reservoir failure as public open space.



- Where critical structures/features have been identified it is recommended the council
 investigate ownership of these structures/features, and undertake further assessment
 where required, to determine whether designation of the structure/feature is needed.
- Nuneaton and Bedworth Borough Council, the Environment Agency, Severn Trent Water and Warwickshire County Council should work closely together, using the possible Critical Drainage Area outputs from the SFRA as a starting point, to identify any requirement for, potential locations of, and priorities for SWMPs. They should identify particular hotspots where surface water solutions can be identified or more detailed modelling is needed.
- The evidence base provided in the Level 2 SFRA should be used to enhance the Nuneaton and Bedworth Green Infrastructure Plan¹⁹. River corridors identified as functional floodplains are an excellent linkage of GI and can provide storage during a flood event. Areas identified within the urban environment or upstream of a critical surface water flood area should be incorporated into council GI strategies. Opening up land to create flow paths or flood storage areas can help protect current and future property.
- The Level SFRA is a living document and should be periodically updated when new information on flood risk, flood warning or new planning guidance or legislation becomes available.

13.3 Use of SFRA Data

Whilst all data used in the preparation of this SFRA has been supplied to the LPA (including reports, mapping, GIS and modelled data) there is a need to maintain controls over the data and how it is applied and modified. It is anticipated that the SFRA and associated maps will be published on the Council's website as PDFs. As the central source of SFRA data, these maps will be available to download.

The LPA will be able to use the modelled output (depths, hazards and outlines) for internal use. The use of this information must consider the context within which it was produced. The use of this data will fall under the license agreement between the LPA and the Environment Agency as it has been produced using Environment Agency data. It should be remembered that the modelling undertaken for the SFRA is of a strategic nature and more detailed FRAs should seek to refine the understanding of flood risk from all sources to any particular site.

SFRA data should not be passed on to third parties outside of the LPA. Any third party wishing to use existing Environment Agency flood risk datasets should contact External Relations in the Environment Agency Midlands Region.

¹⁹ Nuneaton and Bedworth Green Infrastructure Plan: Final Report (Nuneaton and Bedworth Borough Council, 2009) 2016s4010 NBBC SFRA Updated FINAL v1.0.doc



Appendices



A Level 1 SFRA Supplement

A.1 Introduction

This supplement advises where new information in the Level 2 SFRA should be used in preference to the information contained in the published Level 1 SFRA. This aims to avoid any potential ambiguity of information presented during consultations and inquiries and used by those parties seeking to implement allocated development during the plan period. The following sections summarise the chapters of the Level 1 SFRA where information in the Level 2 SFRA should take preference.

A.2 Planning Context

- Planning Policy Statements (PPS) and Planning Policy Guidance (PPG) have been replaced by the National Planning Policy Framework and accompanying Technical Guidance.
- Regional Spatial Strategies will be abolished under the Localism Act.

A.3 Flood Risk in the Study Area

Historic Flooding

 In addition to the historic flood information in the Level 1 SFRA, an additional event in 2008 has since been recorded.

A.4 Strategic Flood Risk Mapping

The flood maps provided for the Level 2 SFRA should take preference over the maps used for the Level 1 SFRA. The Level 2 SFRA maps have been created using the current, best available, data, including additional modelling undertaken as part of the SFRA.

A.5 Flood Warning Systems and Flood Risk Management Measures

- Asset condition and residual risk have been assessed as part of the Level 2 SFRA.
- Additional "critical structures" have been identified as part of the SFRA.
- Details of the Environment Agency's Flood Warning service in the Level 2 SFRA should be used in preference to those in the Level 1. In November 2010, the EA made changes to their Flood Warning service aimed to make the service easier to understand and help the public respond to a flood. This included changes to their flood warning codes and updating the warning messages. Flood Alert replaced the Flood Watch.

A.6 Flood Risk Management Policy Considerations

 Many of the policies outlined in this section of the Level 1 SFRA are still applicable, although reference to Planning Policy Statement 25 (PPS25) should be replaced with National Planning Policy Framework.

A.7 Guidance on Application of the Sequential Test

 The Level 2 SFRA sets out a comprehensive overview of the Sequential and Exception Tests and how they should be applied based on the National Planning Policy Framework. It sets out what development is appropriate and where. The Level 1 SFRA guidance was based on PPS25 and therefore preference should be given to the Level 2 SFRA which incorporates changes to the Exception Test outlined in the NPPF.

A.8 Guidance for Developers

 Full and comprehensive guidance for developers is provided in the Level 2 SFRA and should be used in preference to the Level 1 SFRA. The Level 2 also provides site specific recommendations for developers for the allocation sites proposed for the Borough Plan.



A.9 Guidance for the Application of Sustainable Urban Drainage Systems

• Guidance for the application of SUDS is provided in the Level 2 SFRA and should be used in preference to the Level 1 SFRA. The Level 2 also provides broad scale assessments and site specific recommendations for the allocation sites proposed for the Borough Plan.





B Flood Zone Mapping





C Climate Change Mapping





D Detailed site summary tables





E Canal Inundation Mapping





F Surface Water Mapping





Offices at

Coleshill

Doncaster

Edinburgh

Haywards Heath

Limerick

Newcastle upon Tyne

Newport

Saltaire

Skipton

Tadcaster

Thirsk

Wallingford

Warrington

Registered Office South Barn Broughton Hall SKIPTON North Yorkshire BD23 3AE

t:+44(0)1756 799919 e:info@jbaconsulting.com

Jeremy Benn Associates Ltd Registered in England 3246693





