

Nuneaton and Bedworth Borough Council Strategic Flood Risk Assessment - Level 2

Appendix D: Depth, Velocity and Hazard Mapping

November 2012

Nuneaton and Bedworth Borough Council Town Hall Coton Road NUNEATON Warwickshire CV11 5AA



This page is intentionally left blank



D Depth, Velocity and Hazard Mapping

Depth, velocity and hazard mapping is only available at the following proposed development sites:

- AR/13/08h, AR/13/08i, PO4, PDA5c
- PDA1, PDA10
- PDA2a, PDA2b, PDA2c, PDA2d
- PDA4
- PDA6

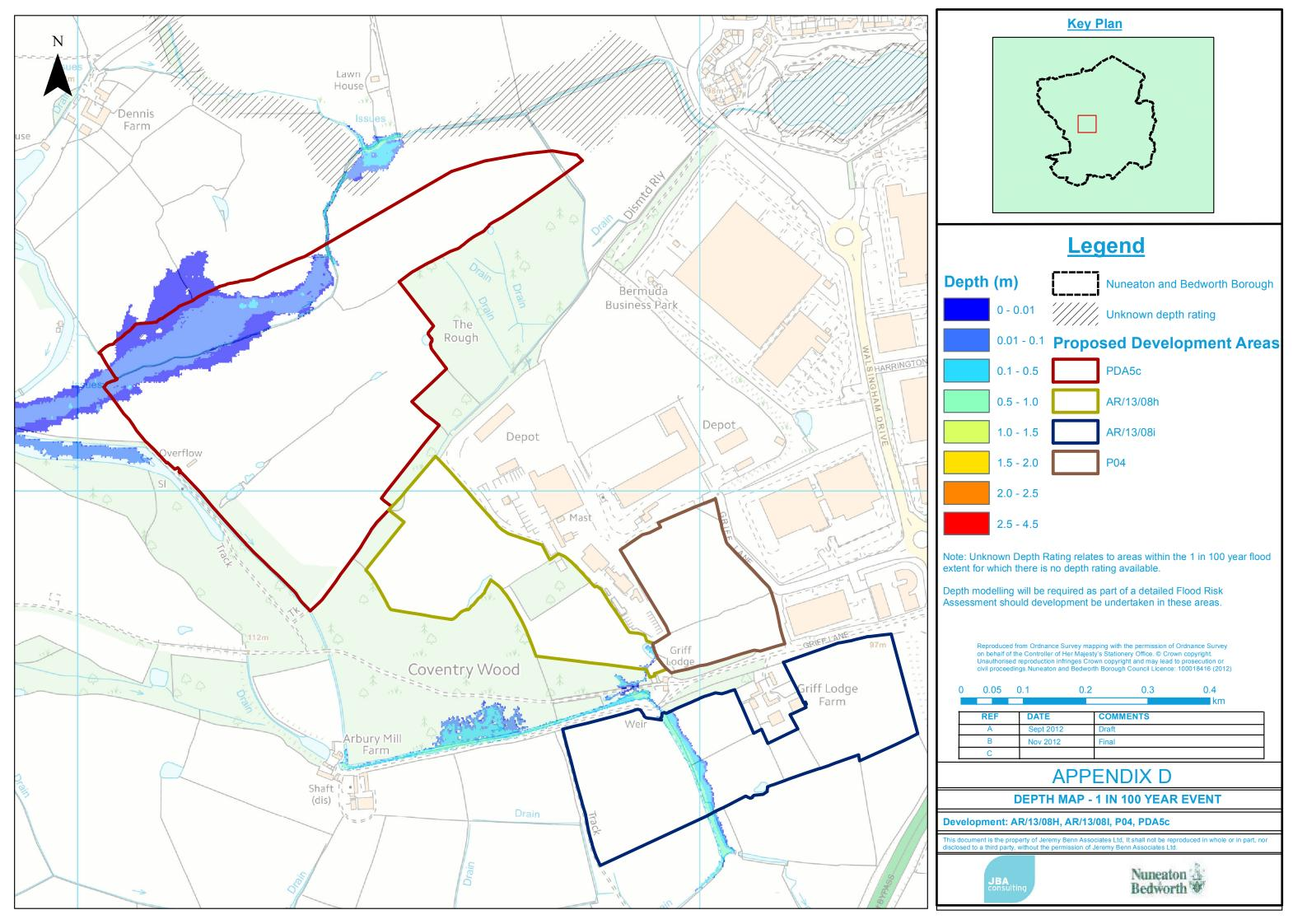
The remaining proposed development sites either are at no risk of flooding, or the flood zones for these sites were based upon Environment Agency Flood Zone Maps for which no depth, velocity or hazard mapping was available.

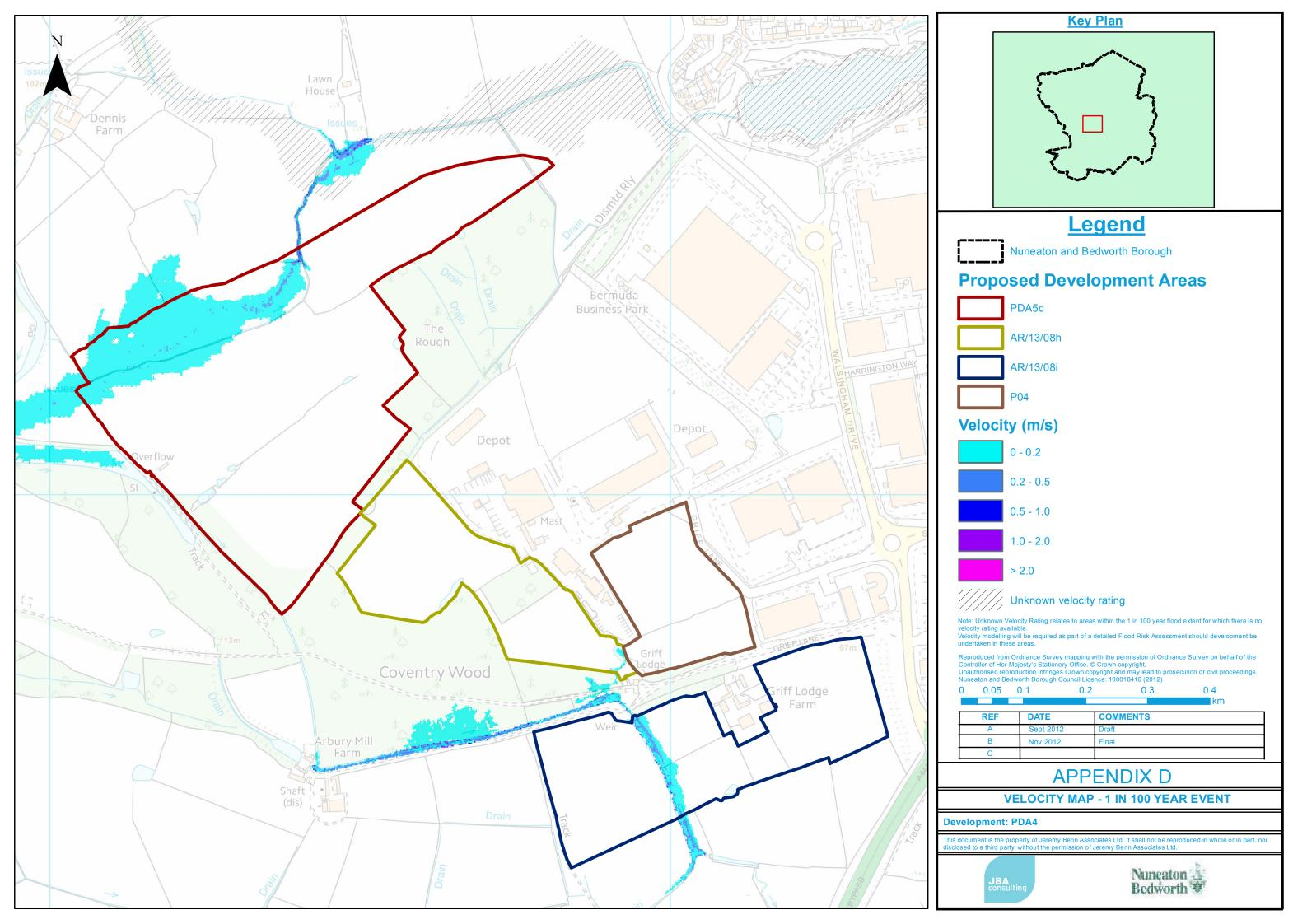


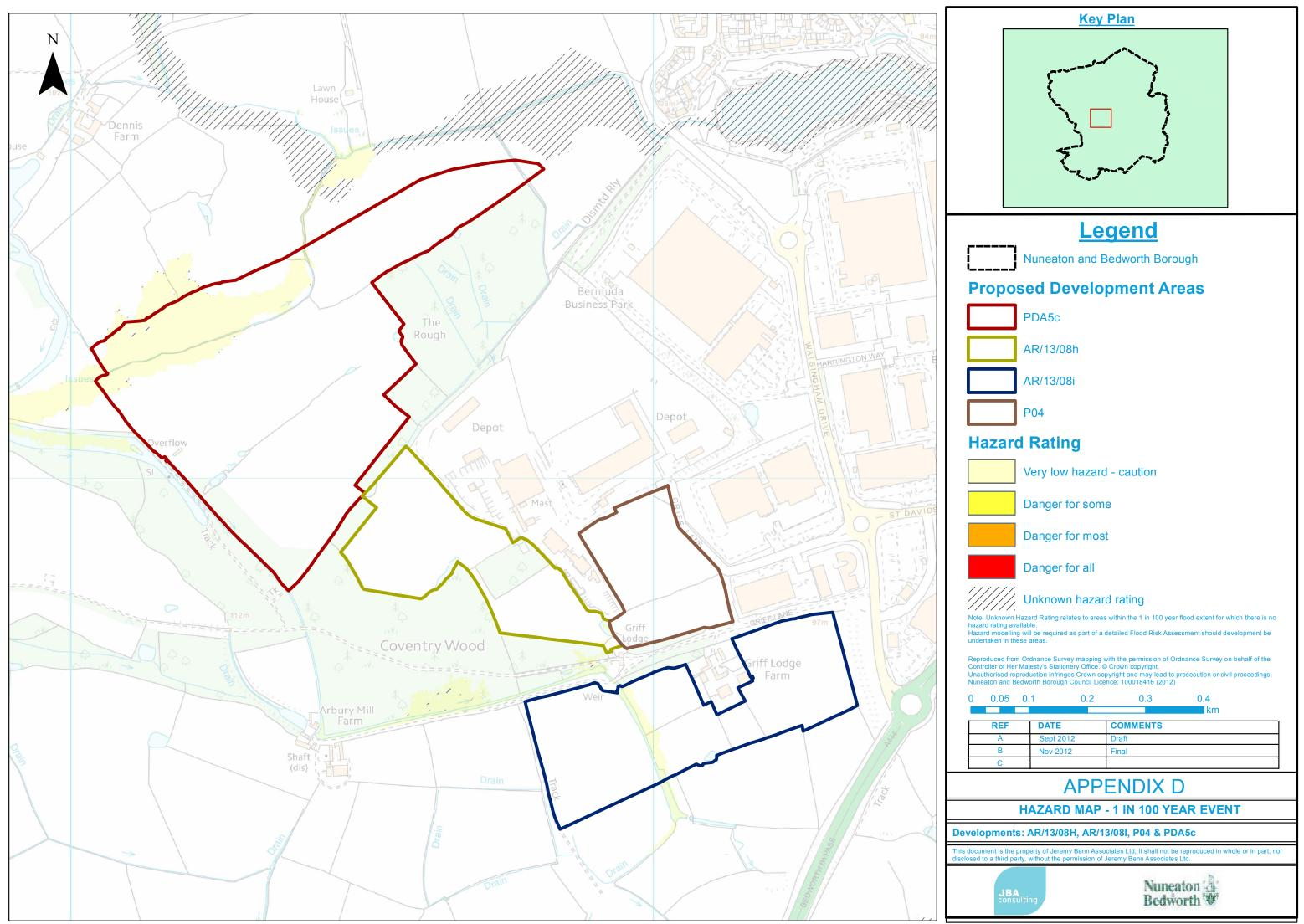


D.1 AR1308H, AR1308I, P04 & PDA5c





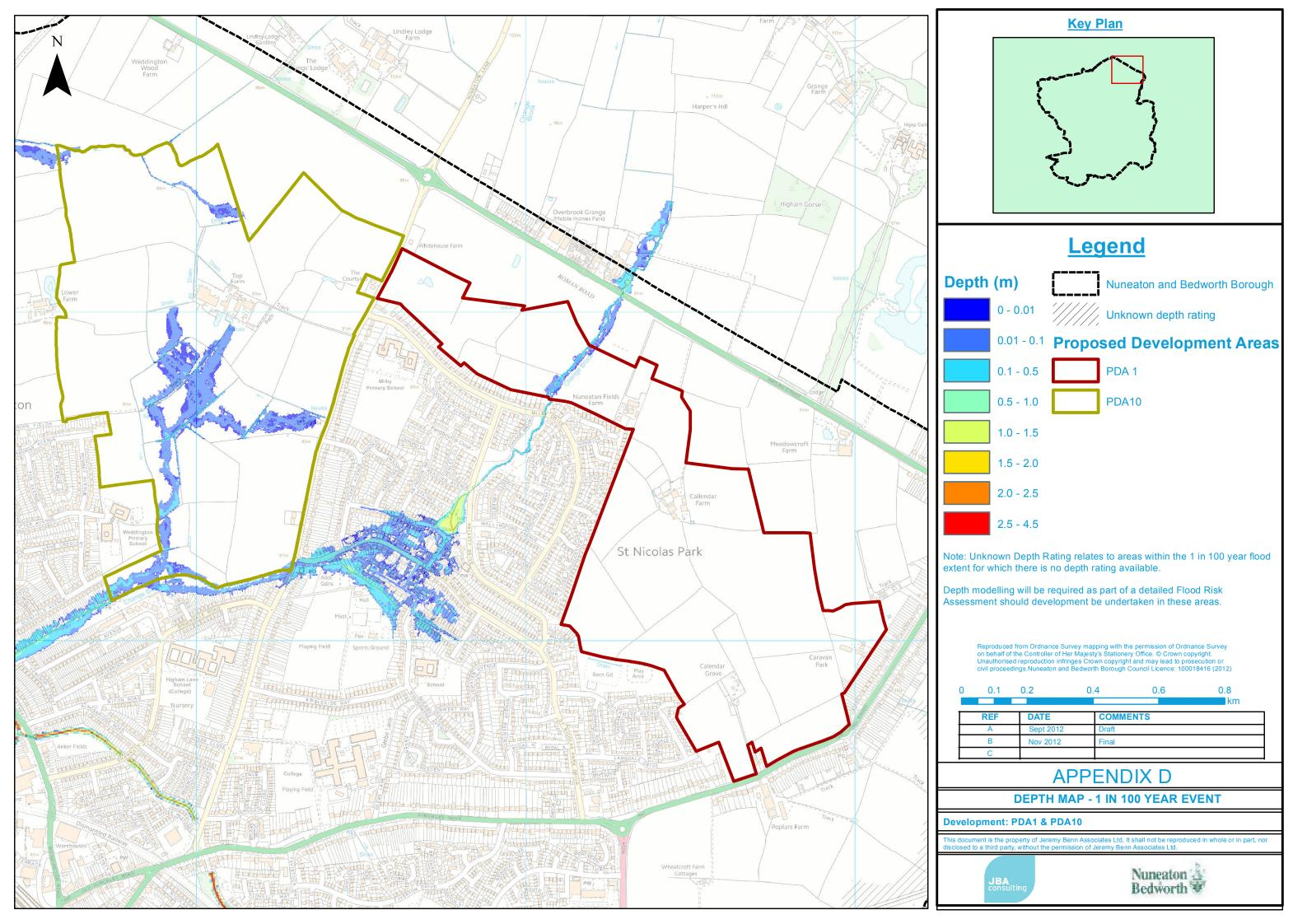


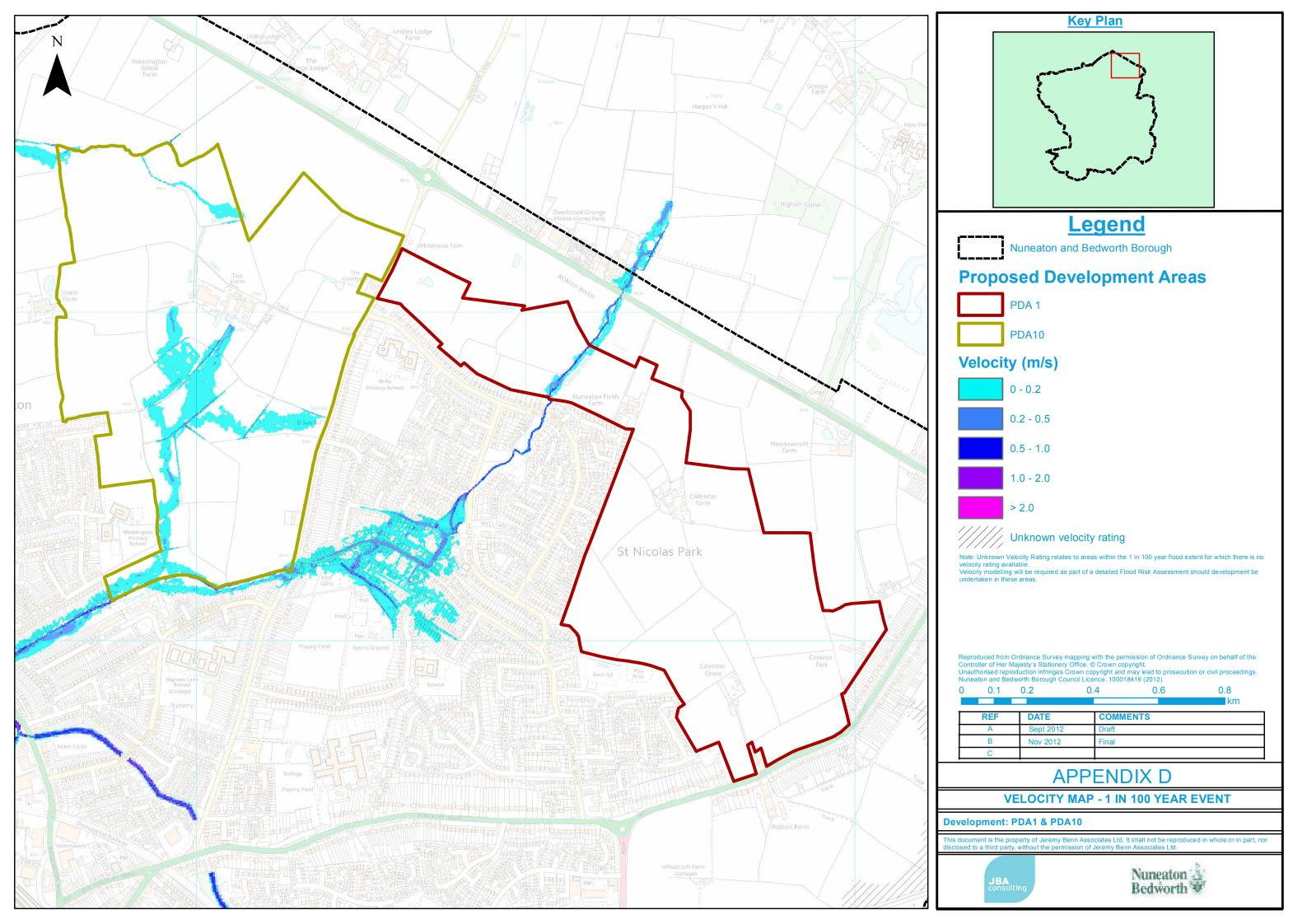


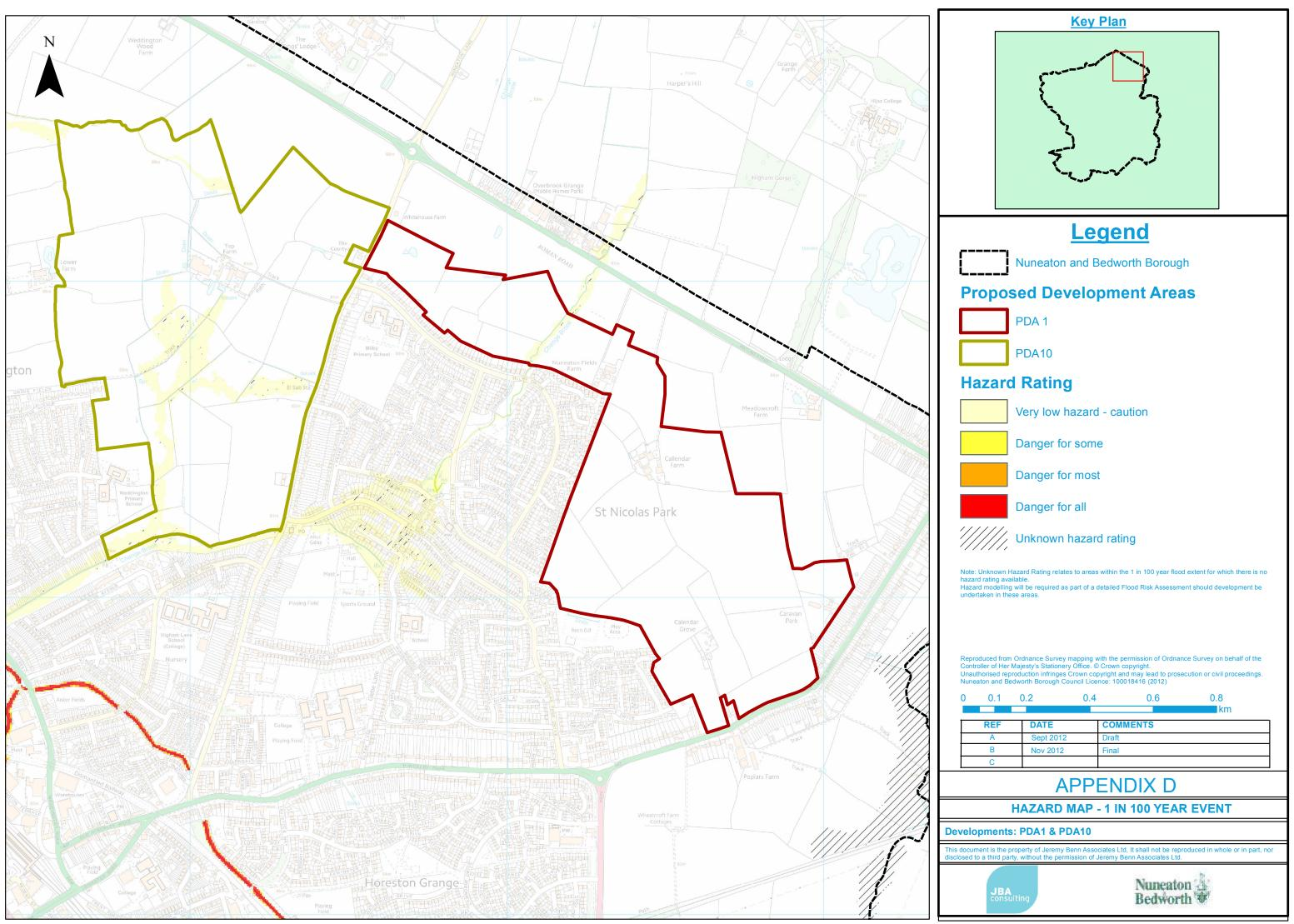


D.2 PDA1 & PDA10





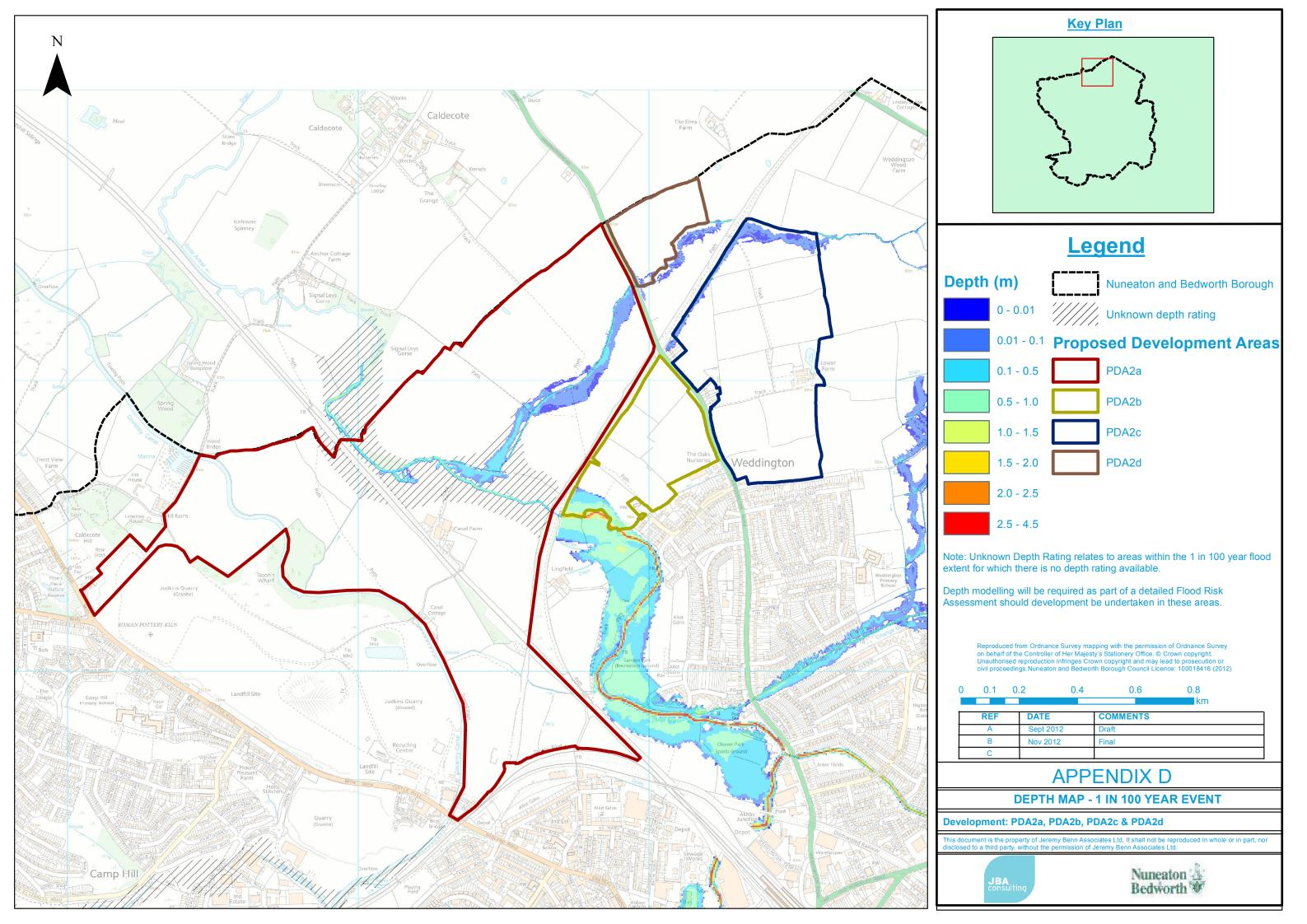


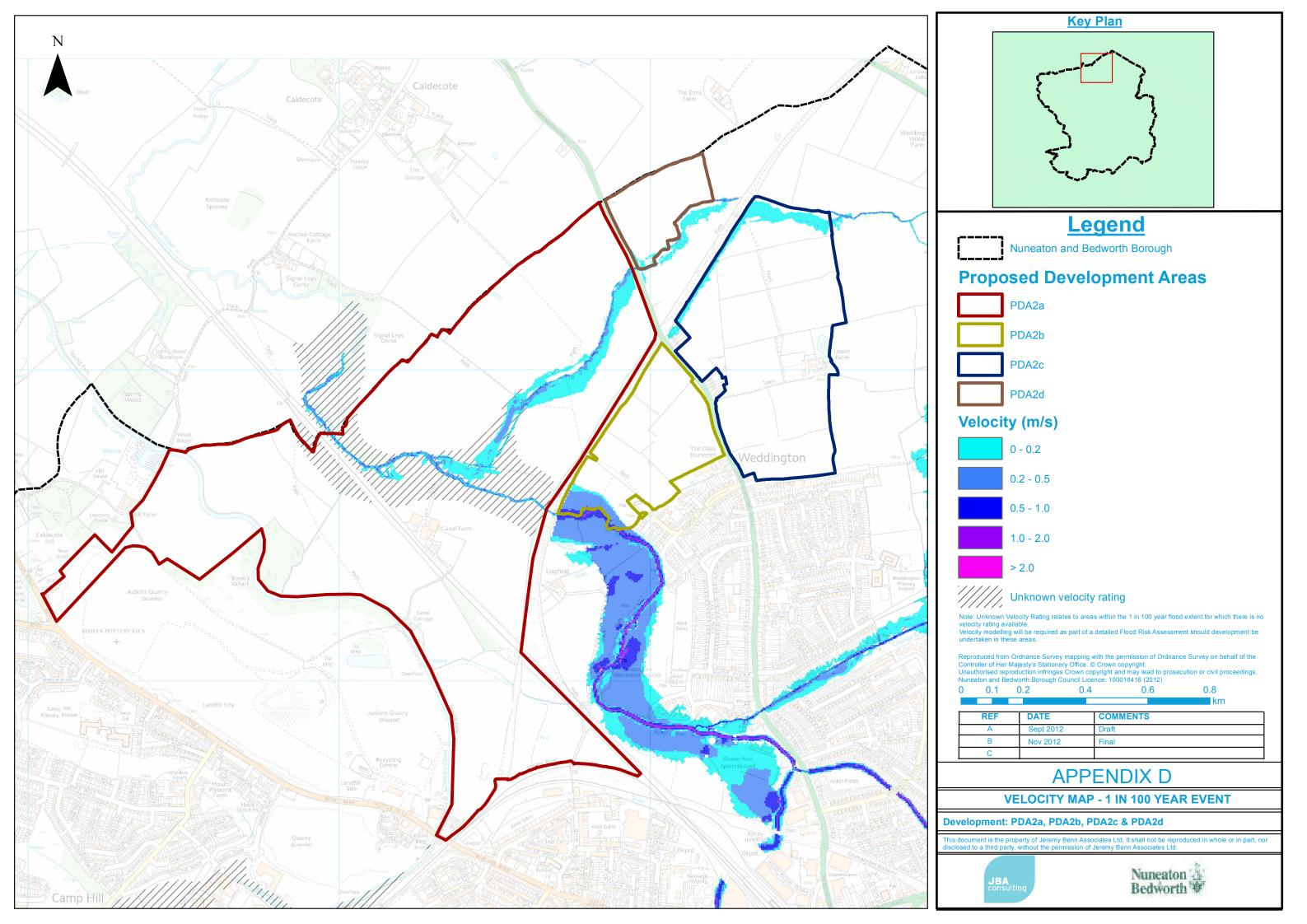


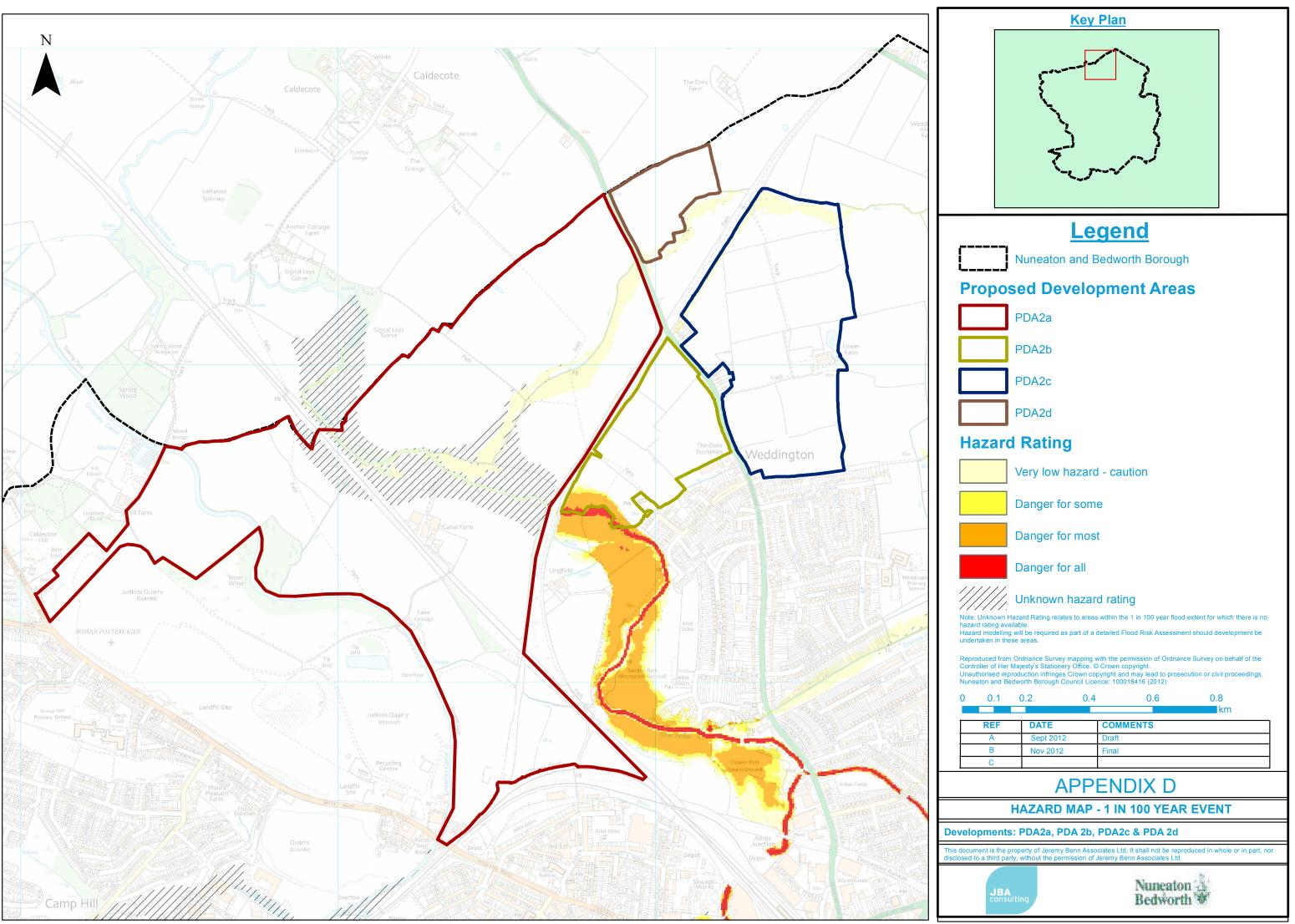


D.3 PDA2a, PDa2b, PDa2c, PDA2d





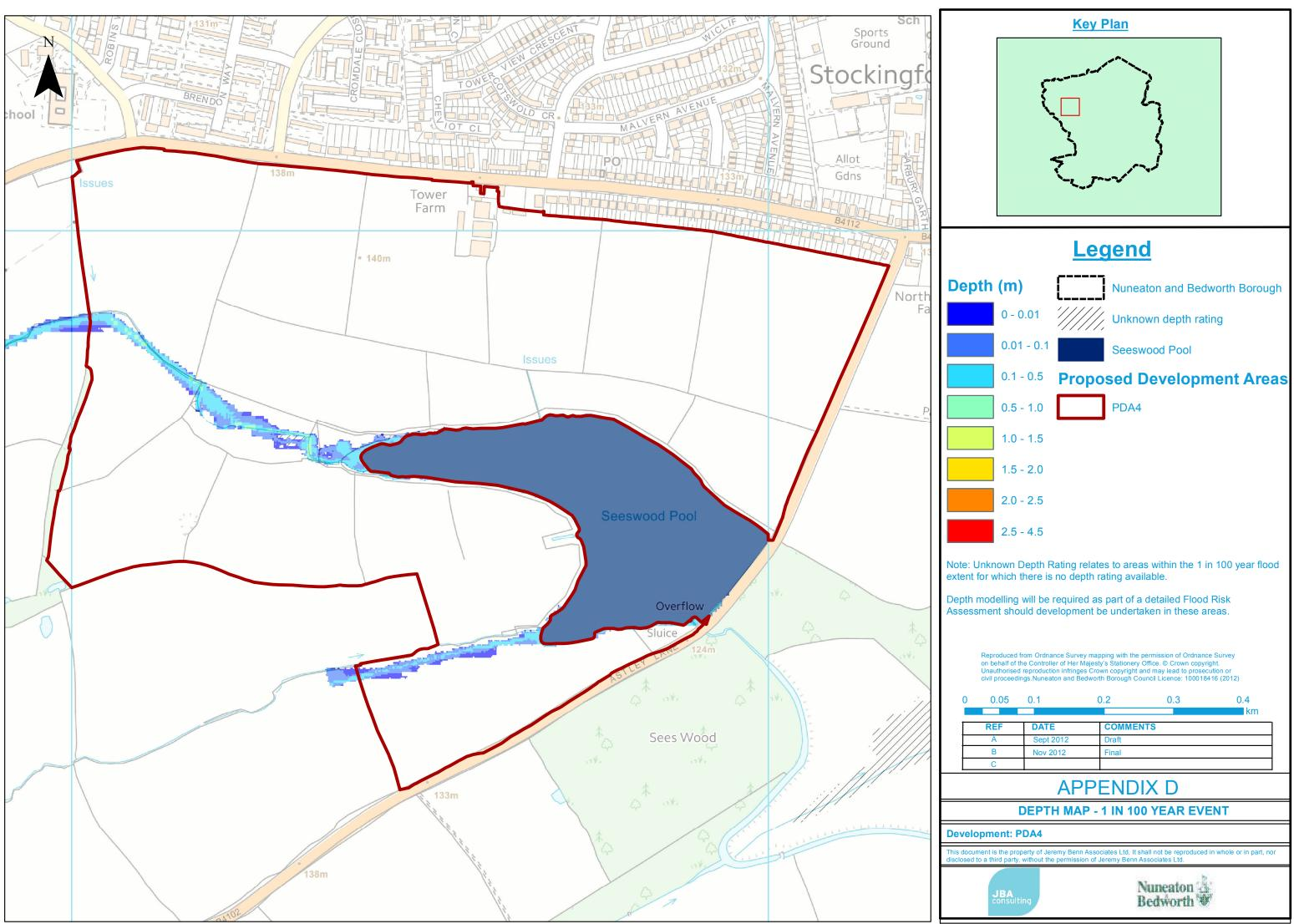


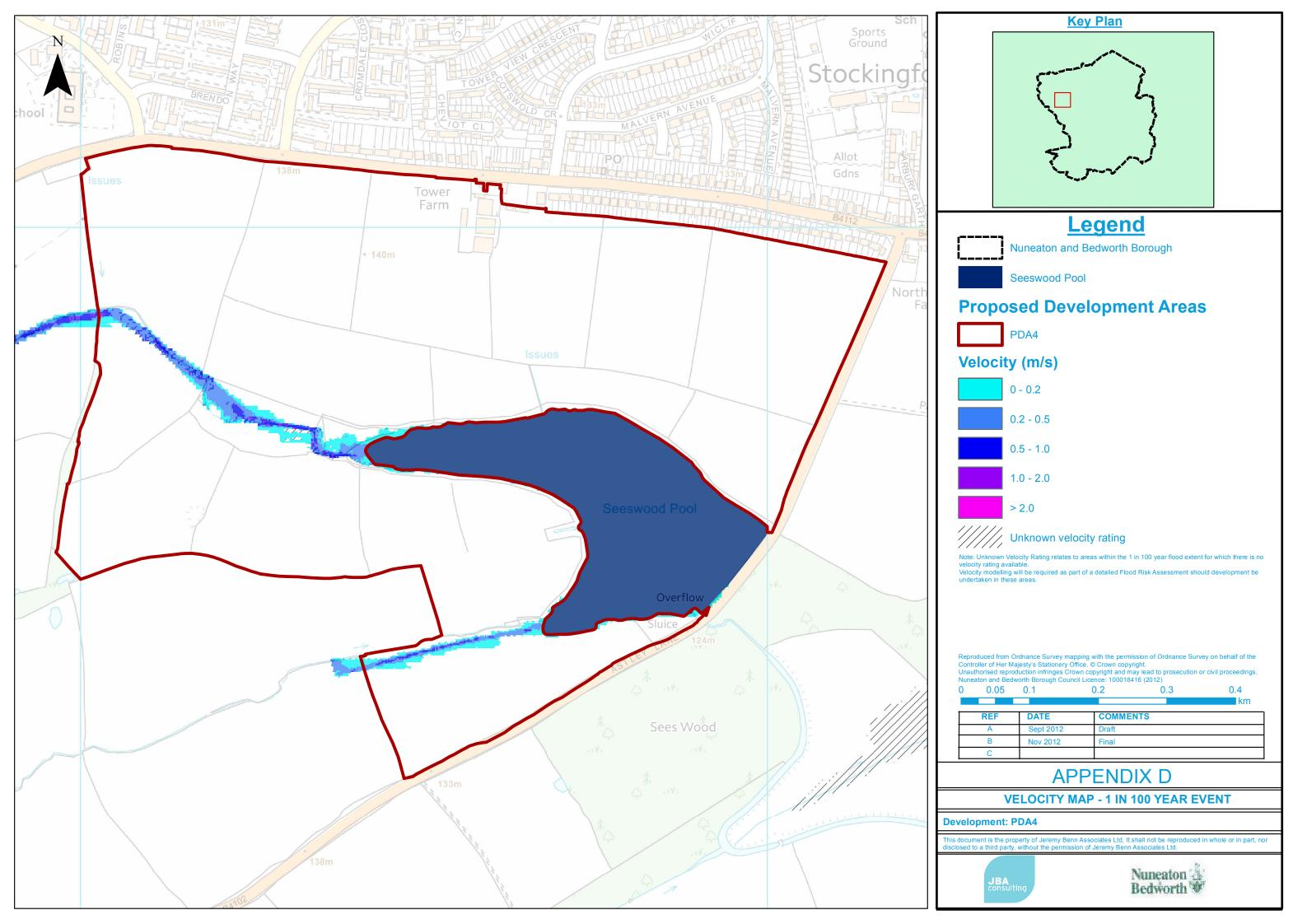


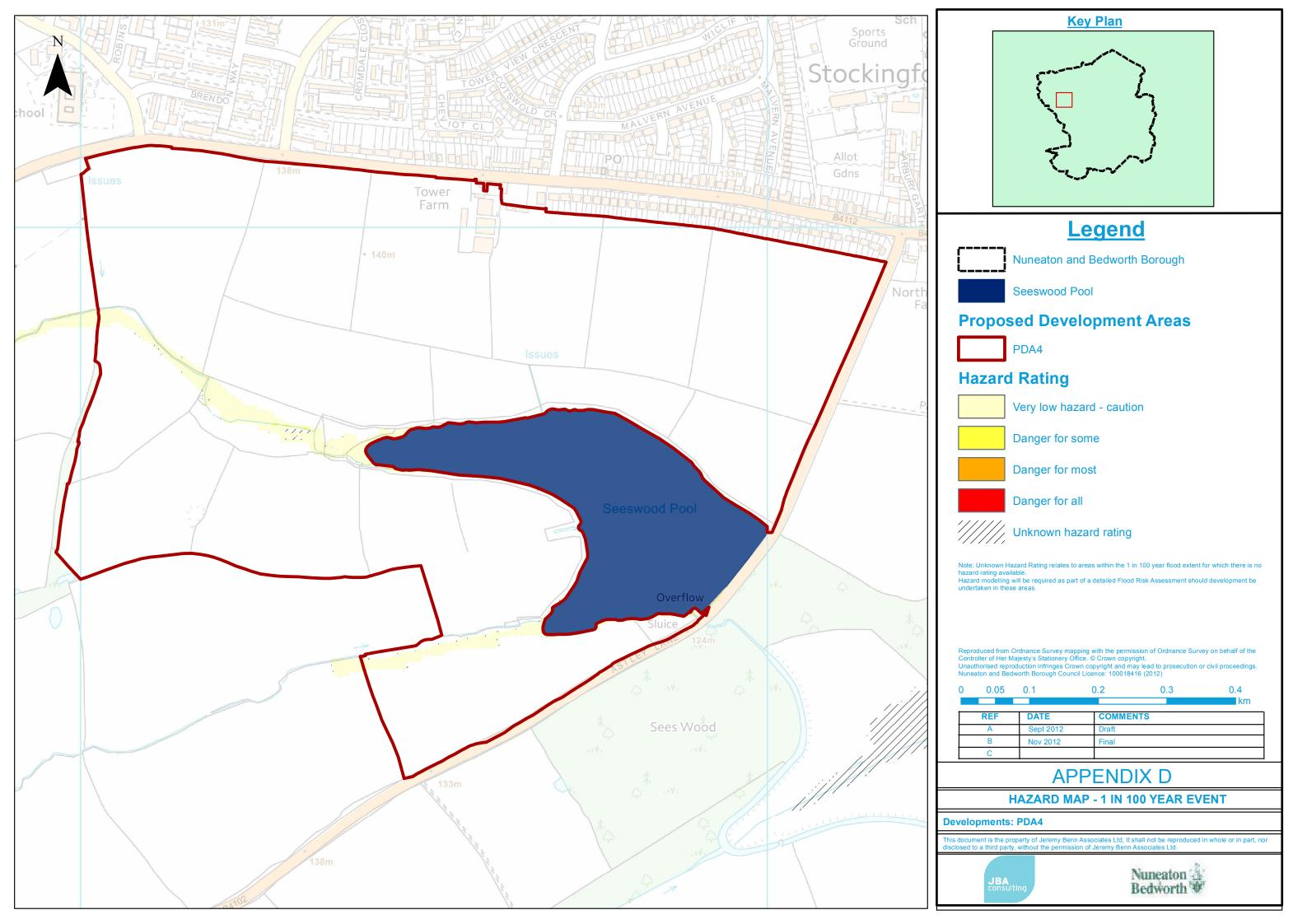
JBA consulting

D.4 PDA4





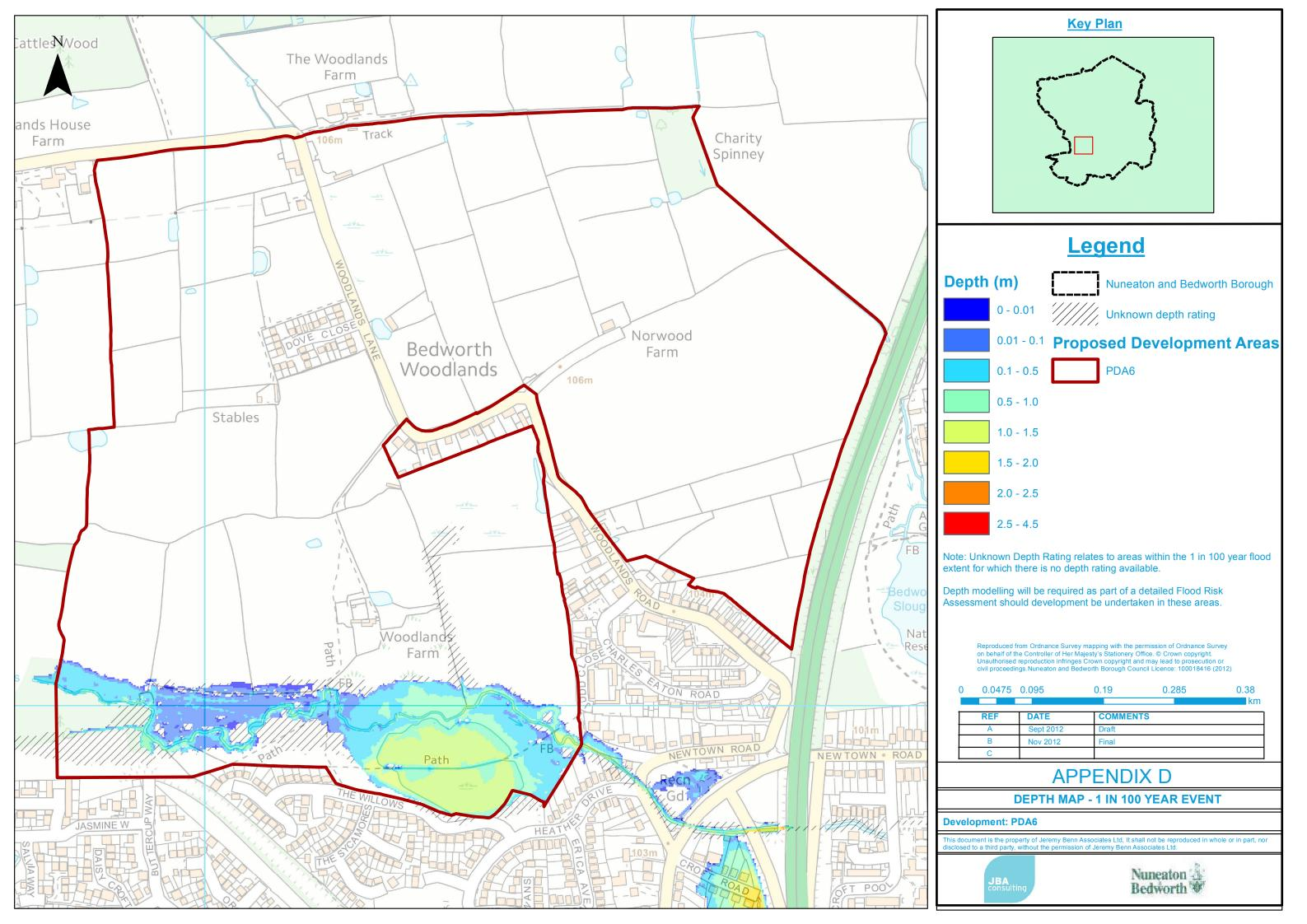


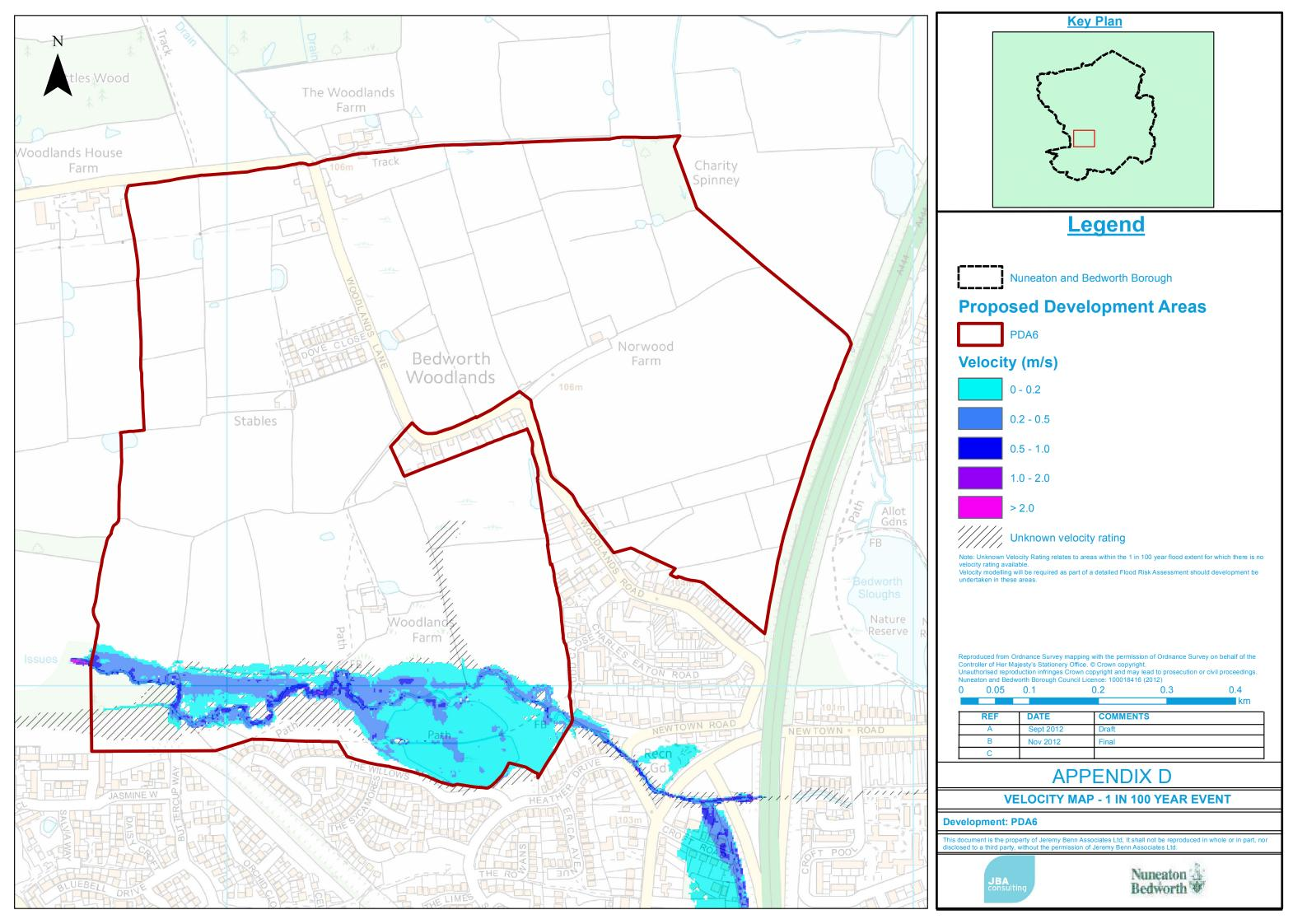


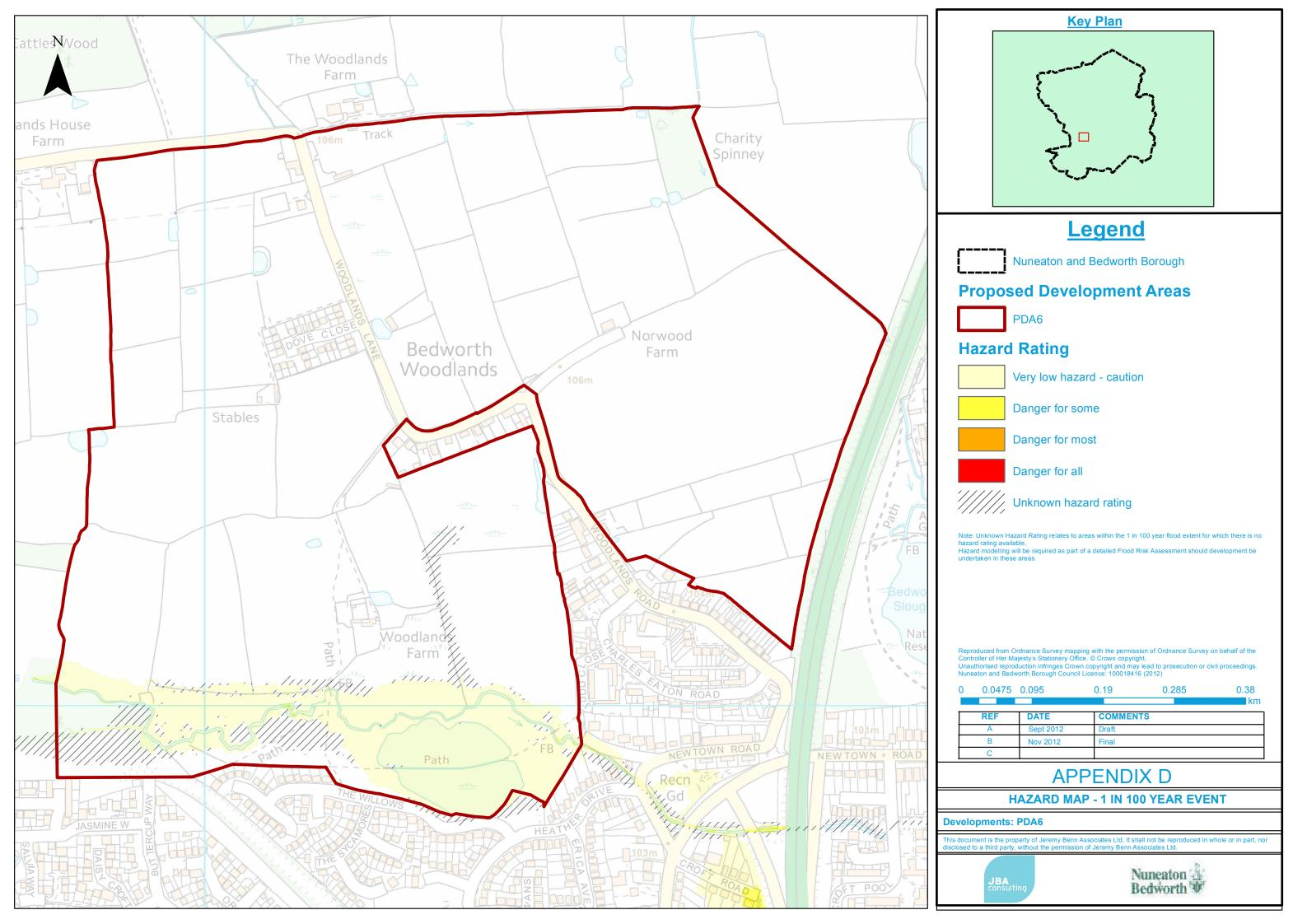
JBA consulting

D.5 PDA6











Offices at

Atherstone

Doncaster

Edinburgh

Haywards Heath

Limerick

Newcastle upon Tyne

Newport

Saltaire

Skipton

Tadcaster

Thirsk

Wallingford

Warrington

Registered Office South Barn Broughton Hall SKIPTON North Yorkshire BD23 3AE

t:+44(0)1756 799919 e:info@jbaconsulting.com

Jeremy Benn Associates Ltd Registered in England 3246693







Visit our website www.jbaconsulting.com