

Nuneaton and Bedworth Borough Council Strategic Flood Risk Assessment - Level 2

Appendix C: Climate Change Mapping

NBBC_IND23 to NBBC_IND32

November 2012

Nuneaton and Bedworth Borough Council Town Hall Coton Road NUNEATON Warwickshire CV11 5AA

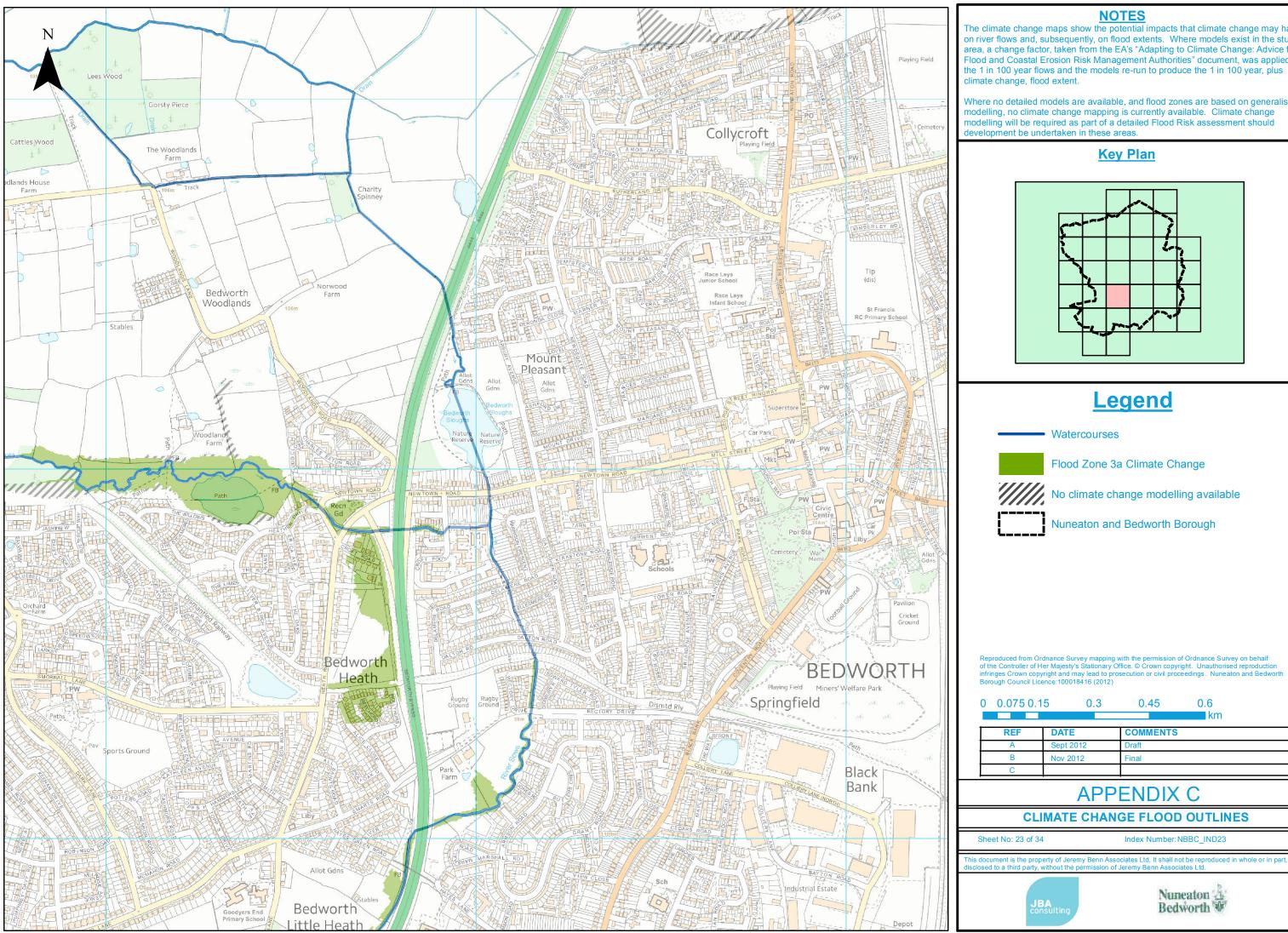


This page is intentionally left blank



C Climate Change Mapping





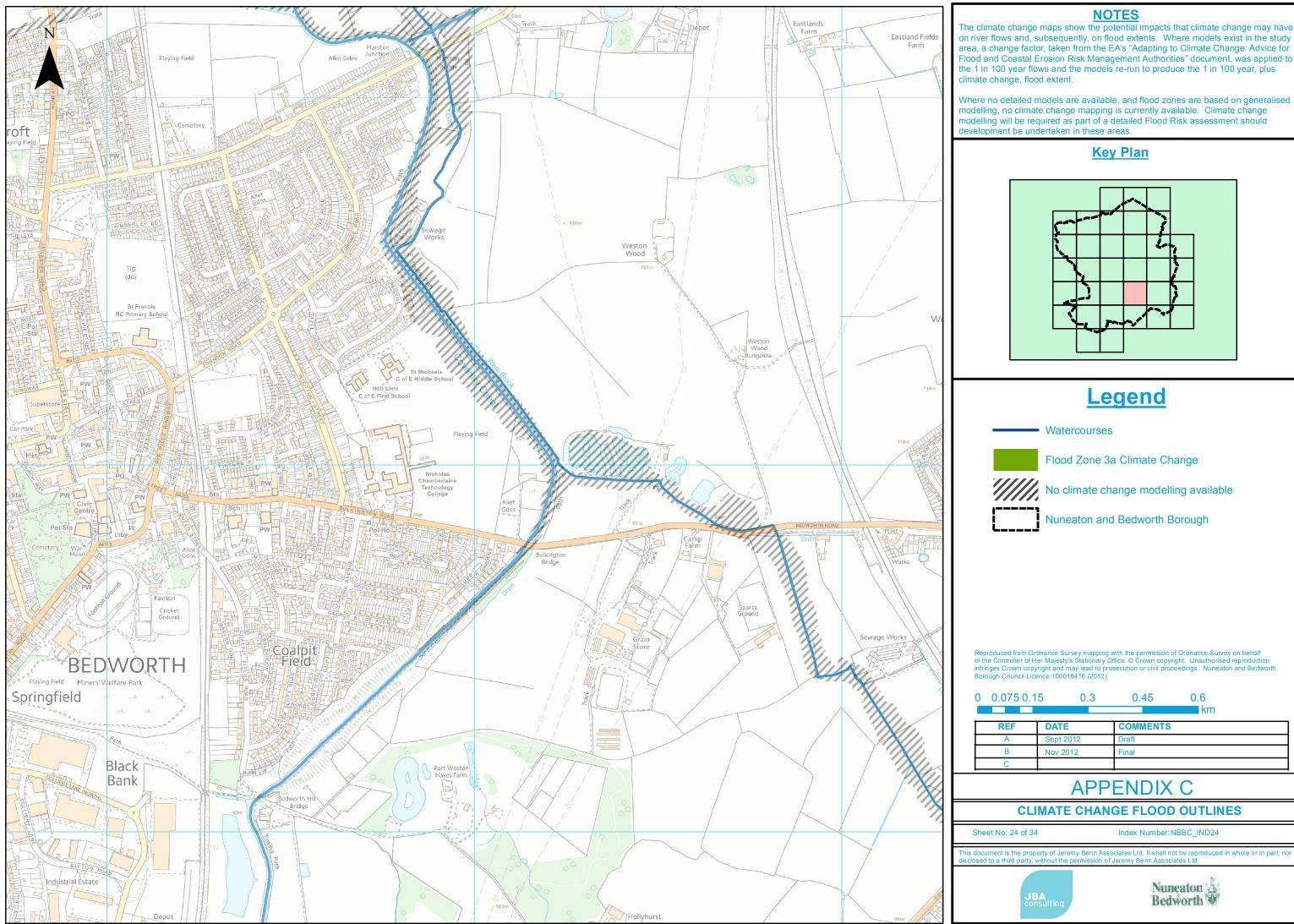
Where no detailed models are available, and flood zones are based on generalised



0750	.15	0.3	0.45	0.6	
				km	
REF	DATE		COMMENT	S	
Α	Sept 20)12	Draft		
В	Nov 20	12	Final		
С					
		APP		(C	

CLIMATE CHANGE FLOOD OUTLINES

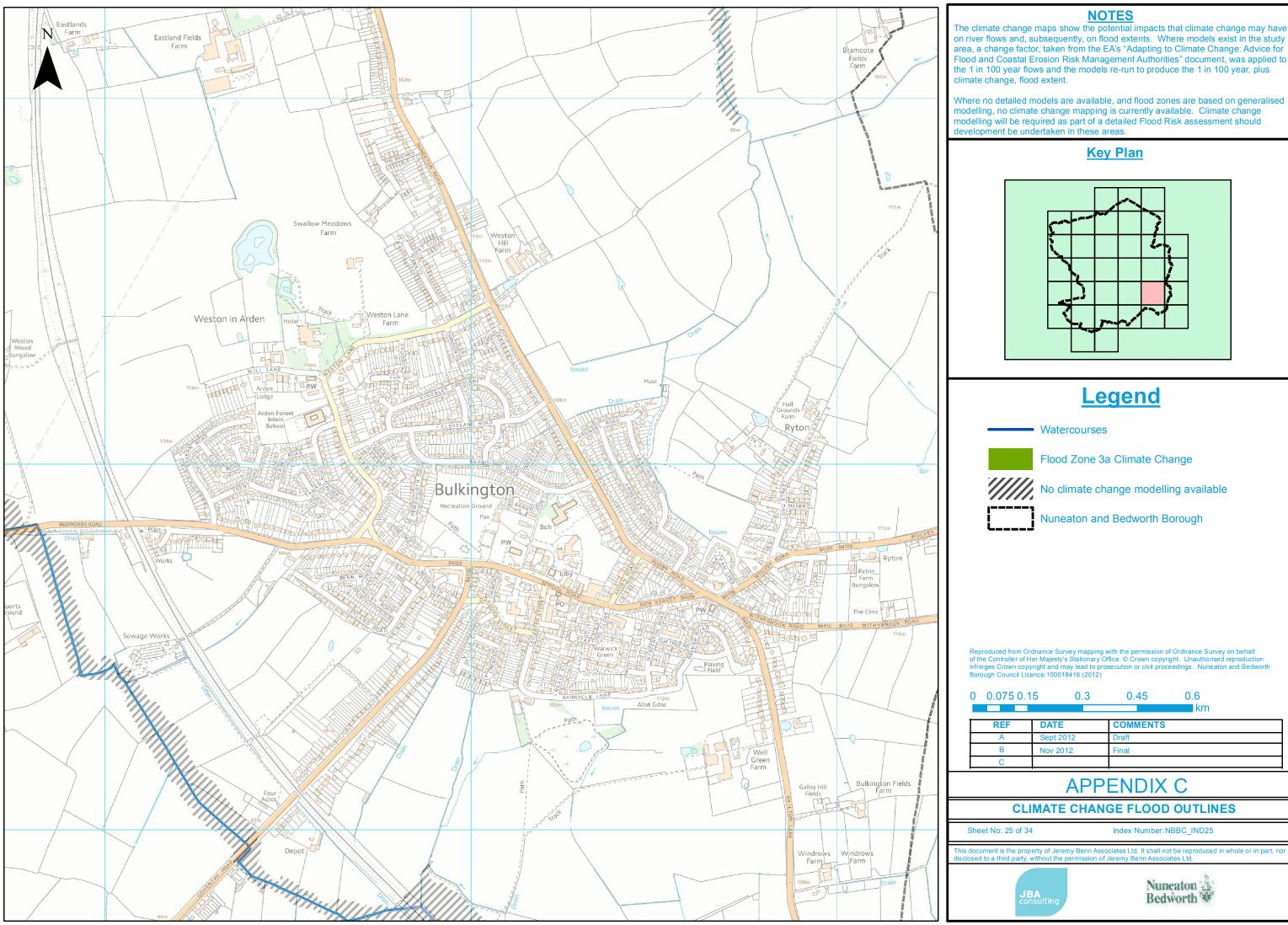
locument is the property of Jeremy Benn Associates Ltd, It shall not be reproduced in whole or in part, nor sed to a third party, without the permission of Jeremy Benn Associates Ltd.



The climate change maps show the potential impacts that climate change may have on river flows and, subsequently, on flood extents. Where models exist in the study area, a change factor, taken from the EA's "Adapting to Climate Change: Advice for Flood and Coastal Erosion Risk Management Authorities" document, was applied to the 1 in 100 year flows and the models re-run to produce the 1 in 100 year, plus



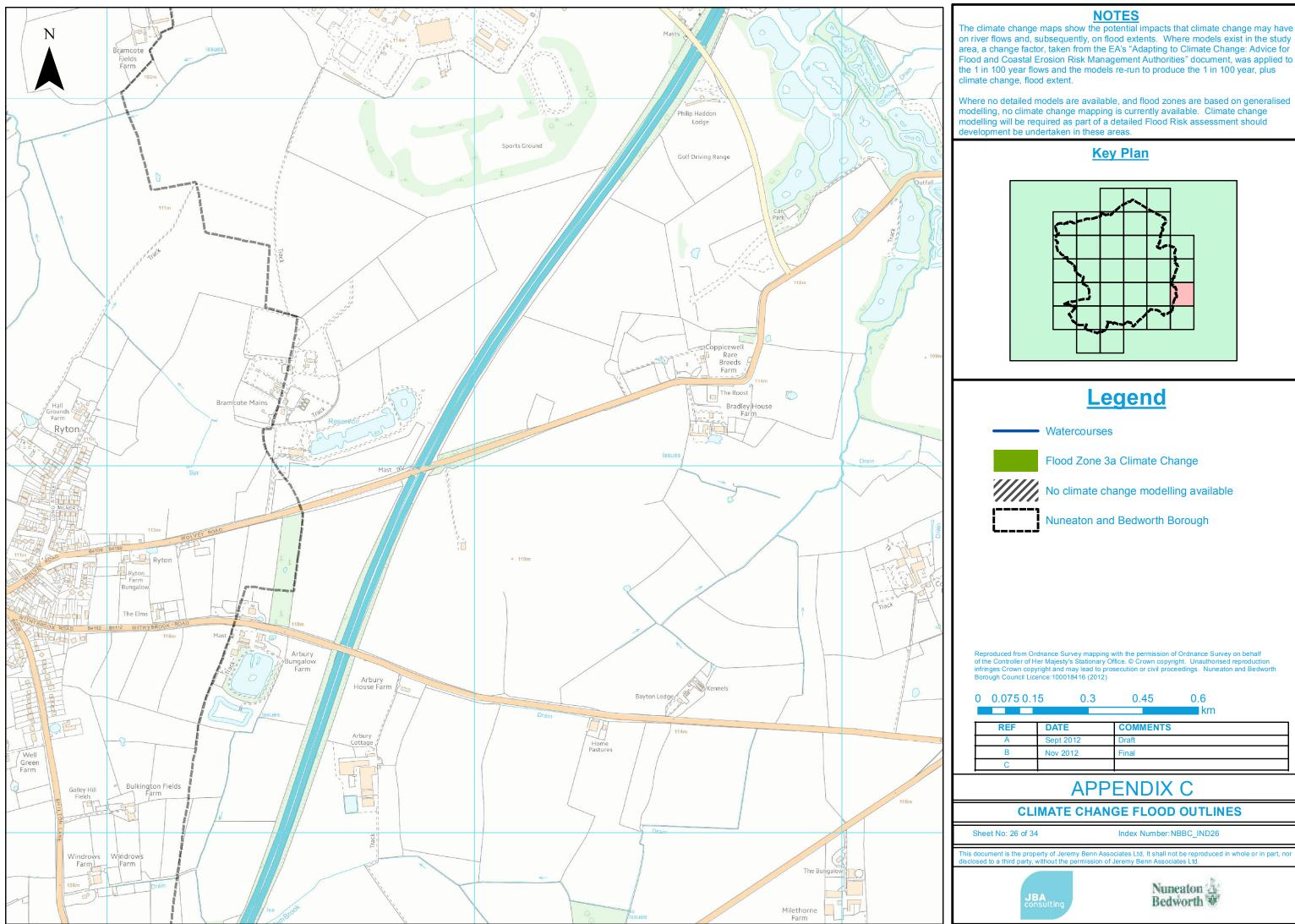
075 0	.15	0.3	0.45	0.6	
				km	
REF	DATE		COMMENT	ſS	
Α	Sept 2	2012	Draft		
В	Nov 2	012	Final		
С					
		APF	PENDI	ХС	



The climate change maps show the potential impacts that climate change may have on river flows and, subsequently, on flood extents. Where models exist in the study area, a change factor, taken from the EA's "Adapting to Climate Change: Advice for Flood and Coastal Erosion Risk Management Authorities" document, was applied to the 1 in 100 year flows and the models re-run to produce the 1 in 100 year, plus

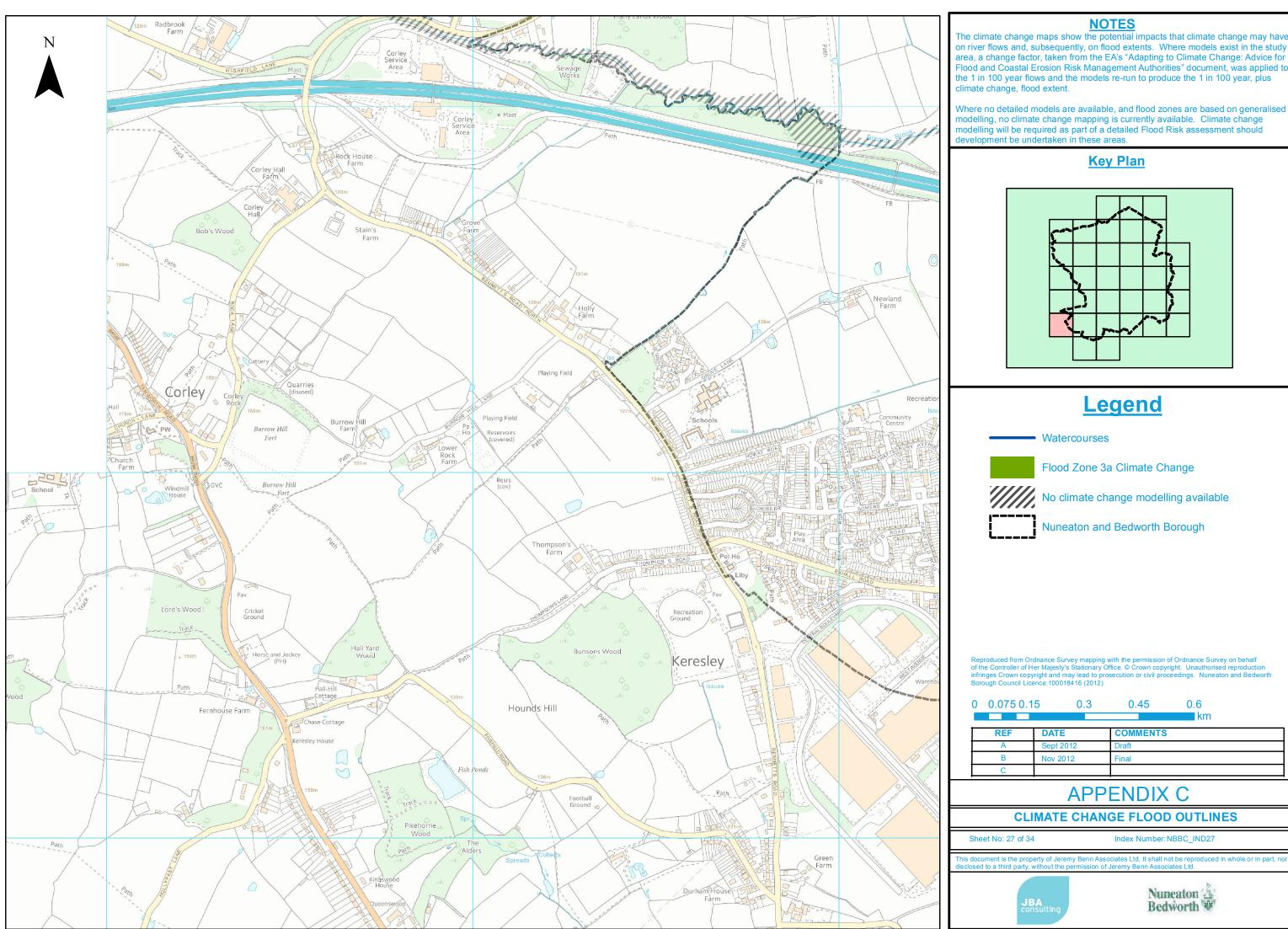


075 0	.15	0.3	0.45	0.6	
				km	
REF	DATE		COMMENT	S	
А	Sept 2	012	Draft		
В	Nov 20	012	Final		
С					
		APF		< C	·





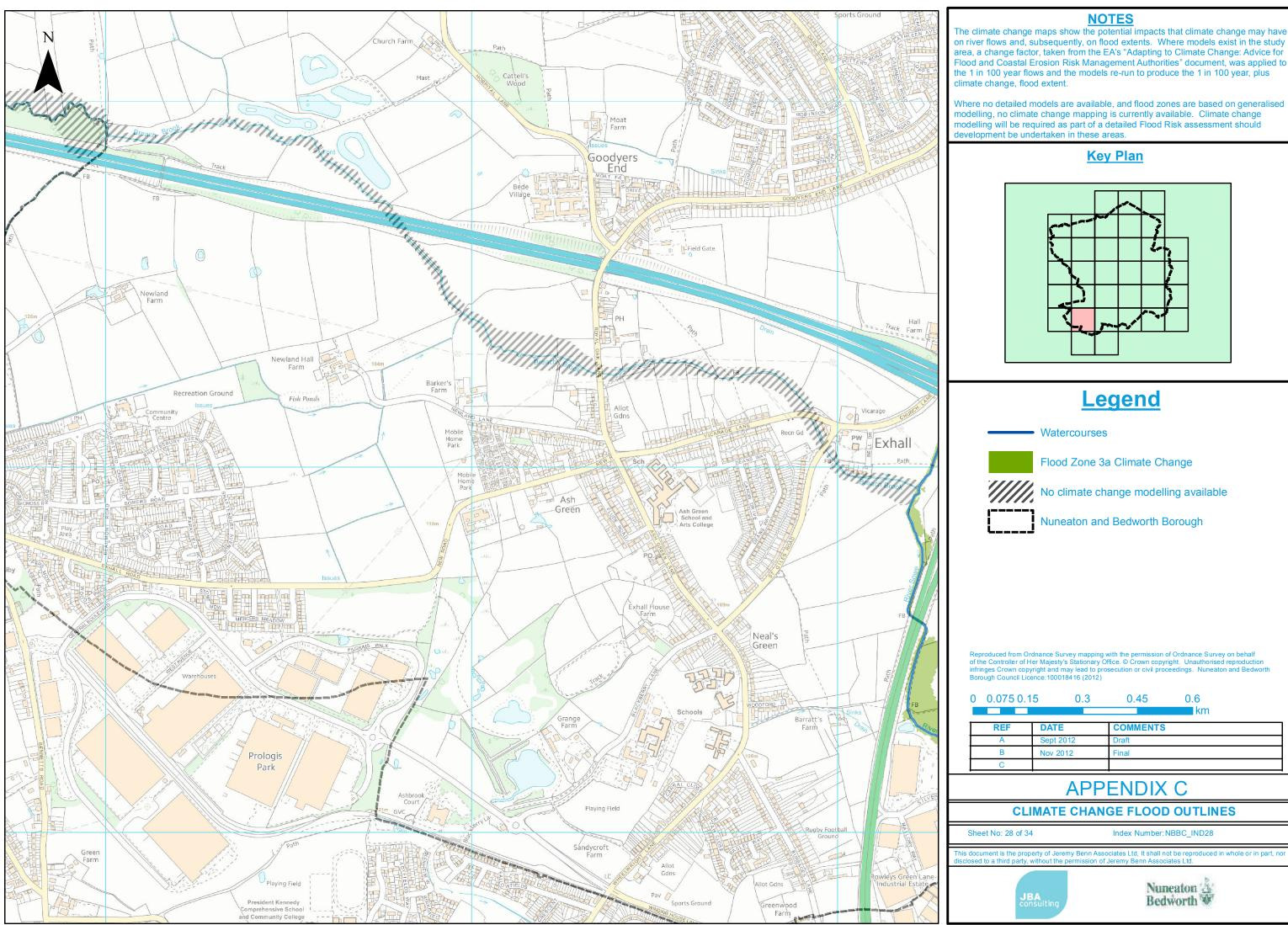
075 0.	.15	0.3	0.45	0.6	
				km	
REF	DATI		COMMENT	S	
А	Sept 2	2012	Draft		
В	Nov 2	012	Final		
С					
		APF		(C	



Where no detailed models are available, and flood zones are based on generalised

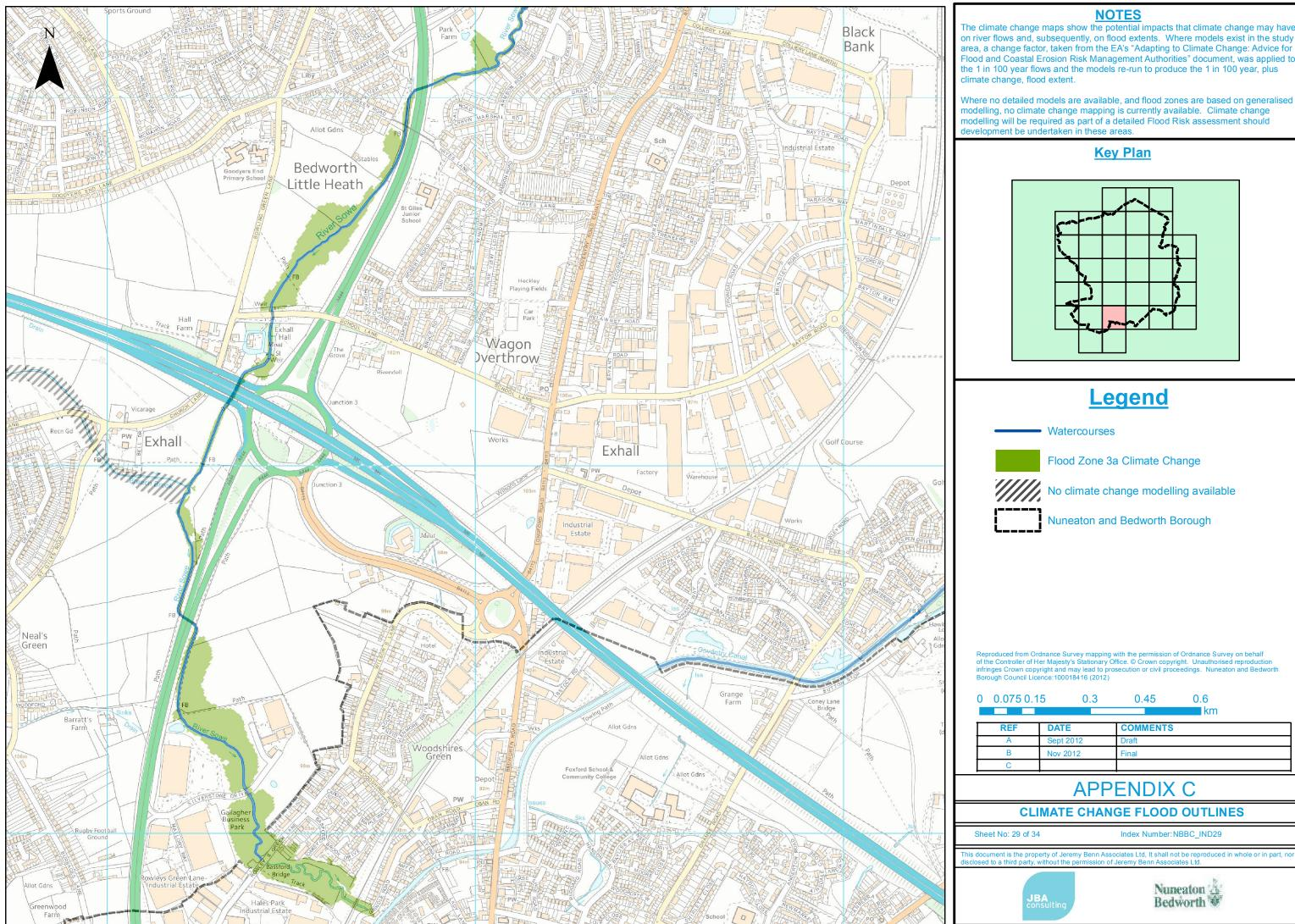


075 0.1	5	0.3	0.45	0.6	
				km	
REF	DATE		COMMENT	S	
А	Sept 20	12	Draft		
В	Nov 201	2	Final		
С					
		APP	ENDI	ХС	





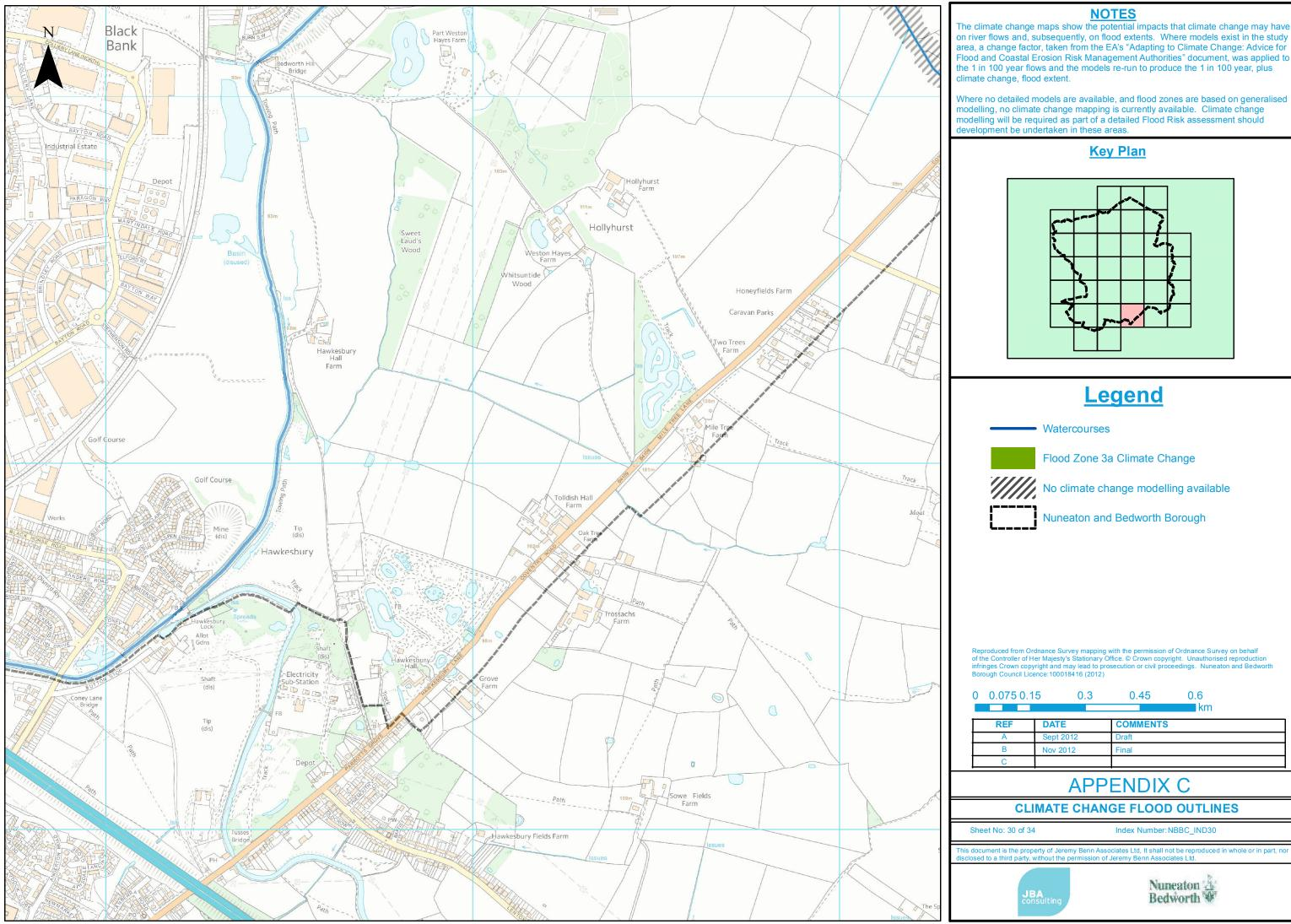
075 0	.15	0.3	0.45	0.6	
				km	
REF	DATE		COMMENT	S	
А	Sept 2	012	Draft		
В	Nov 20	012	Final		
С					
		APF		< C	·



Where no detailed models are available, and flood zones are based on generalised



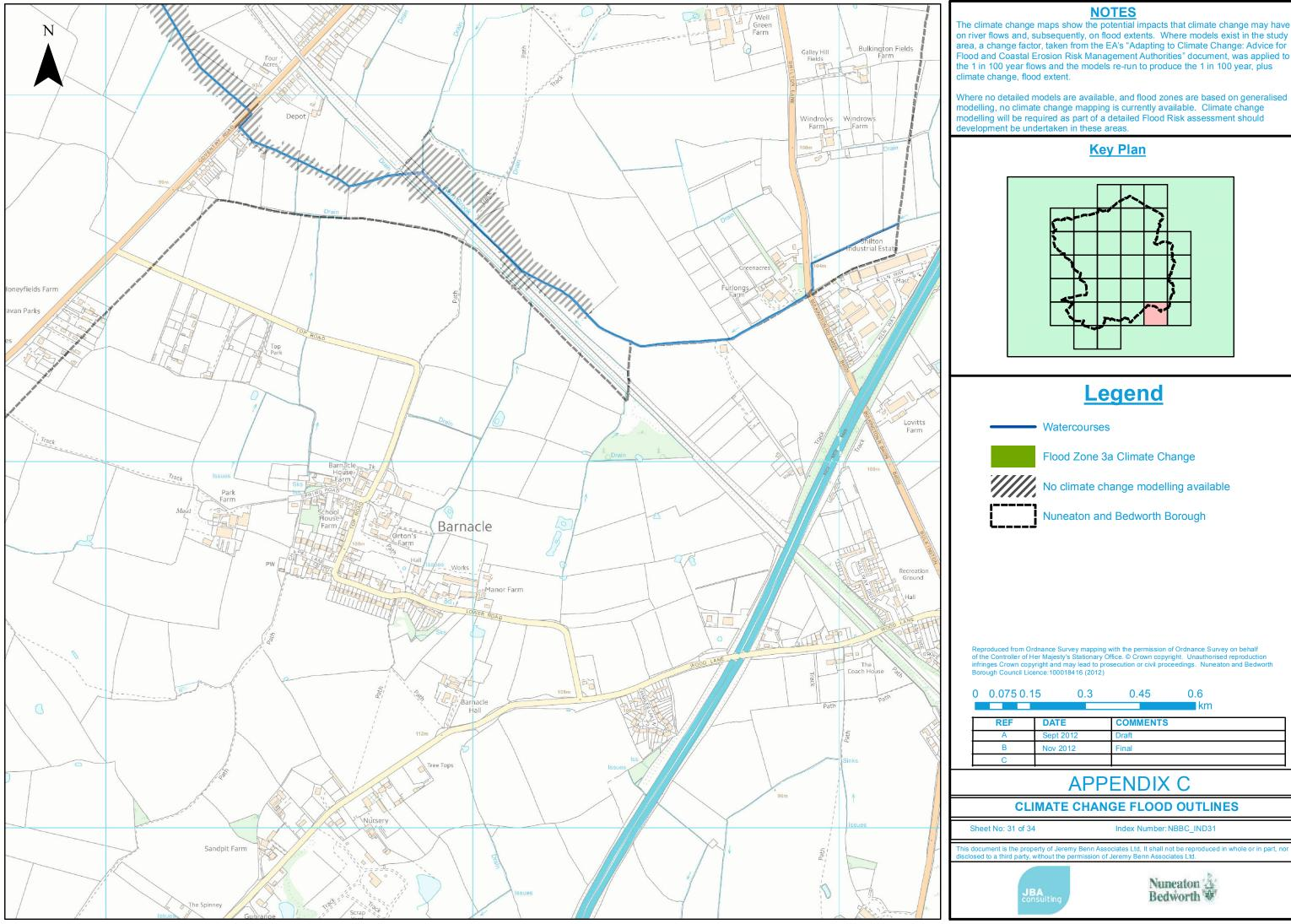
075 0	.15	0.3	0.45	0.6	
				km	
REF	DATE		COMMENT	S	
Α	Sept 2	2012	Draft		
В	Nov 2	012	Final		
С					
		APF		< C	



Where no detailed models are available, and flood zones are based on generalised

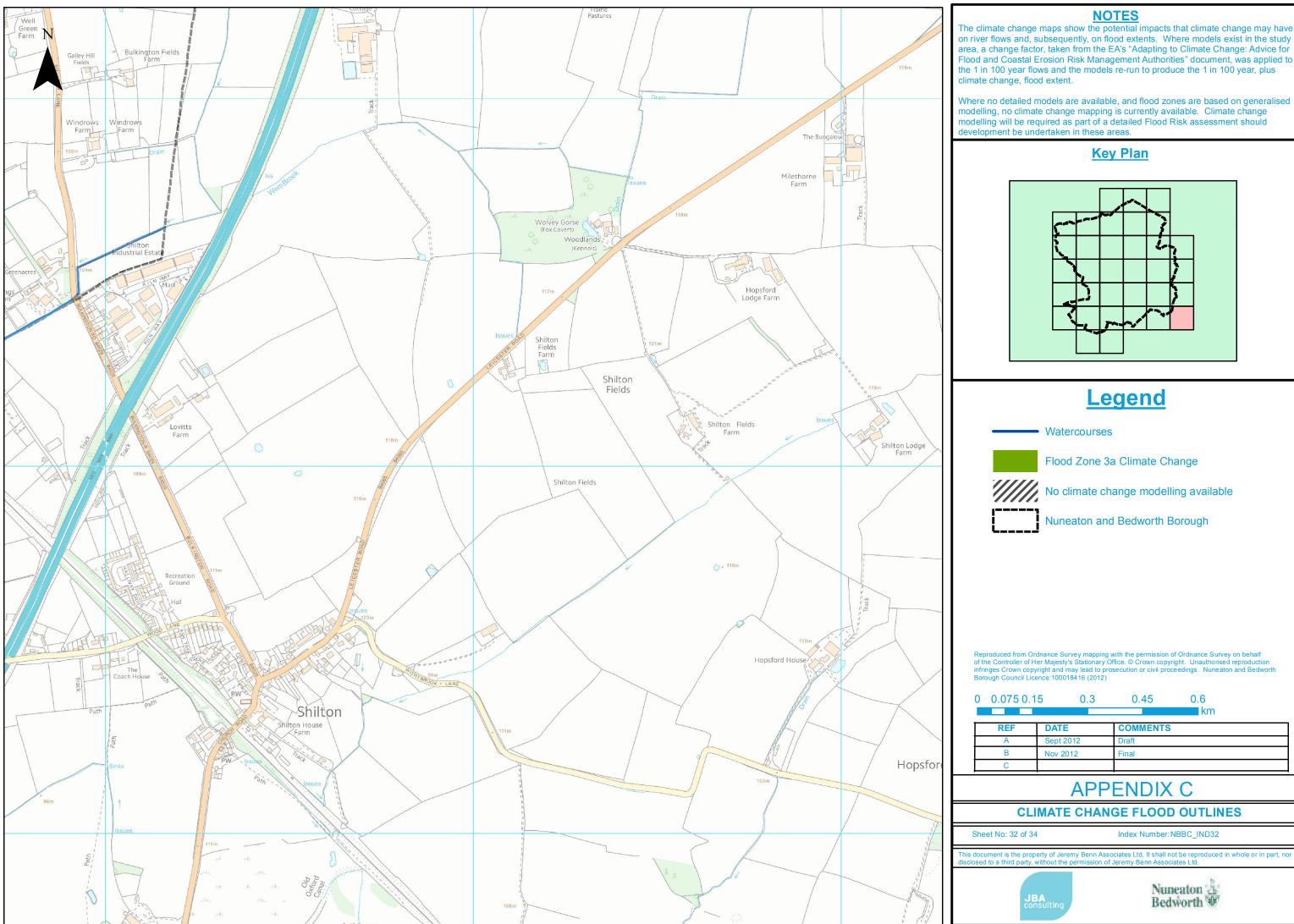


075 0	.15	0.3	0.45	0.6	
				km	
REF	DATE		COMMENT	ſS	
Α	Sept 2	2012	Draft		
В	Nov 2	012	Final		
С					
		APF	PENDI	ХС	





0750	.15	0.3	0.45	0.6	
REF	DATE		COMMENT	km	
A	Sept 2		Draft	5	
В	Nov 20	012	Final		
С					
		APF	PENDI>	(C	





0750	.15	0.3	0.45	0.6	
	DATE			km	
A	Sept 2		COMMENTS Draft		
B	Nov 20		Final		
C		012			
		APF	ENDIX	(C	



Offices at

Atherstone

Doncaster

Edinburgh

Haywards Heath

Limerick

Newcastle upon Tyne

Newport

Saltaire

Skipton

Tadcaster

Thirsk

Wallingford

Warrington

Registered Office South Barn Broughton Hall SKIPTON North Yorkshire BD23 3AE

t:+44(0)1756 799919 e:info@jbaconsulting.com

Jeremy Benn Associates Ltd Registered in England 3246693







Visit our website www.jbaconsulting.com