



This page is intentionally left blank

Appendix c.doc



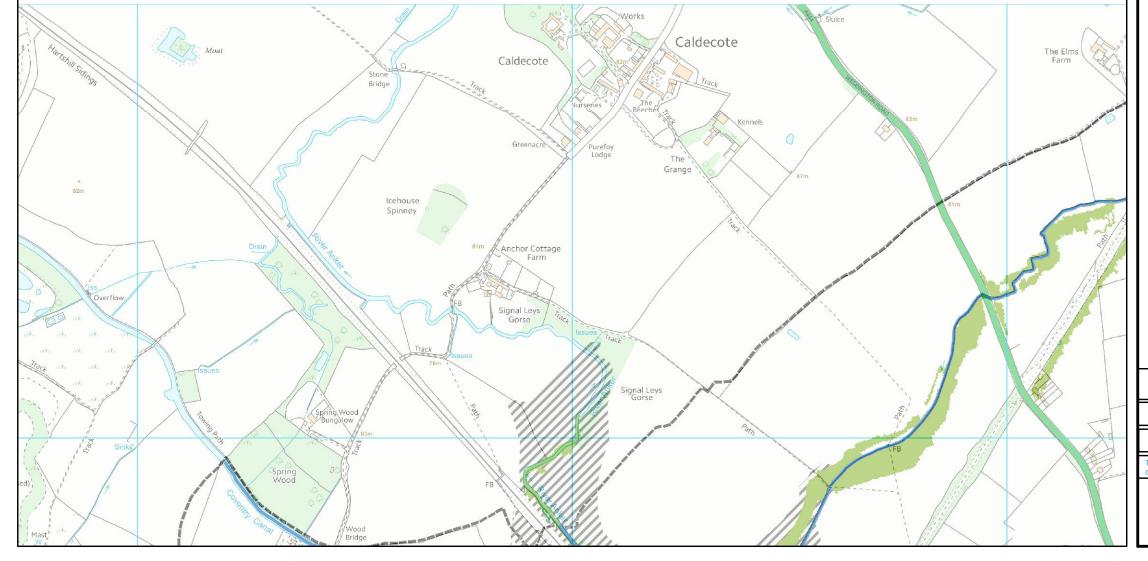
C Climate Change Mapping

Appendix c.doc



Appendix c.doc

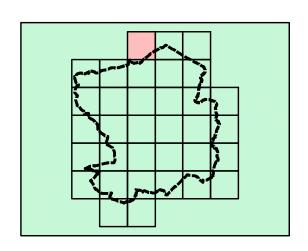




The climate change maps show the potential impacts that climate change may have on river flows and, subsequently, on flood extents. Where models exist in the study area, a change factor, taken from the EA's "Adapting to Climate Change: Advice for Flood and Coastal Erosion Risk Management Authorities" document, was applied to the 1 in 100 year flows and the models re-run to produce the 1 in 100 year, plus climate change, flood extent.

Where no detailed models are available, and flood zones are based on generalised modelling, no climate change mapping is currently available. Climate change modelling will be required as part of a detailed Flood Risk assessment should development be undertaken in these areas.

Key Plan



Legend

Watercourses

Flood Zone 3a Climate Change

No climate change modelling available

Nuneaton and Bedworth Borough

Reproduced from Ordnance Survey mapping with the permission of Ordnance Survey on behalf of the Controller of Her Majesty's Stationary Office. © Crown copyright. Unauthorised reproduction infringes Crown copyright and may lead to prosecution or civil proceedings. Nuneaton and Bedworth Borough Council Licence:100018416 (2012)

0 0.075 0.15 0.3 0.45 0.6

REF	DATE	COMMENTS
Α	Sept 2012	Draft
В	Nov 2012	Final
С		

APPENDIX C

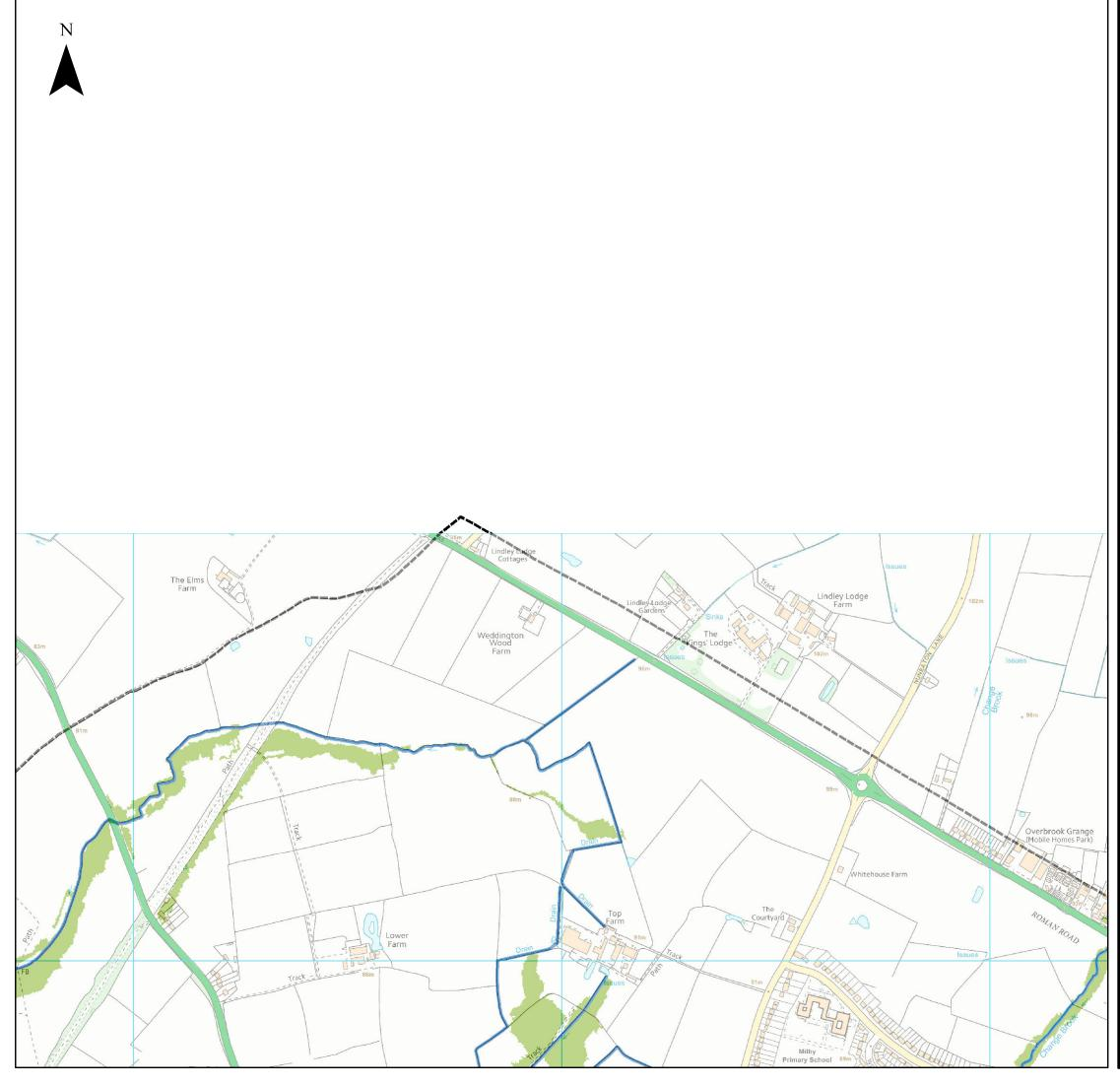
CLIMATE CHANGE FLOOD OUTLINES

Sheet No: 1 of 34

Index Number: NBBC_IND1



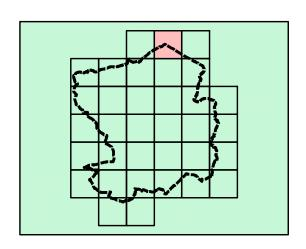




The climate change maps show the potential impacts that climate change may have on river flows and, subsequently, on flood extents. Where models exist in the study area, a change factor, taken from the EA's "Adapting to Climate Change: Advice for Flood and Coastal Erosion Risk Management Authorities" document, was applied to the 1 in 100 year flows and the models re-run to produce the 1 in 100 year, plus climate change, flood extent.

Where no detailed models are available, and flood zones are based on generalised modelling, no climate change mapping is currently available. Climate change modelling will be required as part of a detailed Flood Risk assessment should development be undertaken in these areas.

Key Plan



Legend

Watercourses

Flood Zone 3a Climate Change

No climate change modelling available

Nuneaton and Bedworth Borough

Reproduced from Ordnance Survey mapping with the permission of Ordnance Survey on behalf of the Controller of Her Majesty's Stationary Office. © Crown copyright. Unauthorised reproduction infringes Crown copyright and may lead to prosecution or civil proceedings. Nuneaton and Bedworth Borough Council Licence:100018416 (2012)

0 0.075 0.15 0.3 0.45 0.6

	REF	DATE	COMMENTS
Ì	Α	Sept 2012	Draft
	В	Nov 2012	Final
	С		

APPENDIX C

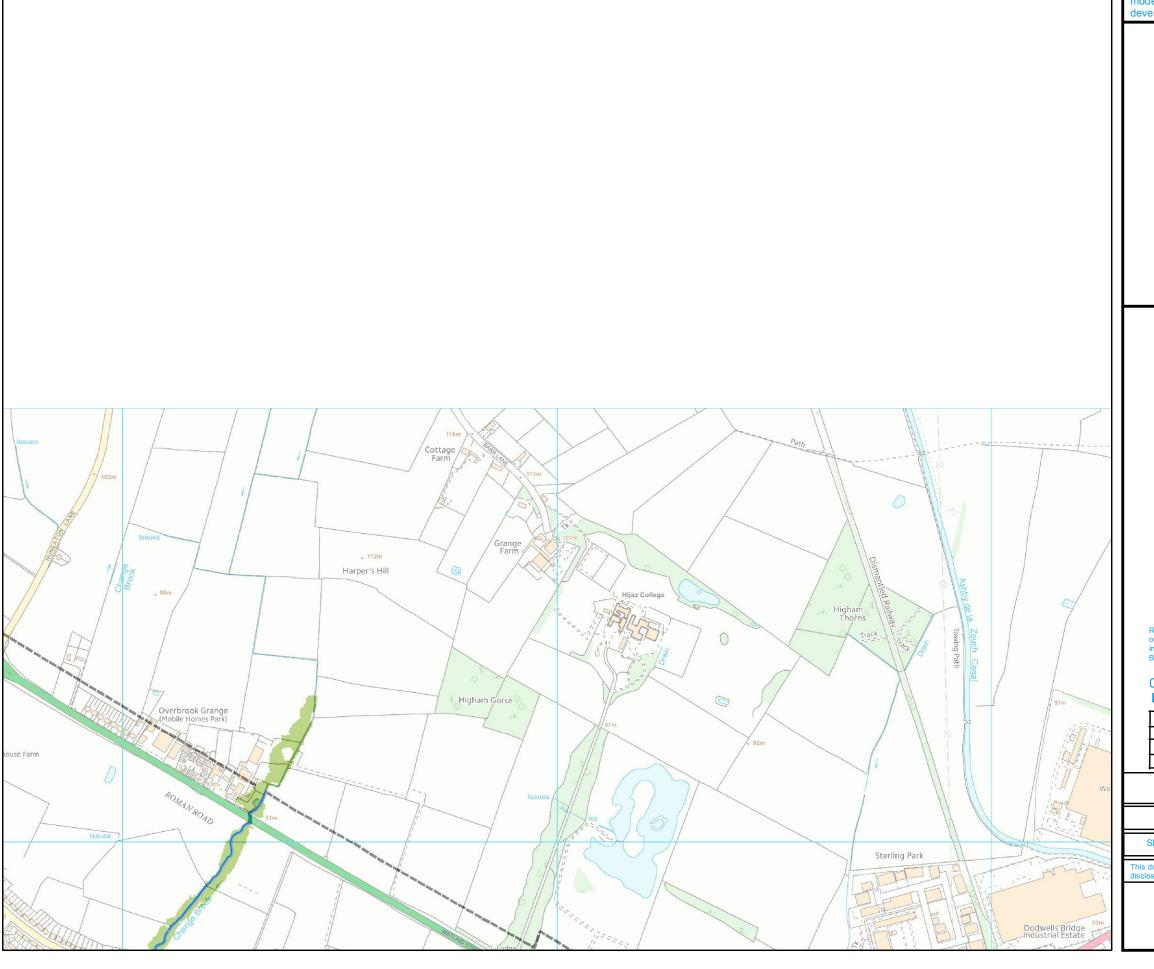
CLIMATE CHANGE FLOOD OUTLINES

Sheet No: 2 of 34

Index Number: NBBC_IND2







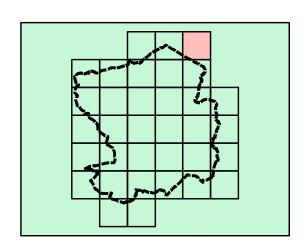
N

NOTES

The climate change maps show the potential impacts that climate change may have on river flows and, subsequently, on flood extents. Where models exist in the study area, a change factor, taken from the EA's "Adapting to Climate Change: Advice for Flood and Coastal Erosion Risk Management Authorities" document, was applied to the 1 in 100 year flows and the models re-run to produce the 1 in 100 year, plus climate change, flood extent.

Where no detailed models are available, and flood zones are based on generalised modelling, no climate change mapping is currently available. Climate change modelling will be required as part of a detailed Flood Risk assessment should development be undertaken in these areas.

Key Plan



Legend

Watercourses

Flood Zone 3a Climate Change

No climate change modelling available

Nuneaton and Bedworth Borough

Reproduced from Ordnance Survey mapping with the permission of Ordnance Survey on behalf of the Controller of Her Majesty's Stationary Office. © Crown copyright. Unauthorised reproduction infringes Crown copyright and may lead to prosecution or civil proceedings. Nuneaton and Bedworth Borough Council Licence:100018416 (2012)

0 0.075 0.15 0.3 0.45 0.6 km

Ι	REF	DATE	COMMENTS
	Α	Sept 2012	Draft
	В	Nov 2012	Final
	С		

APPENDIX C

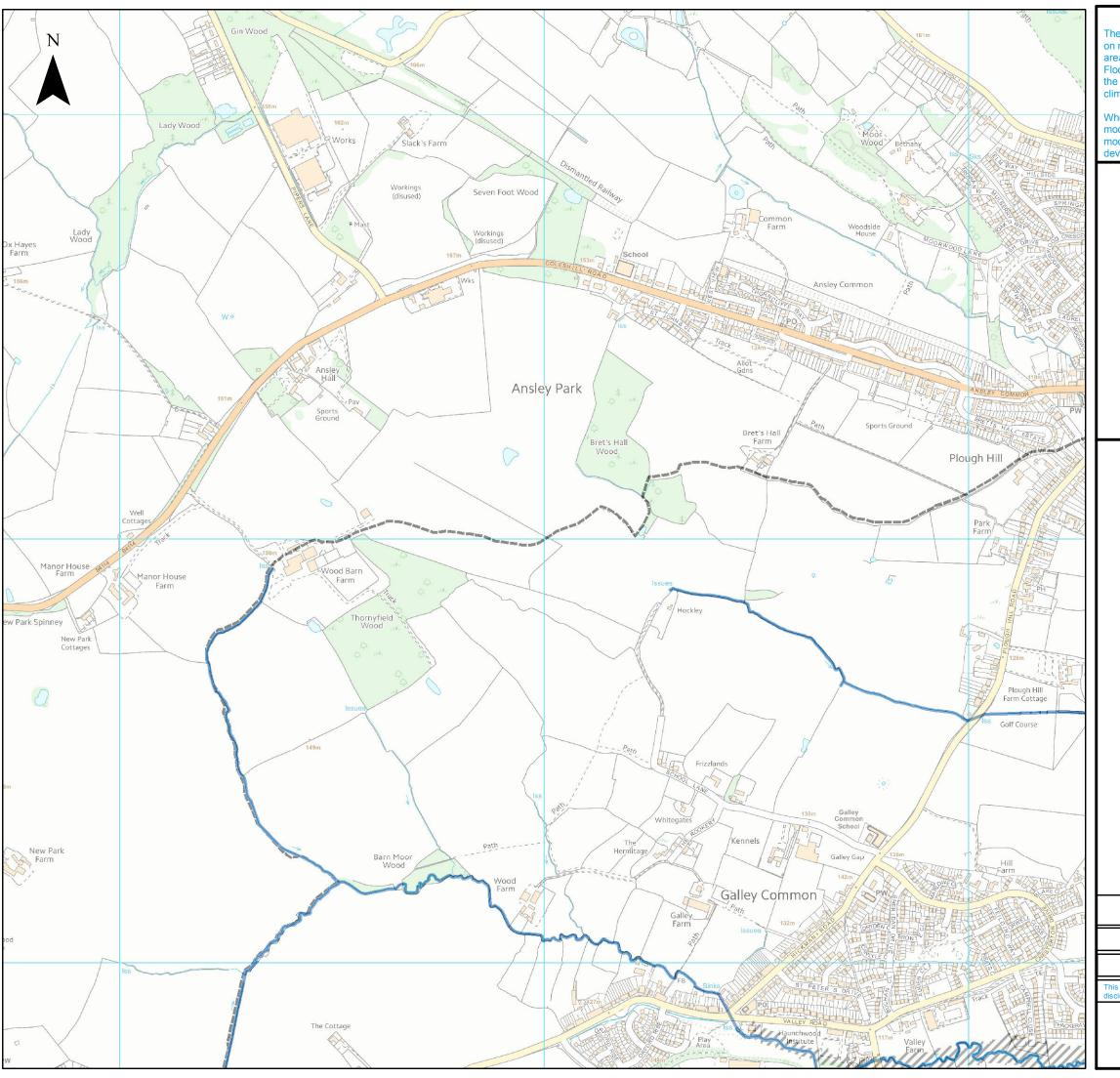
CLIMATE CHANGE FLOOD OUTLINES

Sheet No: 3 of 34

Index Number: NBBC_IND3



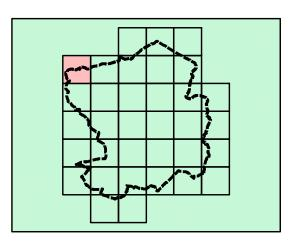




The climate change maps show the potential impacts that climate change may have on river flows and, subsequently, on flood extents. Where models exist in the study area, a change factor, taken from the EA's "Adapting to Climate Change: Advice for Flood and Coastal Erosion Risk Management Authorities" document, was applied to the 1 in 100 year flows and the models re-run to produce the 1 in 100 year, plus climate change, flood extent.

Where no detailed models are available, and flood zones are based on generalised modelling, no climate change mapping is currently available. Climate change modelling will be required as part of a detailed Flood Risk assessment should development be undertaken in these areas.

Key Plan



Legend

Watercourses

Flood Zone 3a Climate Change

No climate change modelling available

Nuneaton and Bedworth Borough

Reproduced from Ordnance Survey mapping with the permission of Ordnance Survey on behalf of the Controller of Her Majesty's Stationary Office. © Crown copyright. Unauthorised reproduction infringes Crown copyright and may lead to prosecution or civil proceedings. Nuneaton and Bedworth Borough Council Licence:100018416 (2012)

0 0.075 0.15 0.3 0.45 0.6

	REF	DATE	COMMENTS
ľ	Α	Sept 2012	Draft
	В	Nov 2012	Final
	С		

APPENDIX C

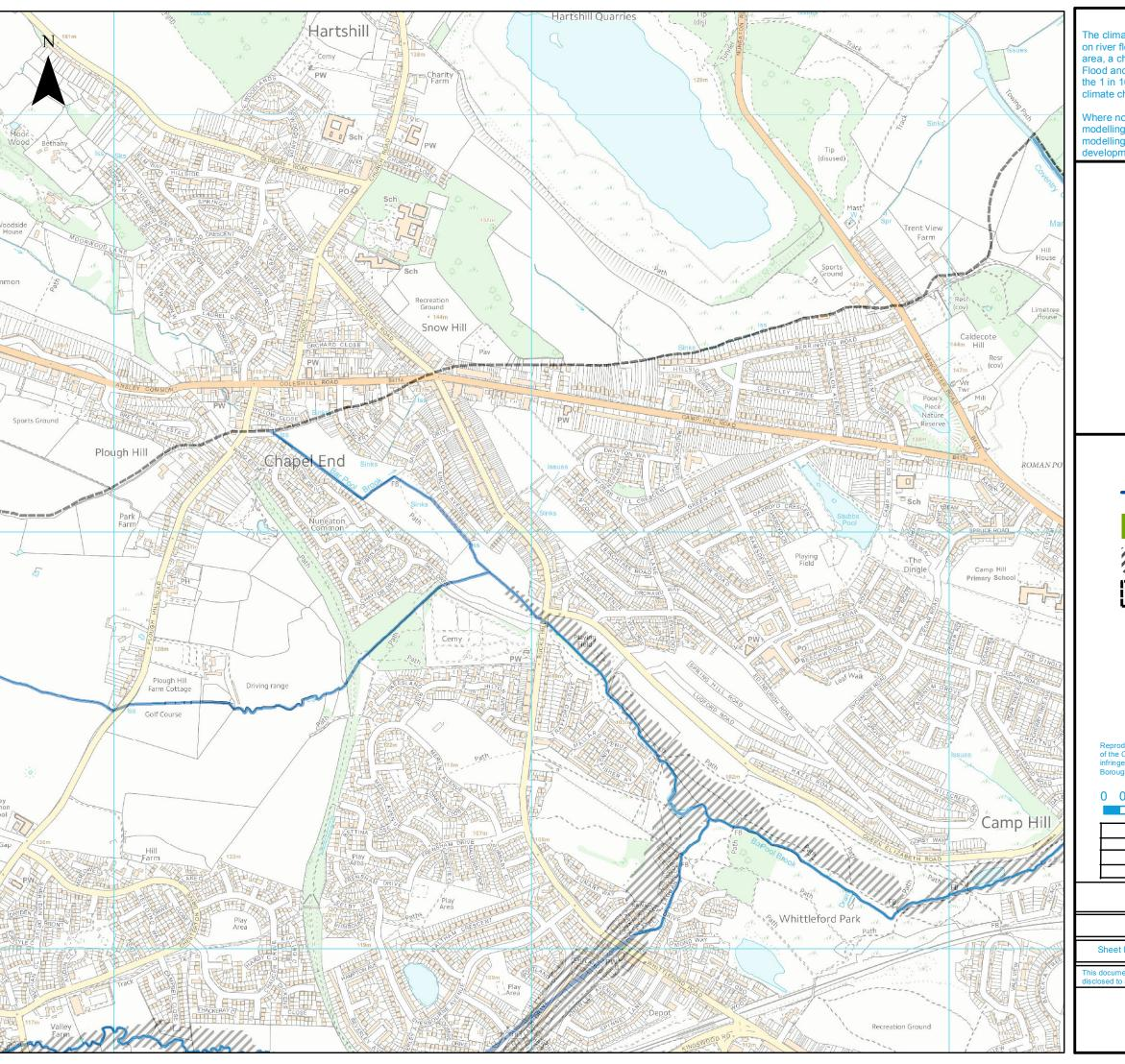
CLIMATE CHANGE FLOOD OUTLINES

Sheet No: 4 of 34

Index Number: NBBC_IND4



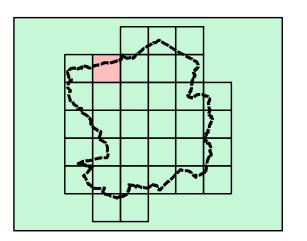




The climate change maps show the potential impacts that climate change may have on river flows and, subsequently, on flood extents. Where models exist in the study area, a change factor, taken from the EA's "Adapting to Climate Change: Advice for Flood and Coastal Erosion Risk Management Authorities" document, was applied to the 1 in 100 year flows and the models re-run to produce the 1 in 100 year, plus climate change, flood extent.

Where no detailed models are available, and flood zones are based on generalised modelling, no climate change mapping is currently available. Climate change modelling will be required as part of a detailed Flood Risk assessment should development be undertaken in these areas.

Key Plan



Legend

Watercourses

Flood Zone 3a Climate Change

No climate change modelling available

Nuneaton and Bedworth Borough

Reproduced from Ordnance Survey mapping with the permission of Ordnance Survey on behalf of the Controller of Her Majesty's Stationary Office. © Crown copyright. Unauthorised reproduction infringes Crown copyright and may lead to prosecution or civil proceedings. Nuneaton and Bedworth Borough Council Licence:100018416 (2012)

0 0.075 0.15 0.3 0.45 0.6

REF	DATE	COMMENTS
Α	Sept 2012	Draft
В	Nov 2012	Final
С		

APPENDIX C

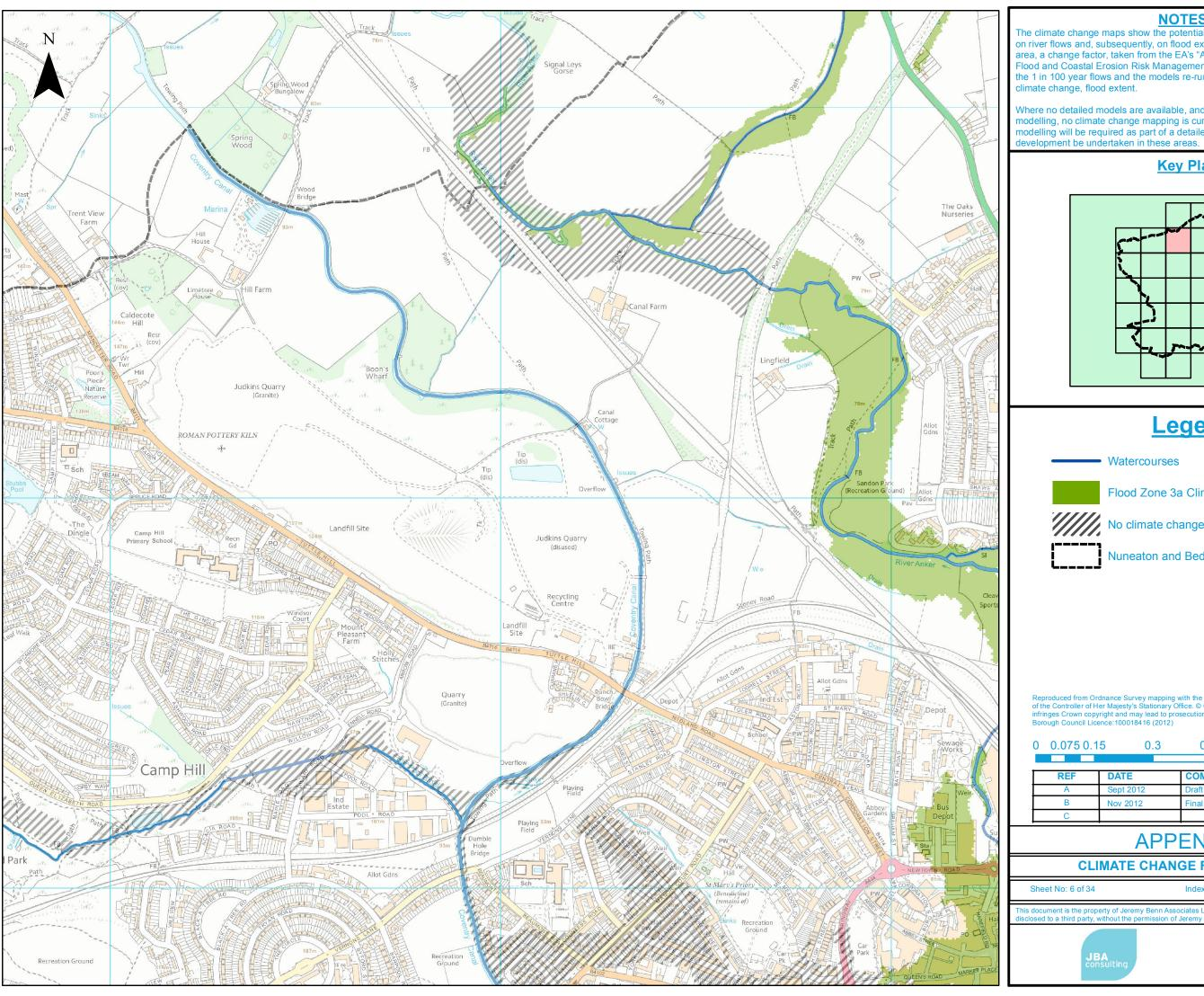
CLIMATE CHANGE FLOOD OUTLINES

Sheet No: 5 of 34

Index Number: NBBC_IND5



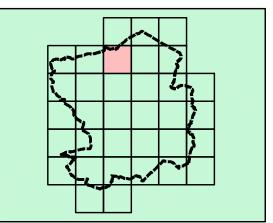




The climate change maps show the potential impacts that climate change may have on river flows and, subsequently, on flood extents. Where models exist in the study area, a change factor, taken from the EA's "Adapting to Climate Change: Advice for Flood and Coastal Erosion Risk Management Authorities" document, was applied to the 1 in 100 year flows and the models re-run to produce the 1 in 100 year, plus

Where no detailed models are available, and flood zones are based on generalised modelling, no climate change mapping is currently available. Climate change modelling will be required as part of a detailed Flood Risk assessment should

Key Plan



Legend

Flood Zone 3a Climate Change

No climate change modelling available

Nuneaton and Bedworth Borough

Reproduced from Ordnance Survey mapping with the permission of Ordnance Survey on behalf of the Controller of Her Majesty's Stationary Office. © Crown copyright. Unauthorised reproduction infringes Crown copyright and may lead to prosecution or civil proceedings. Nuneaton and Bedworth Borough Council Licence:100018416 (2012)

0.45

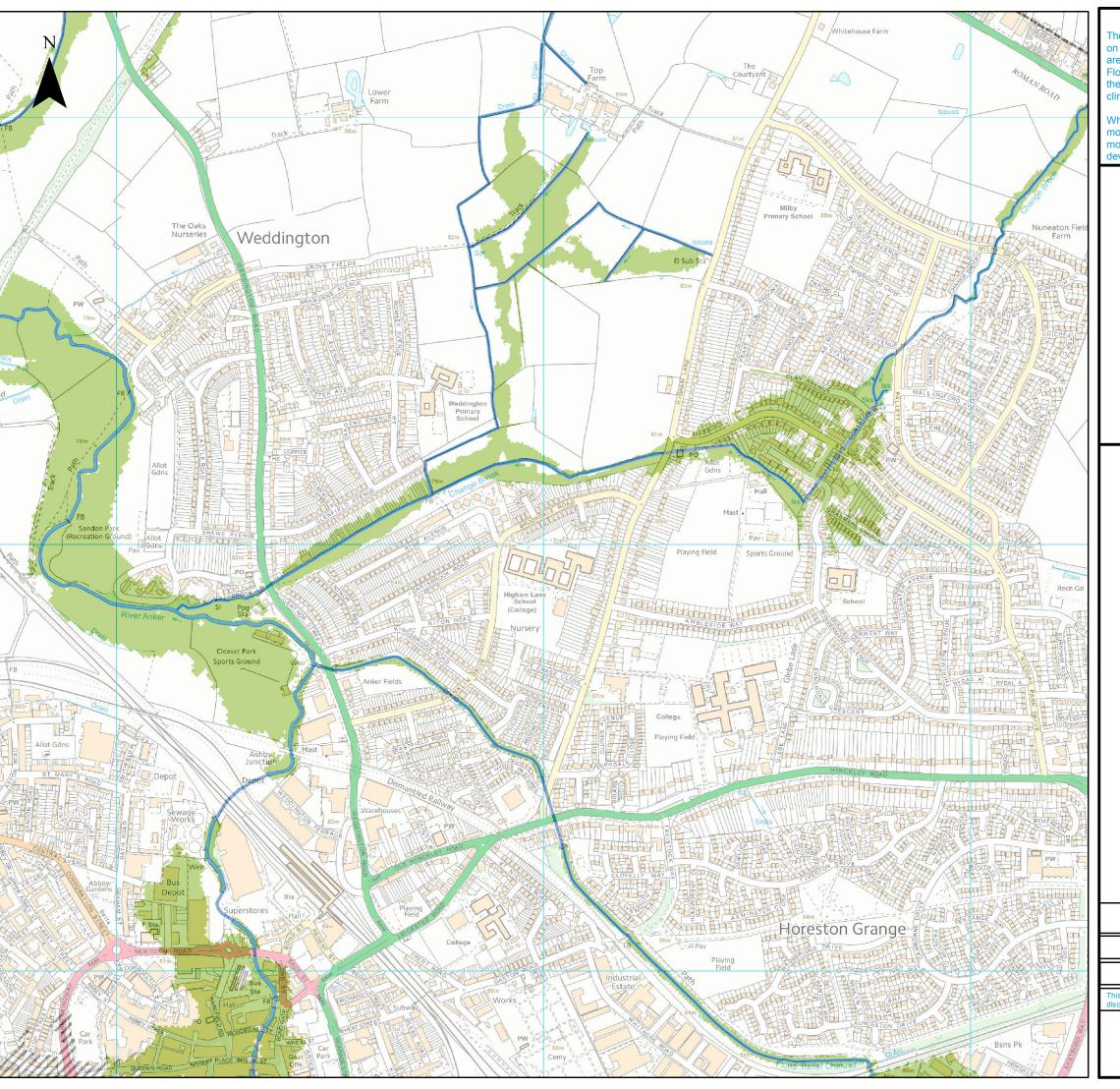
	REF	DATE	COMMENTS
Ì	Α	Sept 2012	Draft
	В	Nov 2012	Final
	С		

APPENDIX C

CLIMATE CHANGE FLOOD OUTLINES

Index Number: NBBC IND6

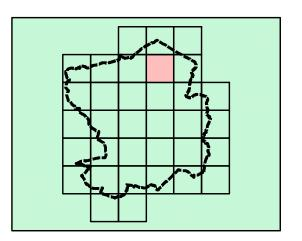




The climate change maps show the potential impacts that climate change may have on river flows and, subsequently, on flood extents. Where models exist in the study area, a change factor, taken from the EA's "Adapting to Climate Change: Advice for Flood and Coastal Erosion Risk Management Authorities" document, was applied to the 1 in 100 year flows and the models re-run to produce the 1 in 100 year, plus climate change, flood extent.

Where no detailed models are available, and flood zones are based on generalised modelling, no climate change mapping is currently available. Climate change modelling will be required as part of a detailed Flood Risk assessment should development be undertaken in these areas.

Key Plan



Legend

Watercourses

Flood Zone 3a Climate Change

No climate change modelling available

Nuneaton and Bedworth Borough

Reproduced from Ordnance Survey mapping with the permission of Ordnance Survey on behalf of the Controller of Her Majesty's Stationary Office. © Crown copyright. Unauthorised reproduction infringes Crown copyright and may lead to prosecution or civil proceedings. Nuneaton and Bedworth Borough Council Licence:100018416 (2012)

0 0.075 0.15 0.3 0.45 0.6

REF	DATE	COMMENTS
Α	Sept 2012	Draft
В	Nov 2012	Final
С		

APPENDIX C

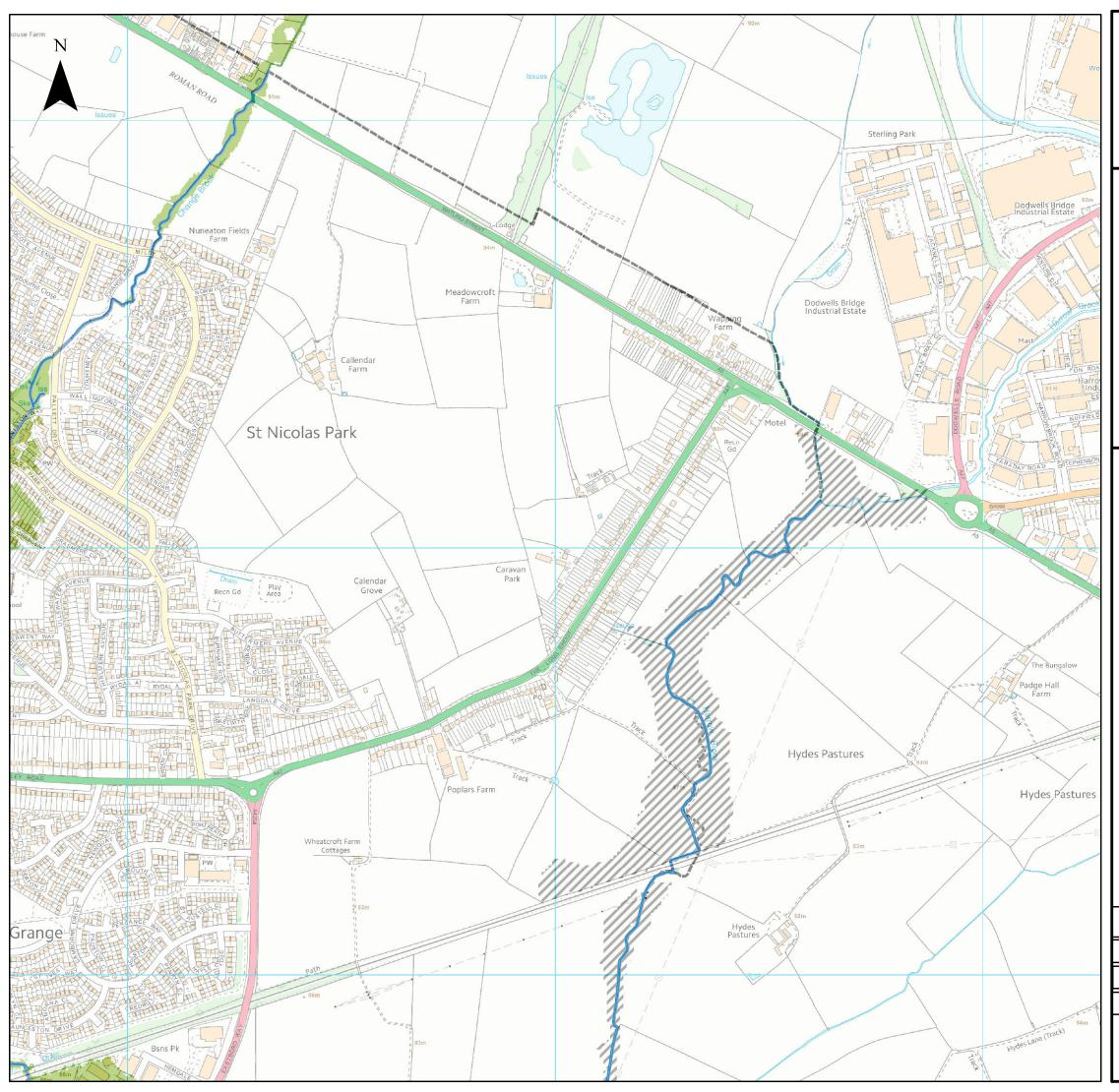
CLIMATE CHANGE FLOOD OUTLINES

Sheet No: 7 of 34

Index Number: NBBC_IND7



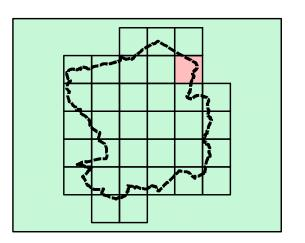




The climate change maps show the potential impacts that climate change may have on river flows and, subsequently, on flood extents. Where models exist in the study area, a change factor, taken from the EA's "Adapting to Climate Change: Advice for Flood and Coastal Erosion Risk Management Authorities" document, was applied to the 1 in 100 year flows and the models re-run to produce the 1 in 100 year, plus climate change, flood extent.

Where no detailed models are available, and flood zones are based on generalised modelling, no climate change mapping is currently available. Climate change modelling will be required as part of a detailed Flood Risk assessment should development be undertaken in these areas.

Key Plan



Legend

Watercourses

Flood Zone 3a Climate Change

No climate change modelling available

Nuneaton and Bedworth Borough

Reproduced from Ordnance Survey mapping with the permission of Ordnance Survey on behalf of the Controller of Her Majesty's Stationary Office. © Crown copyright. Unauthorised reproduction infringes Crown copyright and may lead to prosecution or civil proceedings. Nuneaton and Bedworth Borough Council Licence:100018416 (2012)

0 0.075 0.15 0.3 0.45 0.6

	REF	DATE	COMMENTS
ľ	Α	Sept 2012	Draft
	В	Nov 2012	Final
	С		

APPENDIX C

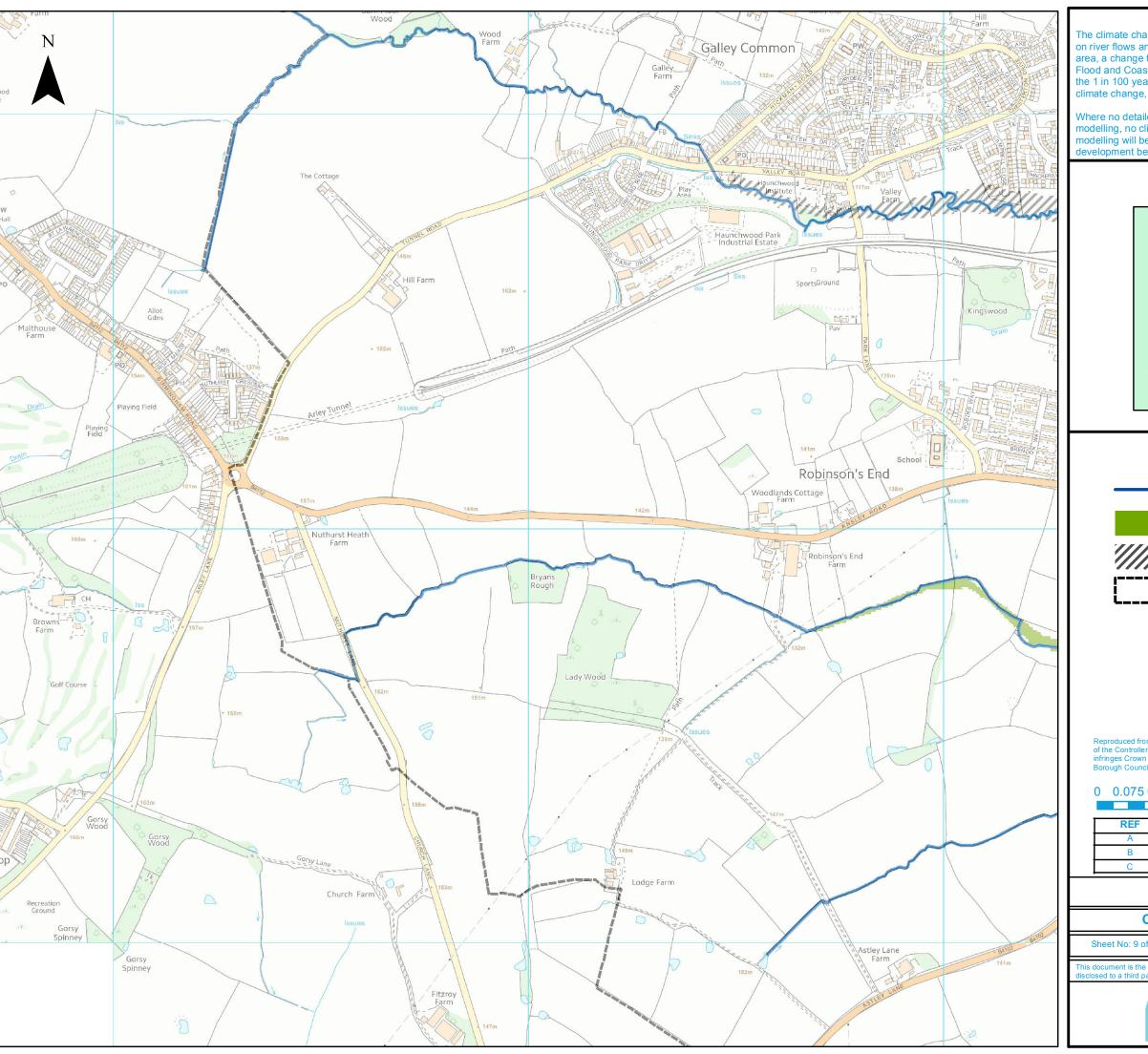
CLIMATE CHANGE FLOOD OUTLINES

Sheet No: 8 of 34

Index Number: NBBC_IND8



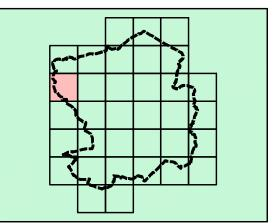




The climate change maps show the potential impacts that climate change may have on river flows and, subsequently, on flood extents. Where models exist in the study area, a change factor, taken from the EA's "Adapting to Climate Change: Advice for Flood and Coastal Erosion Risk Management Authorities" document, was applied to the 1 in 100 year flows and the models re-run to produce the 1 in 100 year, plus climate change, flood extent.

Where no detailed models are available, and flood zones are based on generalised modelling, no climate change mapping is currently available. Climate change modelling will be required as part of a detailed Flood Risk assessment should development be undertaken in these areas.

Key Plan



Legend

Watercourses

Flood Zone 3a Climate Change

No climate change modelling available

Nuneaton and Bedworth Borough

Reproduced from Ordnance Survey mapping with the permission of Ordnance Survey on behalf of the Controller of Her Majesty's Stationary Office. © Crown copyright. Unauthorised reproduction infringes Crown copyright and may lead to prosecution or civil proceedings. Nuneaton and Bedworth Borough Council Licence:100018416 (2012)

0 0.075 0.15 0.3 0.45 0.6

REF	DATE	COMMENTS
Α	Sept 2012	Draft
В	Nov 2012	Final
С		

APPENDIX C

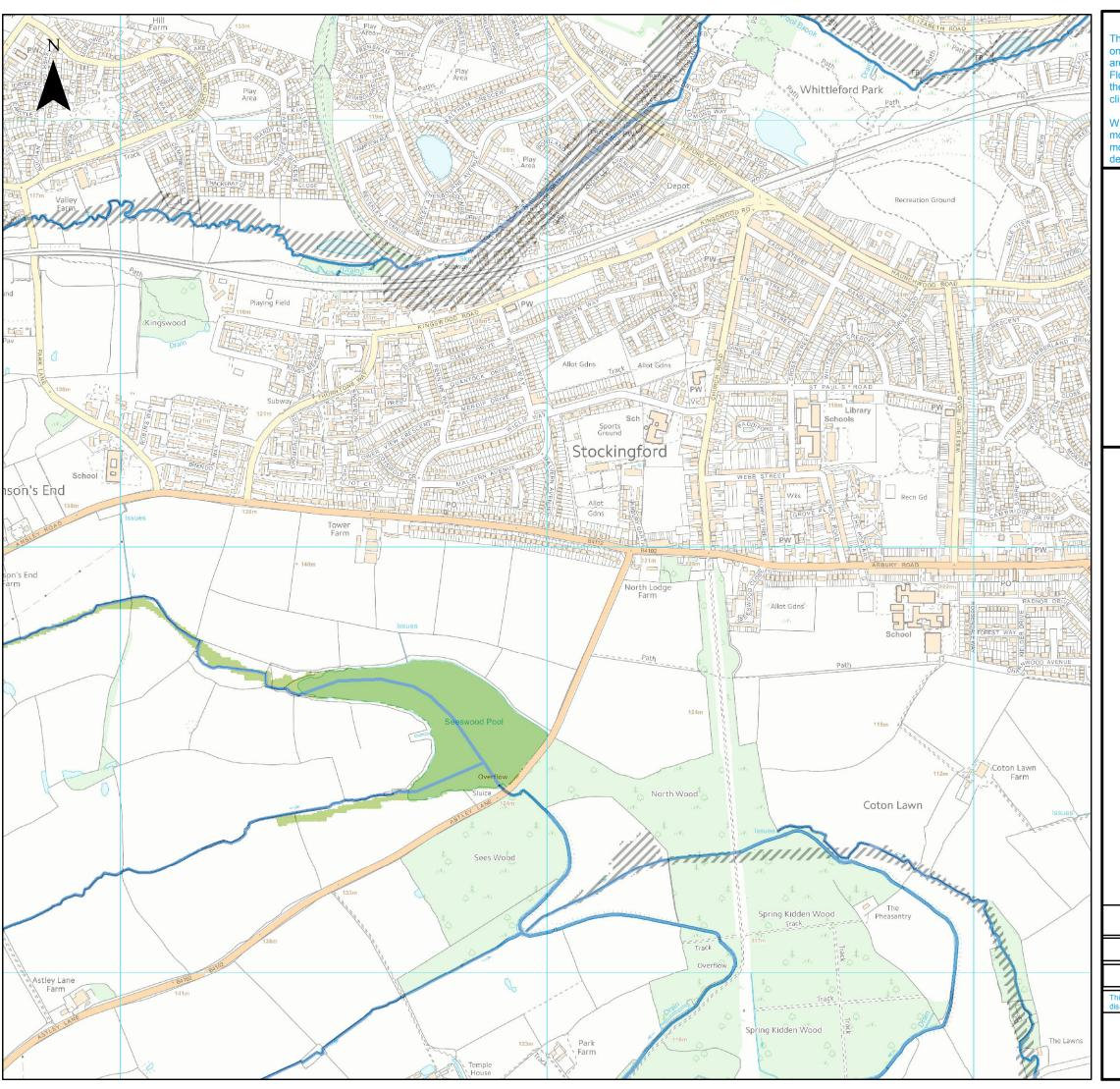
CLIMATE CHANGE FLOOD OUTLINES

Sheet No: 9 of 34

Index Number: NBBC IND9





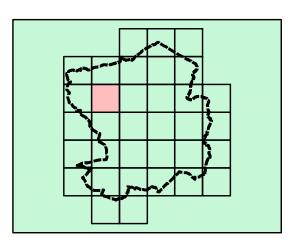


NOTE

The climate change maps show the potential impacts that climate change may have on river flows and, subsequently, on flood extents. Where models exist in the study area, a change factor, taken from the EA's "Adapting to Climate Change: Advice for Flood and Coastal Erosion Risk Management Authorities" document, was applied to the 1 in 100 year flows and the models re-run to produce the 1 in 100 year, plus climate change, flood extent.

Where no detailed models are available, and flood zones are based on generalised modelling, no climate change mapping is currently available. Climate change modelling will be required as part of a detailed Flood Risk assessment should development be undertaken in these areas.

Key Plan



Legend

Watercourses

Flood Zone 3a Climate Change

No climate change modelling available

Nuneaton and Bedworth Borough

Reproduced from Ordnance Survey mapping with the permission of Ordnance Survey on behalf of the Controller of Her Majesty's Stationary Office. © Crown copyright. Unauthorised reproduction infringes Crown copyright and may lead to prosecution or civil proceedings. Nuneaton and Bedworth Borough Council Licence:100018416 (2012)

0 0.075 0.15 0.3 0.45 0.6

REF	DATE	COMMENTS
Α	Sept 2012	Draft
В	Nov 2012	Final
С		

APPENDIX C

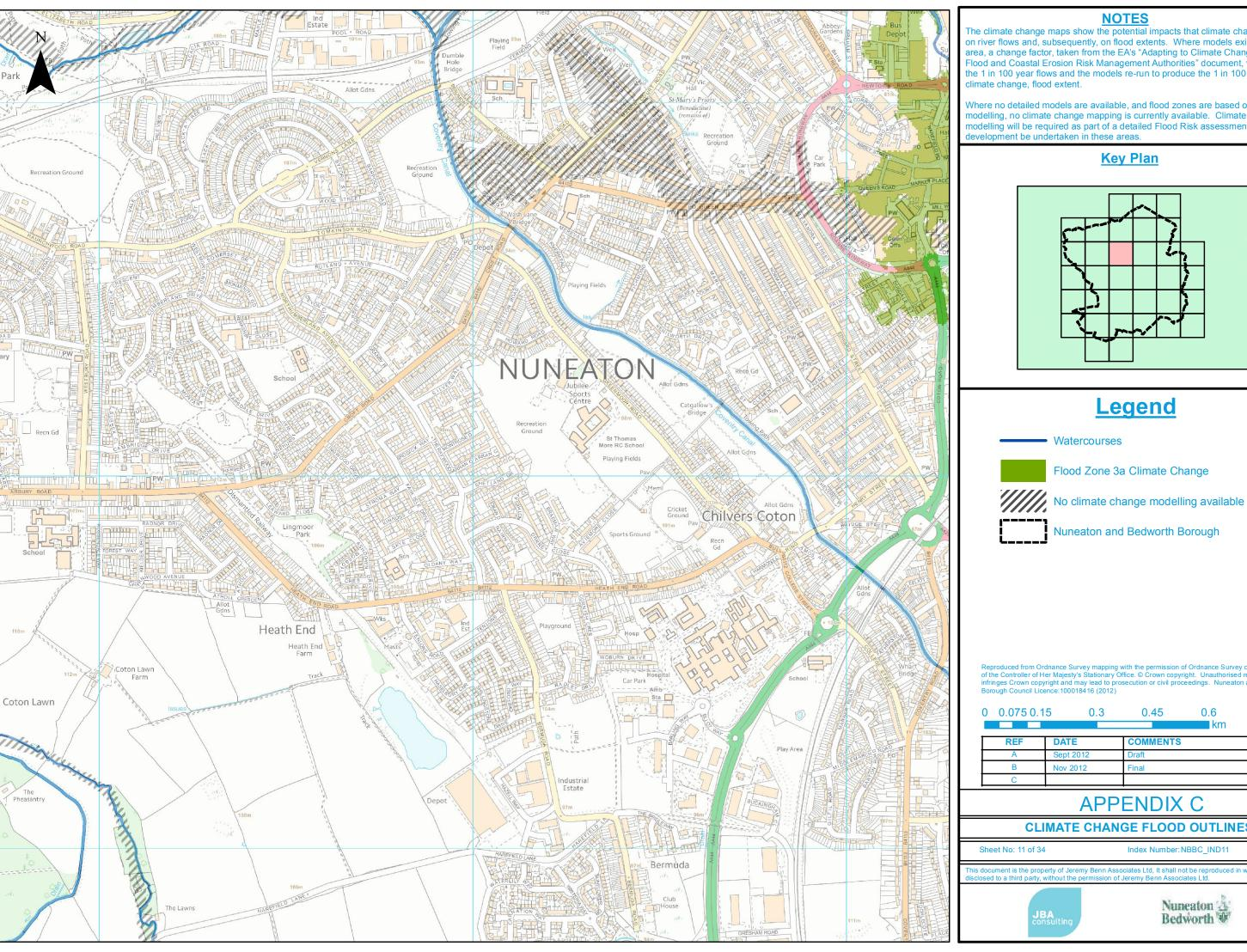
CLIMATE CHANGE FLOOD OUTLINES

Sheet No: 10 of 34

Index Number: NBBC_IND10

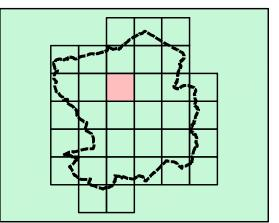






The climate change maps show the potential impacts that climate change may have on river flows and, subsequently, on flood extents. Where models exist in the study area, a change factor, taken from the EA's "Adapting to Climate Change: Advice for Flood and Coastal Erosion Risk Management Authorities" document, was applied to the 1 in 100 year flows and the models re-run to produce the 1 in 100 year, plus

Where no detailed models are available, and flood zones are based on generalised modelling, no climate change mapping is currently available. Climate change modelling will be required as part of a detailed Flood Risk assessment should



Flood Zone 3a Climate Change

Nuneaton and Bedworth Borough

Reproduced from Ordnance Survey mapping with the permission of Ordnance Survey on behalf of the Controller of Her Majesty's Stationary Office. © Crown copyright. Unauthorised reproduction infringes Crown copyright and may lead to prosecution or civil proceedings. Nuneaton and Bedworth Borough Council Licence:100018416 (2012)

0.45 0.6

	REF	DATE	COMMENTS
Ì	Α	Sept 2012	Draft
	В	Nov 2012	Final
	С		

APPENDIX C

CLIMATE CHANGE FLOOD OUTLINES





Offices at

Atherstone

Doncaster

Edinburgh

Haywards Heath

Limerick

Newcastle upon Tyne

Newport

Saltaire

Skipton

Tadcaster

Thirsk

Wallingford

Warrington

Registered Office South Barn Broughton Hall SKIPTON North Yorkshire BD23 3AE

t:+44(0)1756 799919 e:info@jbaconsulting.com

Jeremy Benn Associates Ltd Registered in England 3246693





