



This page is intentionally left blank

Appendix b.doc

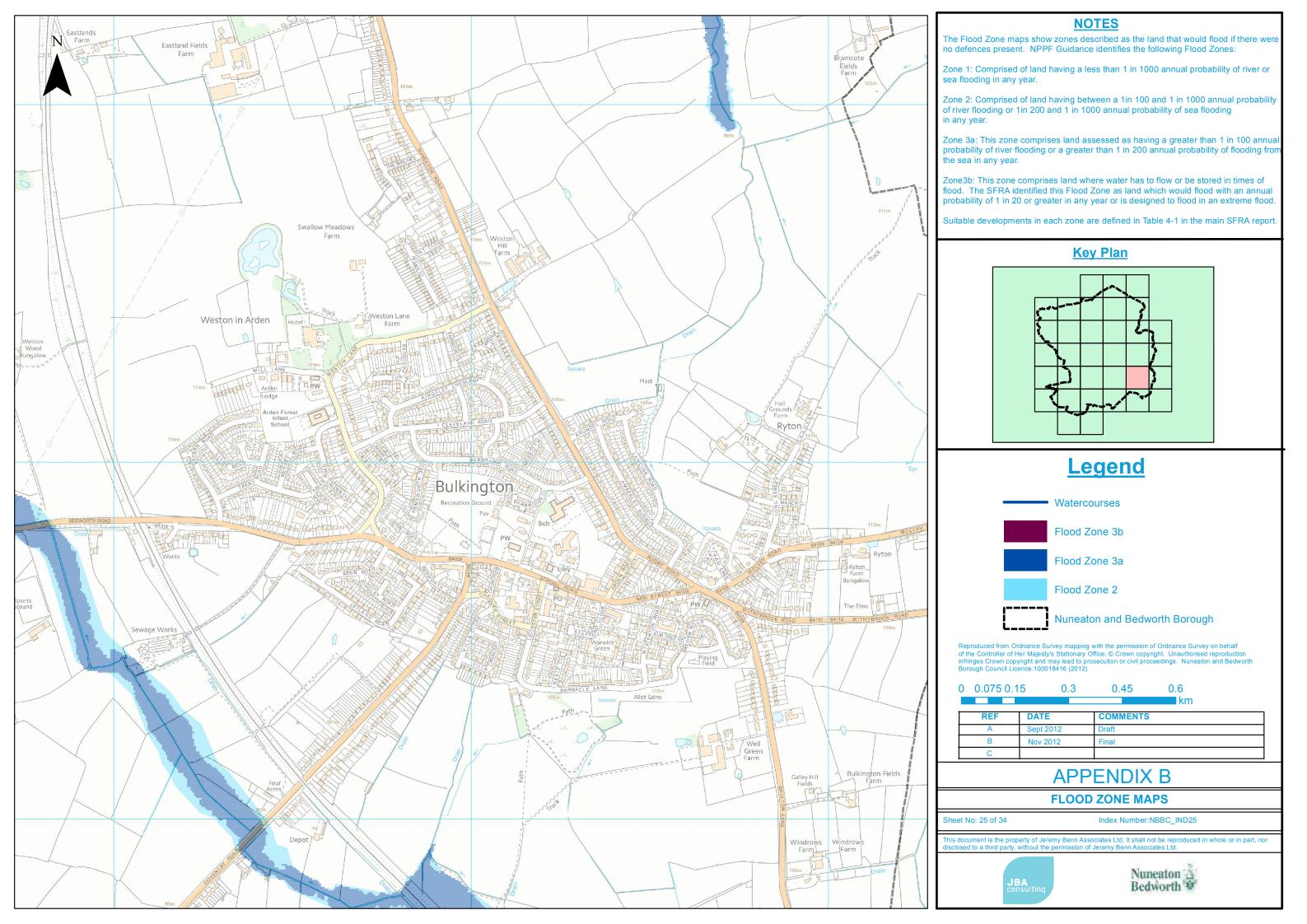


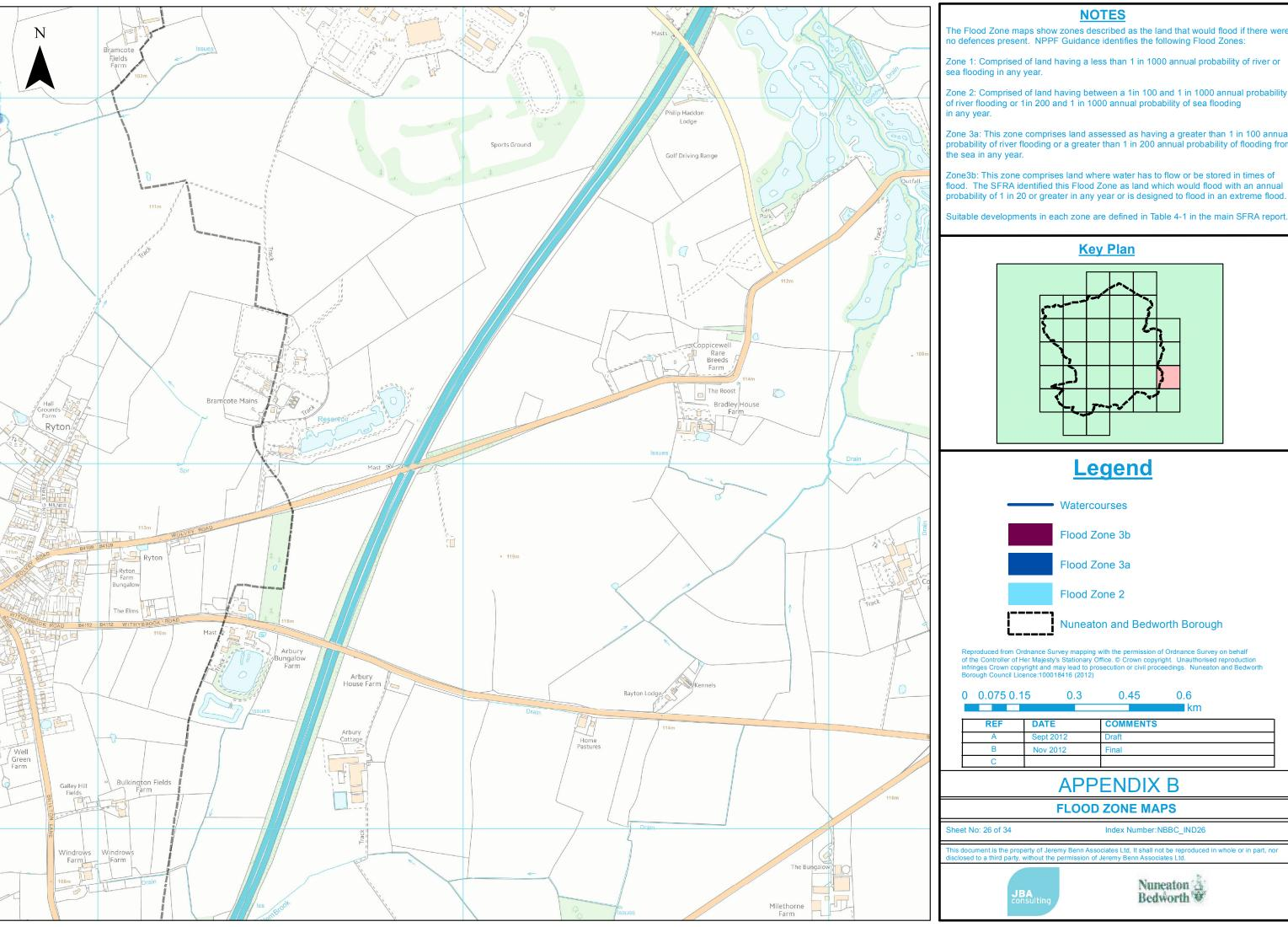
# **B** Flood Zone Mapping

Appendix b.doc



Appendix b.doc





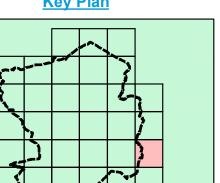
The Flood Zone maps show zones described as the land that would flood if there were no defences present. NPPF Guidance identifies the following Flood Zones:

Zone 1: Comprised of land having a less than 1 in 1000 annual probability of river or

Zone 2: Comprised of land having between a 1in 100 and 1 in 1000 annual probability of river flooding or 1in 200 and 1 in 1000 annual probability of sea flooding

Zone 3a: This zone comprises land assessed as having a greater than 1 in 100 annual probability of river flooding or a greater than 1 in 200 annual probability of flooding from

Zone3b: This zone comprises land where water has to flow or be stored in times of flood. The SFRA identified this Flood Zone as land which would flood with an annual probability of 1 in 20 or greater in any year or is designed to flood in an extreme flood.

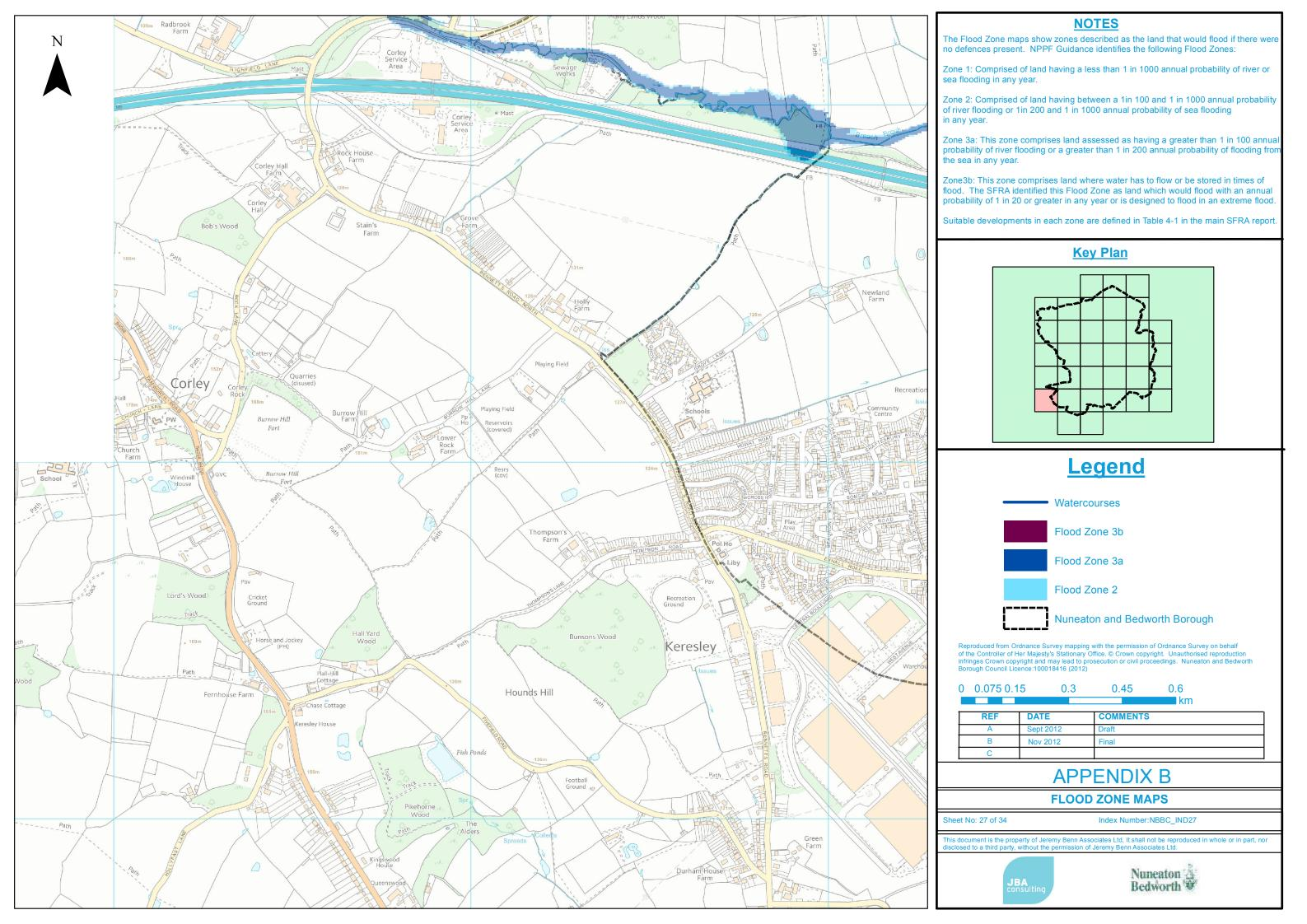


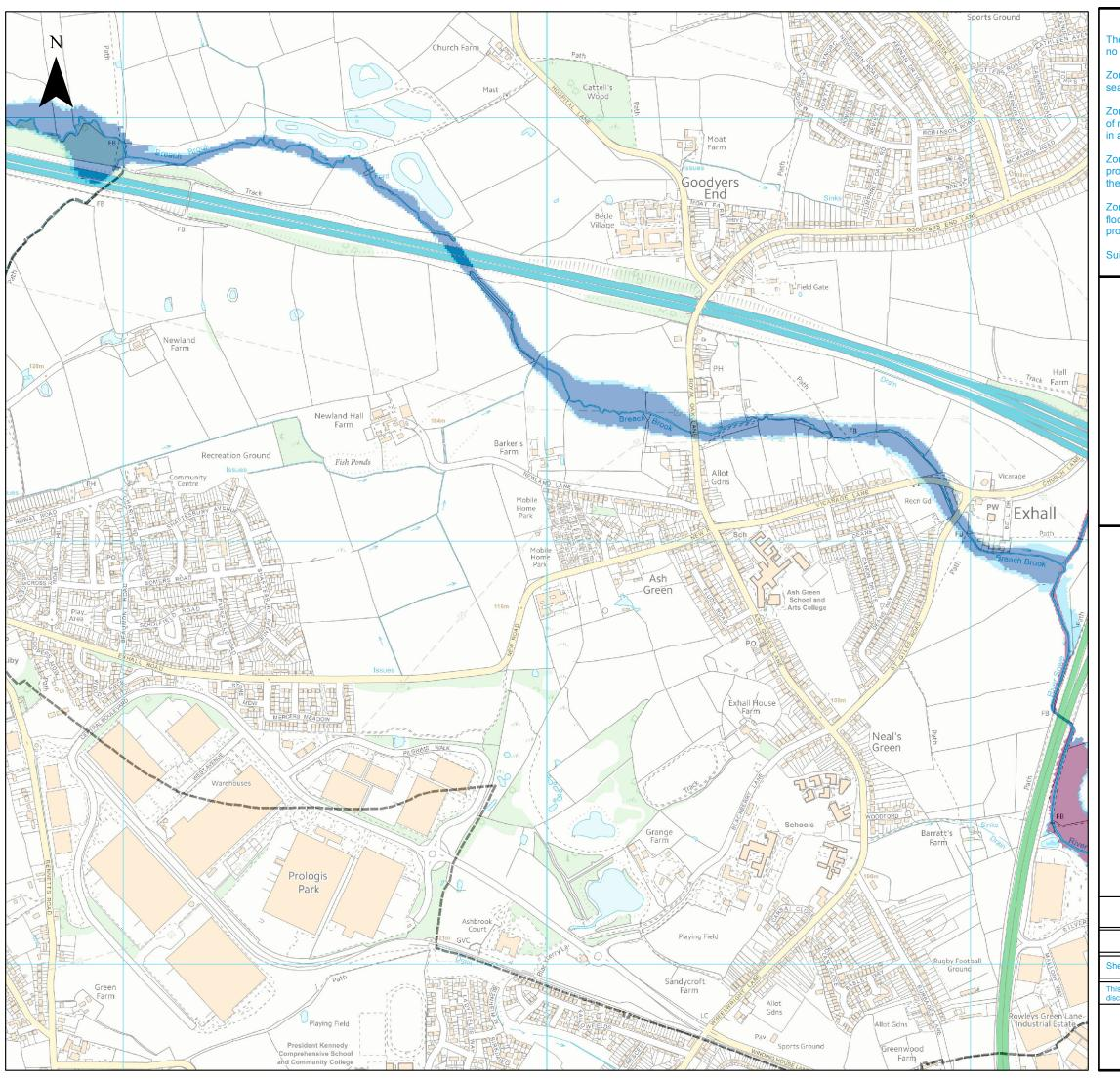
0.6

	REF	DATE	COMMENTS
	Α	Sept 2012	Draft
	В	Nov 2012	Final
Ì	С		

This document is the property of Jeremy Benn Associates Ltd, It shall not be reproduced in whole or in part, nor disclosed to a third party, without the permission of Jeremy Benn Associates Ltd.







### **NOTES**

The Flood Zone maps show zones described as the land that would flood if there were no defences present. NPPF Guidance identifies the following Flood Zones:

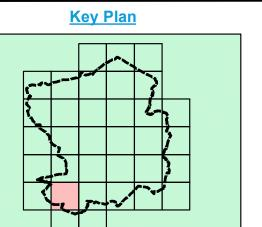
Zone 1: Comprised of land having a less than 1 in 1000 annual probability of river or sea flooding in any year.


Zone 2: Comprised of land having between a 1in 100 and 1 in 1000 annual probability of river flooding or 1in 200 and 1 in 1000 annual probability of sea flooding in any year.

Zone 3a: This zone comprises land assessed as having a greater than 1 in 100 annual probability of river flooding or a greater than 1 in 200 annual probability of flooding from the sea in any year

Zone3b: This zone comprises land where water has to flow or be stored in times of flood. The SFRA identified this Flood Zone as land which would flood with an annual probability of 1 in 20 or greater in any year or is designed to flood in an extreme flood.

Suitable developments in each zone are defined in Table 4-1 in the main SFRA report.





Reproduced from Ordnance Survey mapping with the permission of Ordnance Survey on behalf of the Controller of Her Majesty's Stationary Office. © Crown copyright. Unauthorised reproduction infringes Crown copyright and may lead to prosecution or civil proceedings. Nuneaton and Bedworth Borough Council Licence:100018416 (2012)

0 0.075 0.15 0.3 0.45 0.6

	km		
REF	DATE	COMMENTS	
Α	Sept 2012	Draft	
В	Nov 2012	Final	
С			

## **APPENDIX B**

### **FLOOD ZONE MAPS**

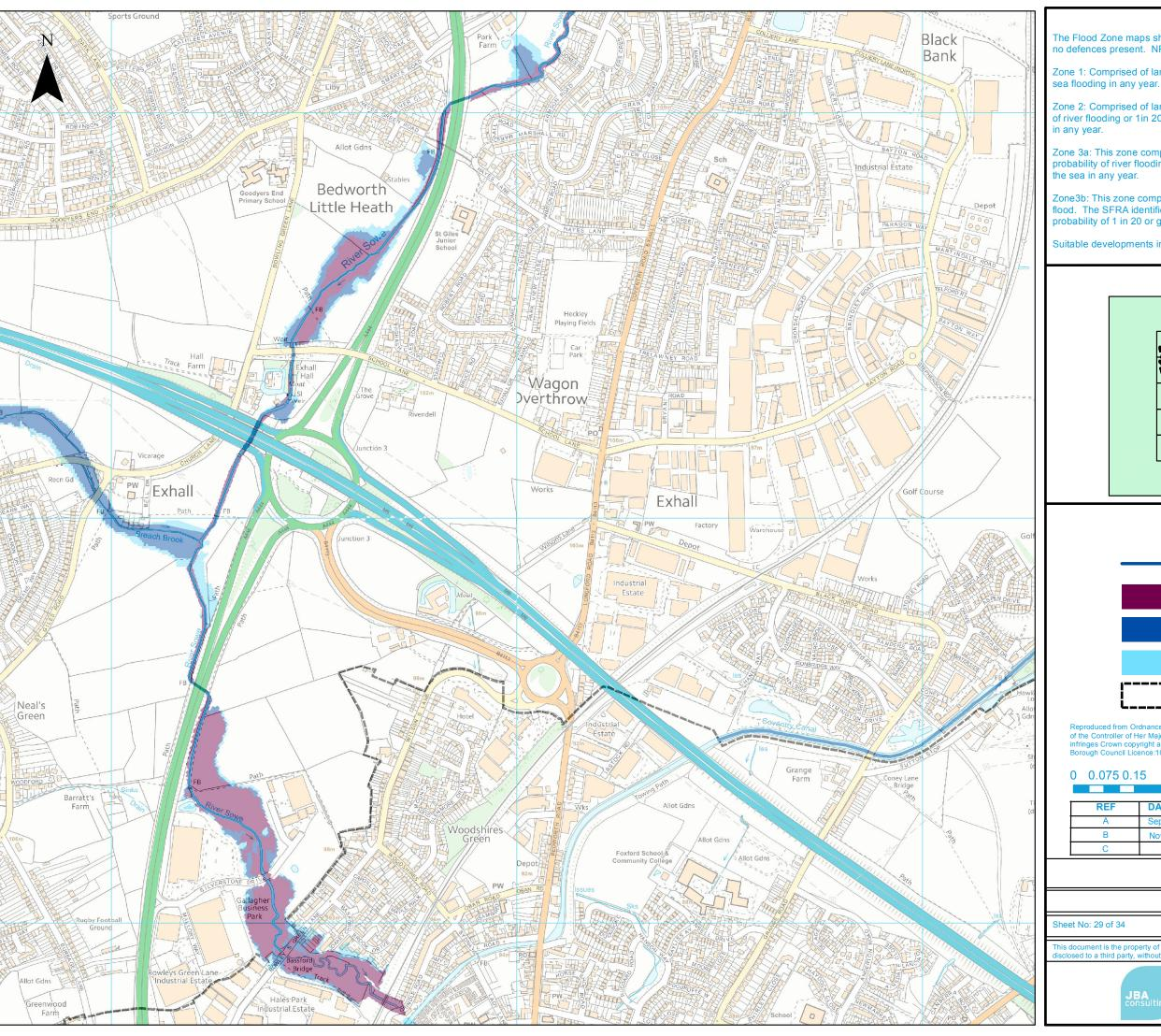
Sheet No: 28 of 34

Index Number: NBBC\_IND28

This document is the property of Jeremy Benn Associates Ltd, It shall not be reproduced in whole or in part, nor disclosed to a third party, without the permission of Jeremy Benn Associates Ltd.



Nuneaton & Bedworth



#### **NOTES**

The Flood Zone maps show zones described as the land that would flood if there were no defences present. NPPF Guidance identifies the following Flood Zones:

Zone 1: Comprised of land having a less than 1 in 1000 annual probability of river or

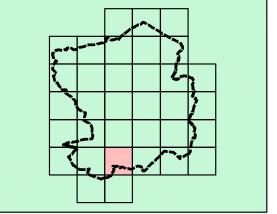
Zone 2: Comprised of land having between a 1in 100 and 1 in 1000 annual probability of river flooding or 1in 200 and 1 in 1000 annual probability of sea flooding

Zone 3a: This zone comprises land assessed as having a greater than 1 in 100 annual probability of river flooding or a greater than 1 in 200 annual probability of flooding from

Zone3b: This zone comprises land where water has to flow or be stored in times of flood. The SFRA identified this Flood Zone as land which would flood with an annual probability of 1 in 20 or greater in any year or is designed to flood in an extreme flood.

Suitable developments in each zone are defined in Table 4-1 in the main SFRA report.





## **Legend**

Watercourses

Flood Zone 3b

Flood Zone 3a

Flood Zone 2

0.3

0.45

Nuneaton and Bedworth Borough

Reproduced from Ordnance Survey mapping with the permission of Ordnance Survey on behalf of the Controller of Her Majesty's Stationary Office. © Crown copyright. Unauthorised reproduction infringes Crown copyright and may lead to prosecution or civil proceedings. Nuneaton and Bedworth Borough Council Licence:100018416 (2012)

•	REF	DATE	COMMENTS
	Α	Sept 2012	Draft
	В	Nov 2012	Final
	С		

### **APPENDIX B**

### **FLOOD ZONE MAPS**

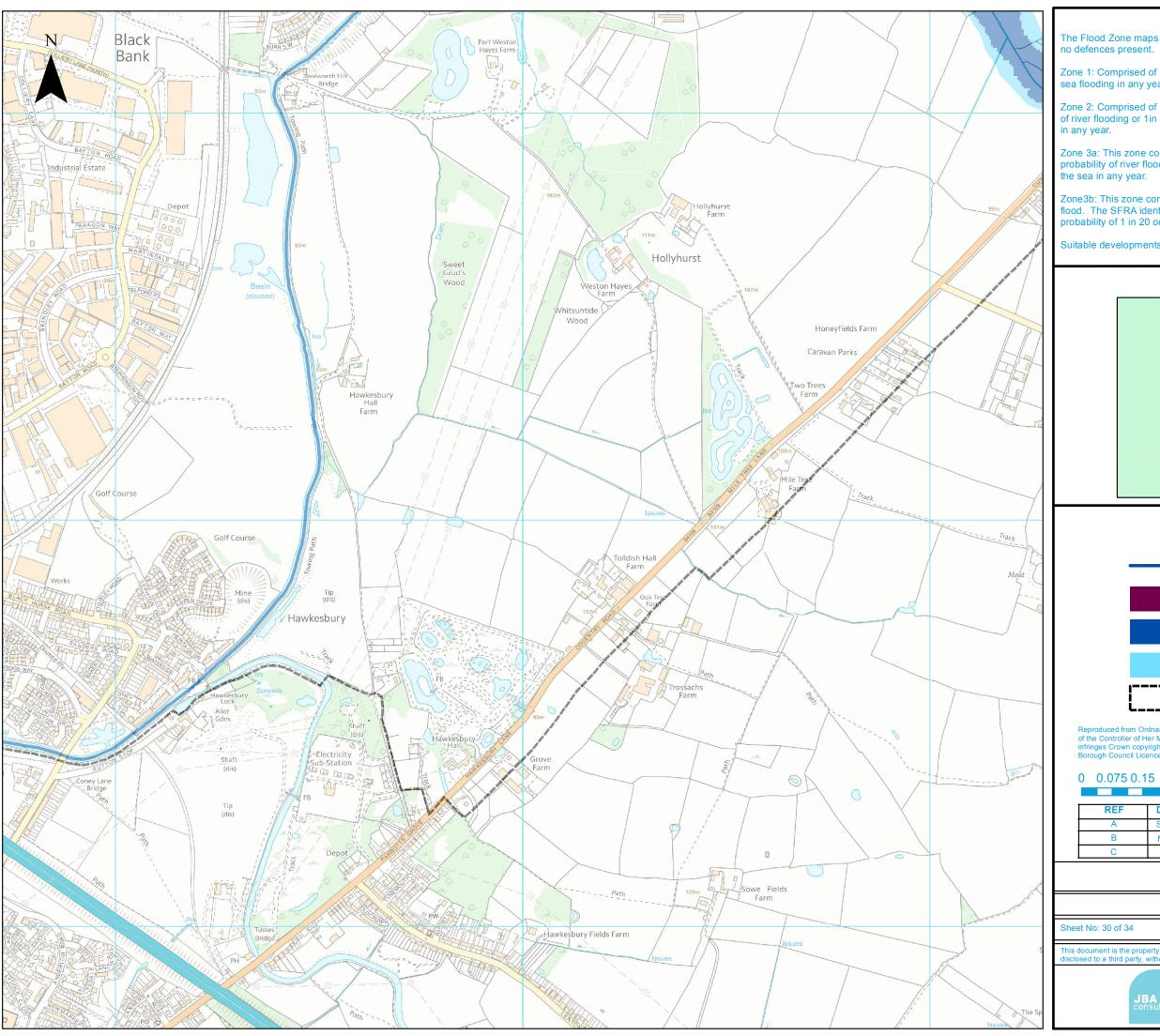
Index Number: NBBC IND29

This document is the property of Jeremy Benn Associates Ltd, It shall not be reproduced in whole or in part, nor disclosed to a third party, without the permission of Jeremy Benn Associates Ltd.





0.6



#### **NOTES**

The Flood Zone maps show zones described as the land that would flood if there were no defences present. NPPF Guidance identifies the following Flood Zones:

Zone 1: Comprised of land having a less than 1 in 1000 annual probability of river or sea flooding in any year.

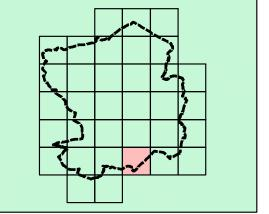
Zone 2: Comprised of land having between a 1in 100 and 1 in 1000 annual probability of river flooding or 1in 200 and 1 in 1000 annual probability of sea flooding

Zone 3a: This zone comprises land assessed as having a greater than 1 in 100 annual probability of river flooding or a greater than 1 in 200 annual probability of flooding from the sea in any year.

Zone3b: This zone comprises land where water has to flow or be stored in times of flood. The SFRA identified this Flood Zone as land which would flood with an annual probability of 1 in 20 or greater in any year or is designed to flood in an extreme flood.

Suitable developments in each zone are defined in Table 4-1 in the main SFRA report.





### **Legend**

Watercourses

Flood Zone 3b

Flood Zone 3a

Flood Zone 2

0.3

0.45

Nuneaton and Bedworth Borough

Reproduced from Ordnance Survey mapping with the permission of Ordnance Survey on behalf of the Controller of Her Majesty's Stationary Office. © Crown copyright. Unauthorised reproduction infringes Crown copyright and may lead to prosecution or civil proceedings. Nuneaton and Bedworth Borough Council Licence:100018416 (2012)

DATE COMMENTS Nov 2012

### **APPENDIX B**

### **FLOOD ZONE MAPS**

Sheet No: 30 of 34

Index Number: NBBC IND30

This document is the property of Jeremy Benn Associates Ltd, It shall not be reproduced in whole or in part, nor disclosed to a third party, without the permission of Jeremy Benn Associates Ltd.





0.6



Offices at

**Atherstone** 

**Doncaster** 

**Edinburgh** 

**Haywards Heath** 

Limerick

**Newcastle upon Tyne** 

**Newport** 

**Saltaire** 

**Skipton** 

**Tadcaster** 

**Thirsk** 

Wallingford

Warrington

Registered Office South Barn Broughton Hall SKIPTON North Yorkshire BD23 3AE

t:+44(0)1756 799919 e:info@jbaconsulting.com

Jeremy Benn Associates Ltd Registered in England 3246693





