JBA consulting

Nuneaton and Bedworth Borough Council Strategic Flood Risk Assessment - Level 2

Appendix B: Flood Zone Mapping

NBBC_IND17 to NBBC_IND24

November 2012

Nuneaton and Bedworth Borough Council Town Hall Coton Road NUNEATON Warwickshire CV11 5AA

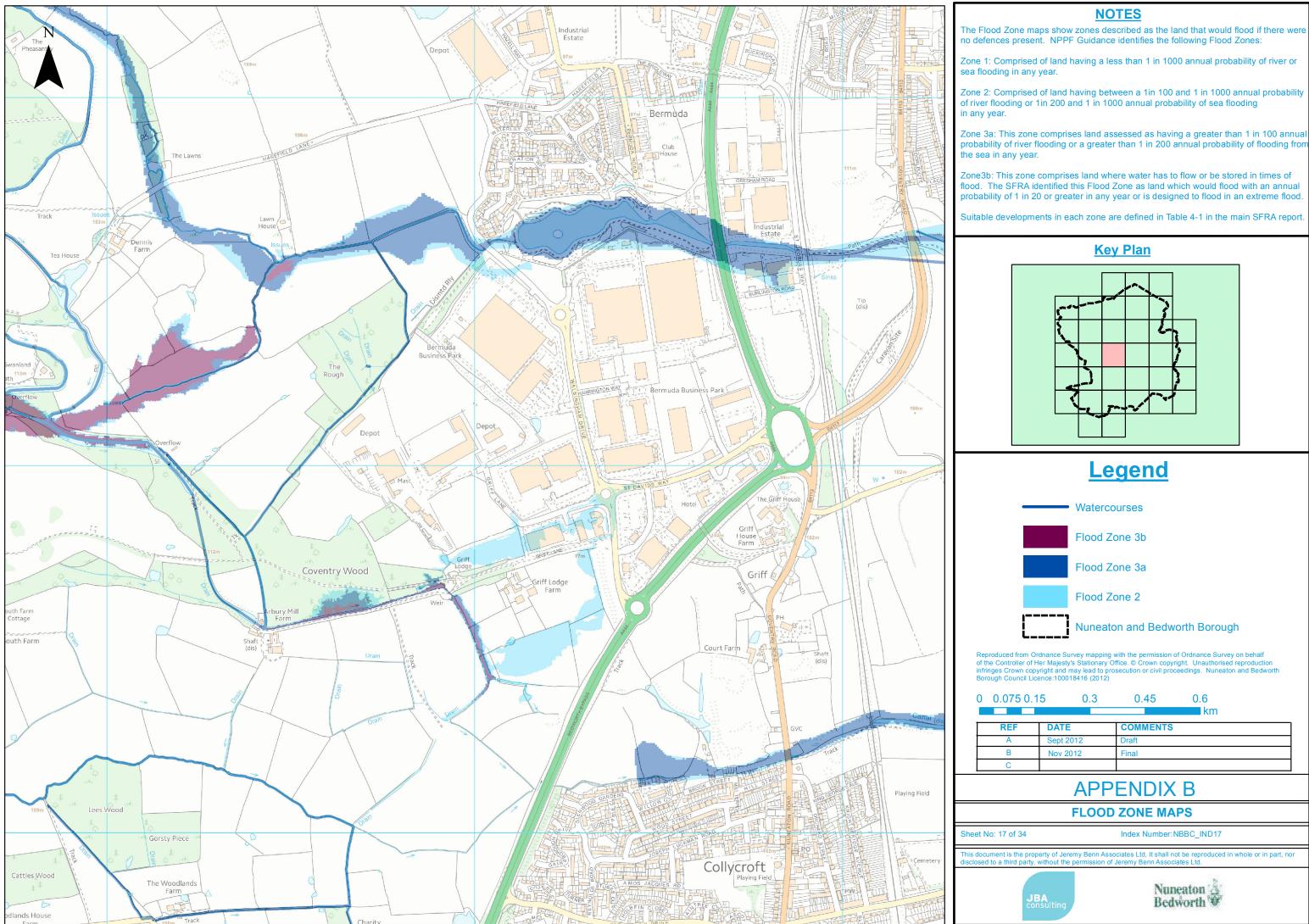


This page is intentionally left blank

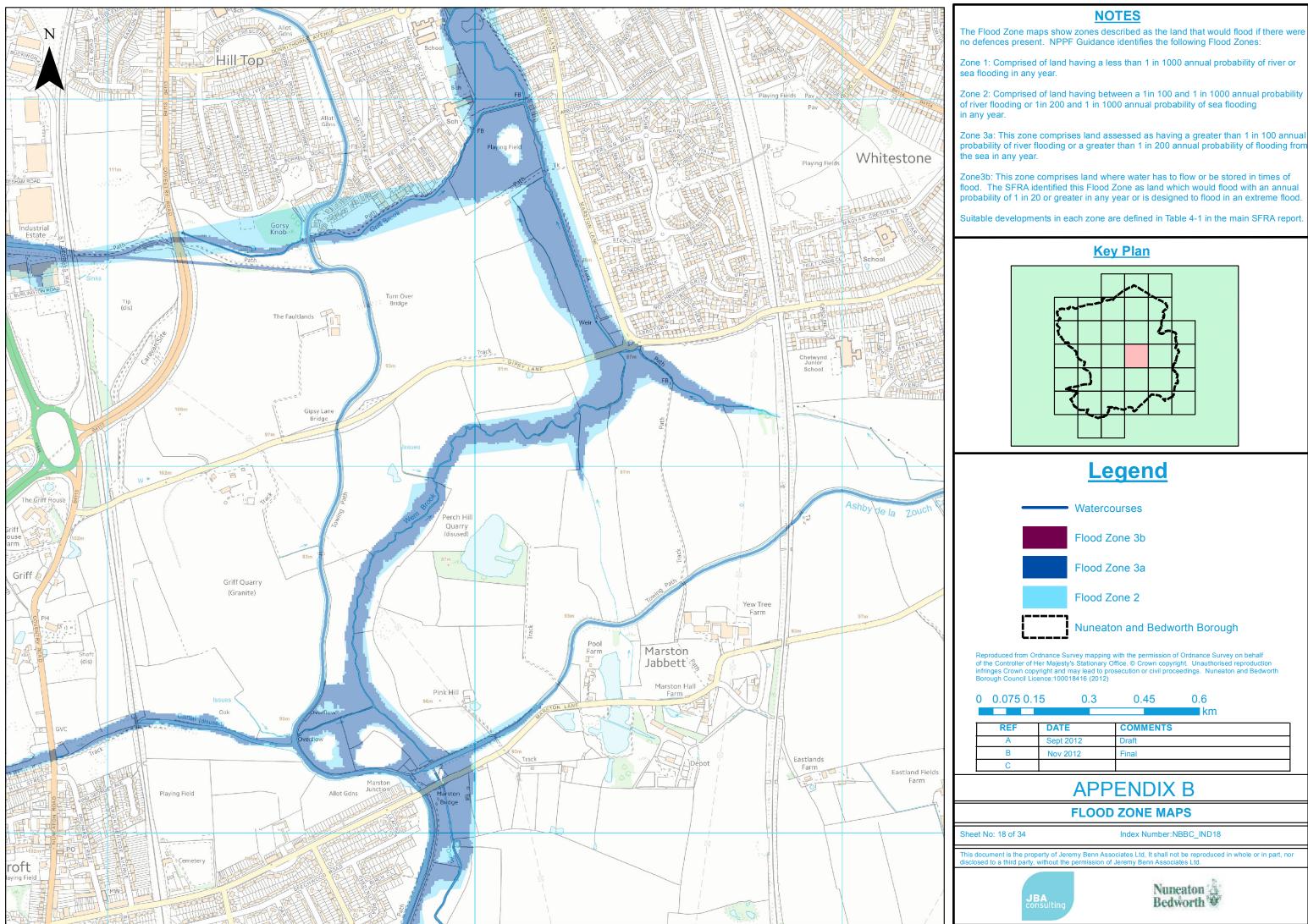


B Flood Zone Mapping

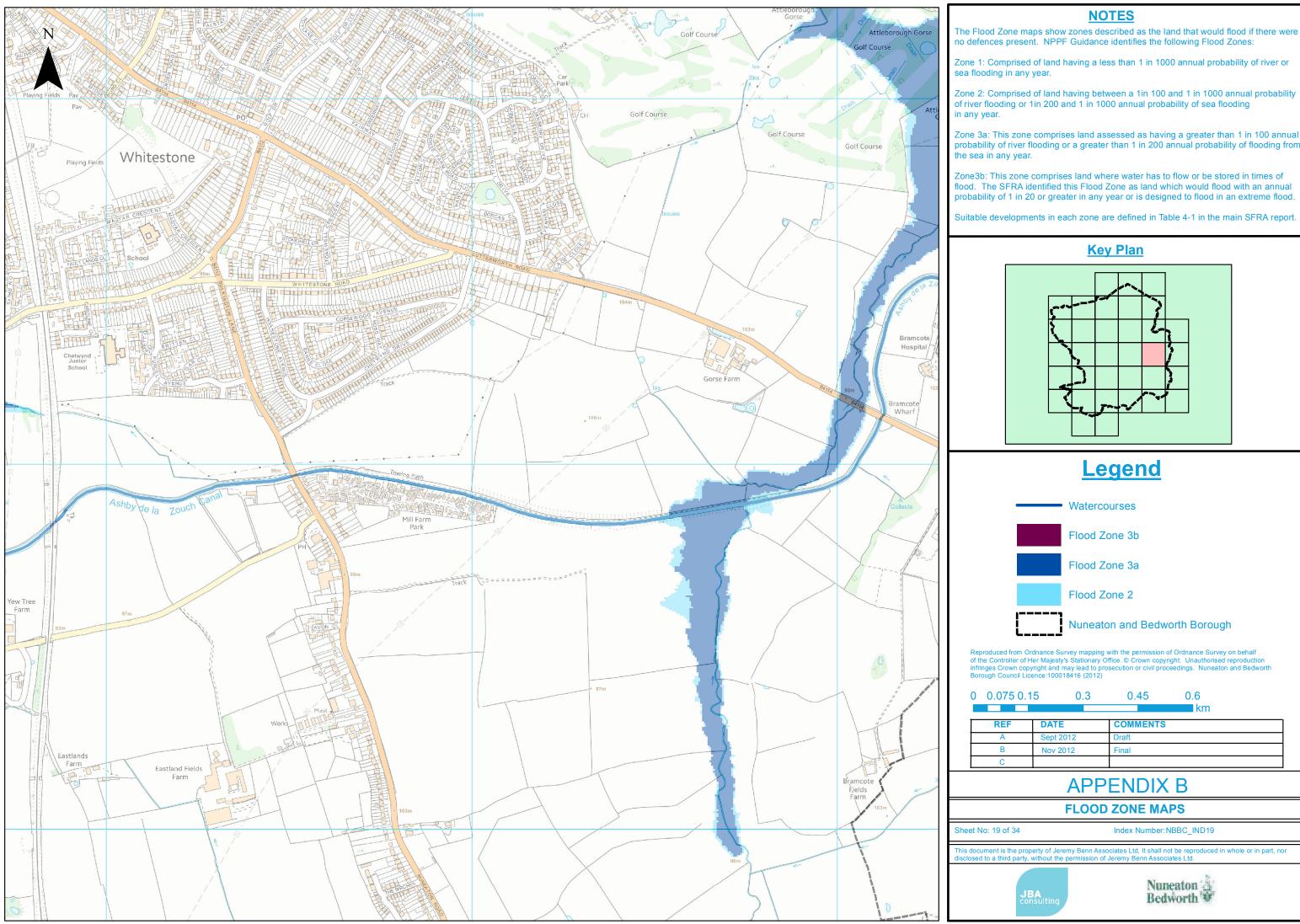




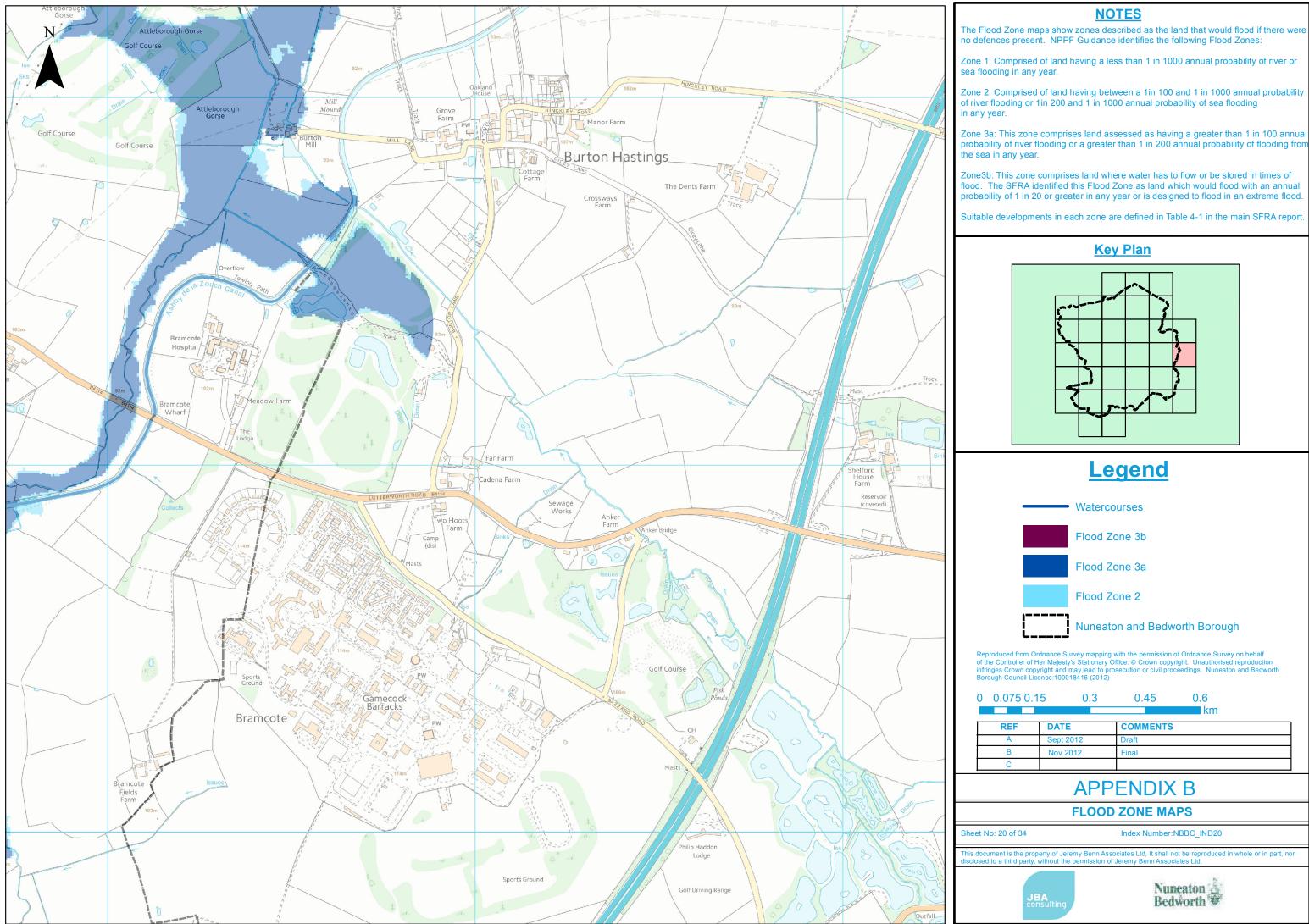
0 75 0.1	15 0.3	0.45	0.6	
	DATE	COMMENTS	km	ı
A	Sept 2012	Draft		
В	Nov 2012	Final		
С				



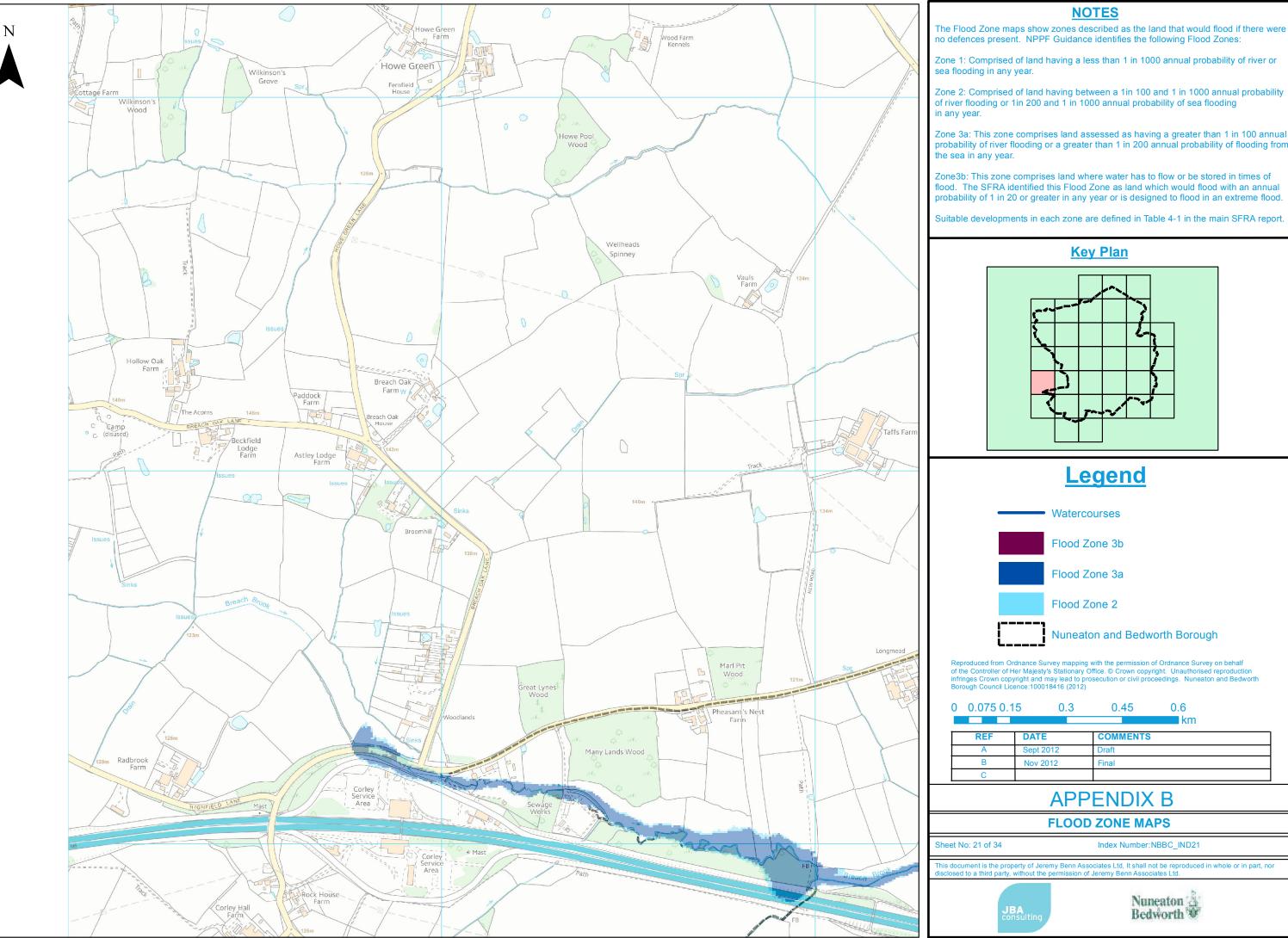
075 0.	15 0.3	0.45	0.6	
			km	
REF	DATE	COMMENTS		
А	Sept 2012	Draft		
В	Nov 2012	Final		
С				



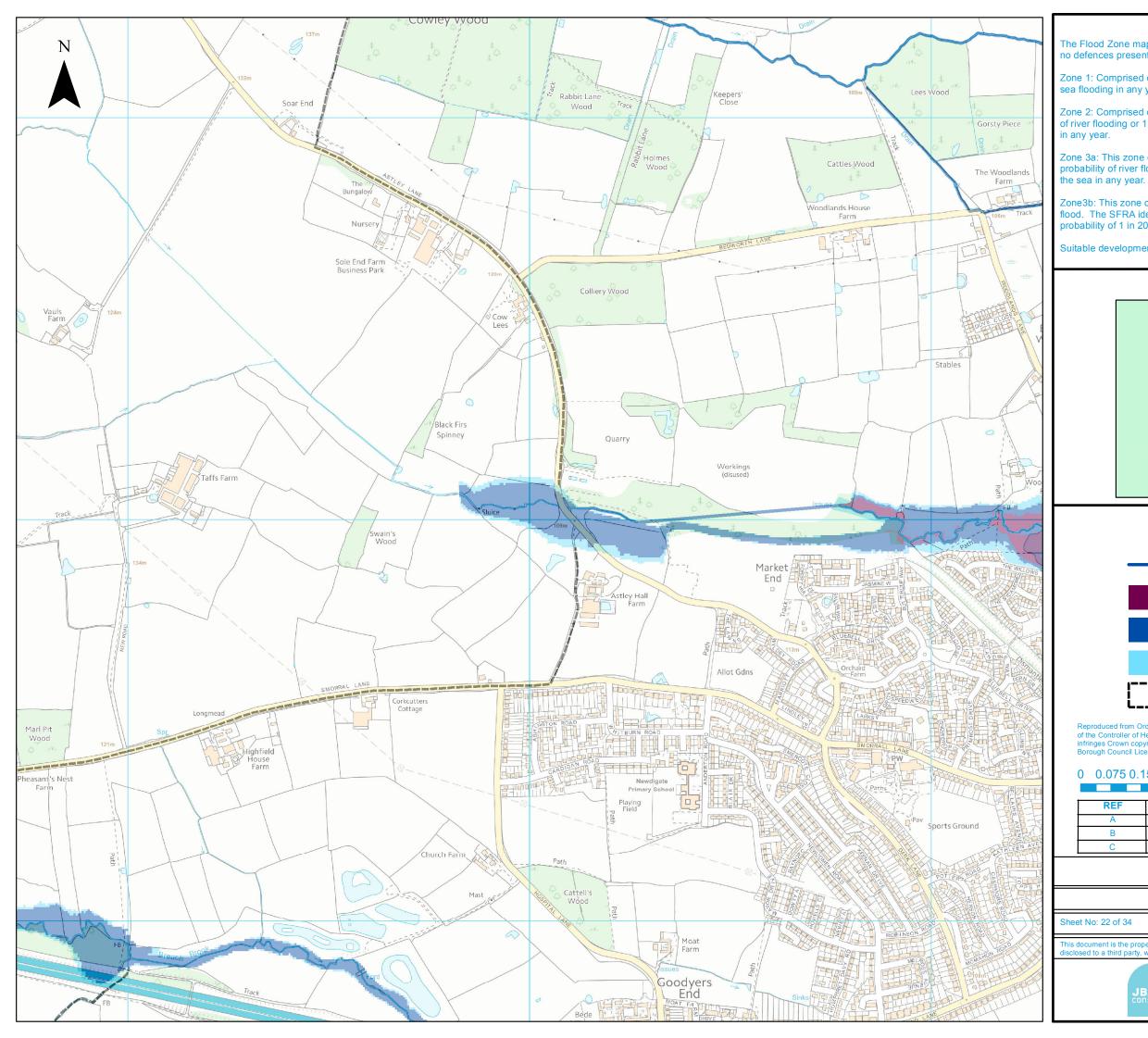
075 0.	15 0.3	0.45	0.6	
			km	
REF	DATE	COMMENTS		
А	Sept 2012	Draft		
В	Nov 2012	Final		
С				



075 0.	15 0.3	0.45	0.6	
			km	
REF	DATE	COMMENTS		
А	Sept 2012	Draft		
В	Nov 2012	Final		
С				



075 0.	15 0.3	0.45	0.6	
			km	
REF	DATE	COMMENTS		
А	Sept 2012	Draft		
В	Nov 2012	Final		
С				



NOTES

The Flood Zone maps show zones described as the land that would flood if there were no defences present. NPPF Guidance identifies the following Flood Zones:

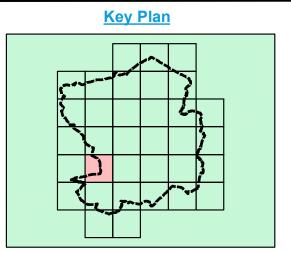
Zone 1: Comprised of land having a less than 1 in 1000 annual probability of river or sea flooding in any year.

Zone 2: Comprised of land having between a 1in 100 and 1 in 1000 annual probability of river flooding or 1in 200 and 1 in 1000 annual probability of sea flooding

Zone 3a: This zone comprises land assessed as having a greater than 1 in 100 annual probability of river flooding or a greater than 1 in 200 annual probability of flooding from

Zone3b: This zone comprises land where water has to flow or be stored in times of flood. The SFRA identified this Flood Zone as land which would flood with an annual probability of 1 in 20 or greater in any year or is designed to flood in an extreme flood.

Suitable developments in each zone are defined in Table 4-1 in the main SFRA report.







Reproduced from Ordnance Survey mapping with the permission of Ordnance Survey on behalf of the Controller of Her Majesty's Stationary Office. © Crown copyright. Unauthorised reproduction infringes Crown copyright and may lead to prosecution or civil proceedings. Nuneaton and Bedworth Borough Council Licence:100018416 (2012)

075 0.1	5 0.3	0.45	0.6	
			km	
REF	DATE	COMMENTS		
А	Sept 2012	Draft		
В	Nov 2012	Final		
С				

APPENDIX B

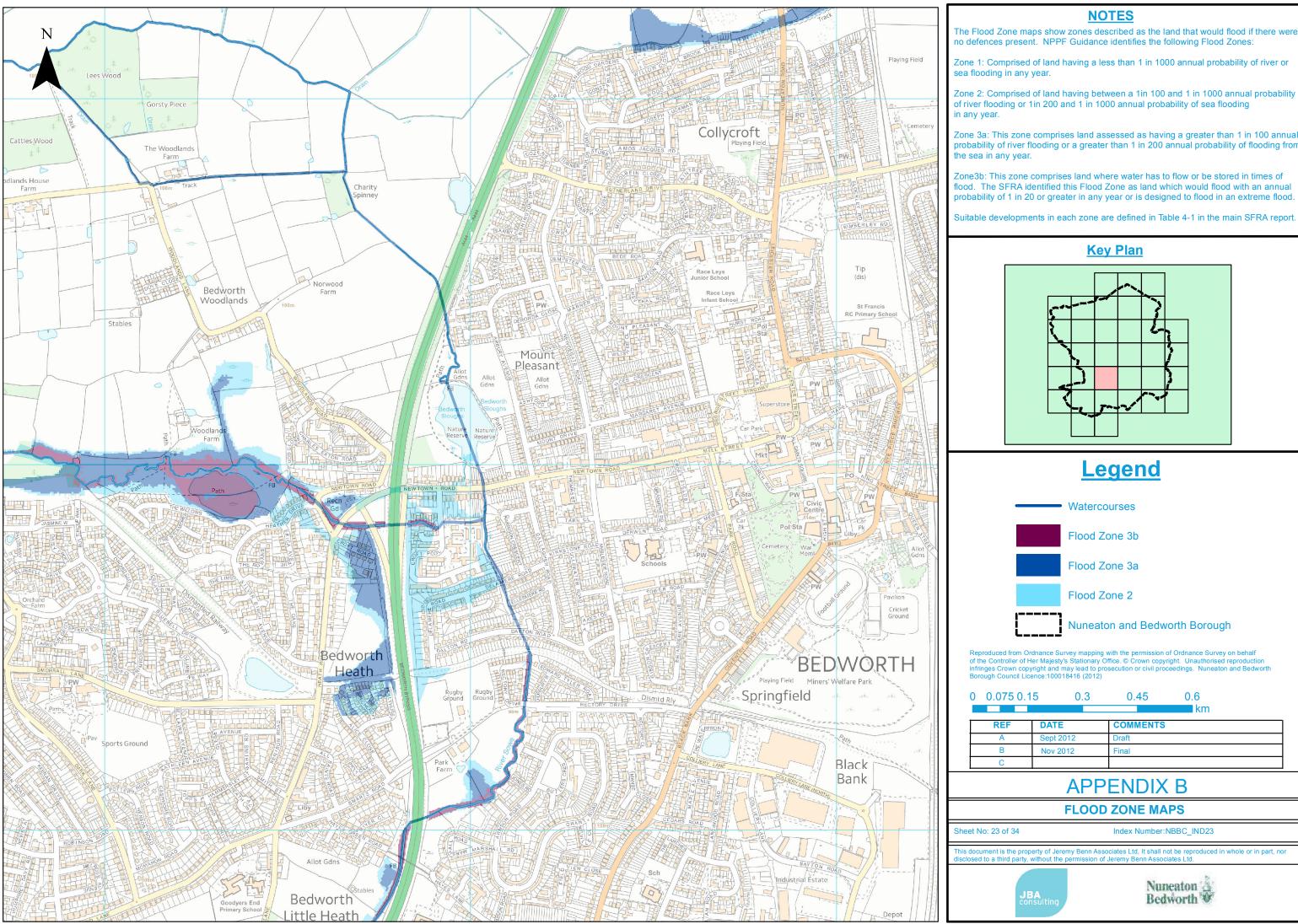
FLOOD ZONE MAPS

Index Number:NBBC IND22

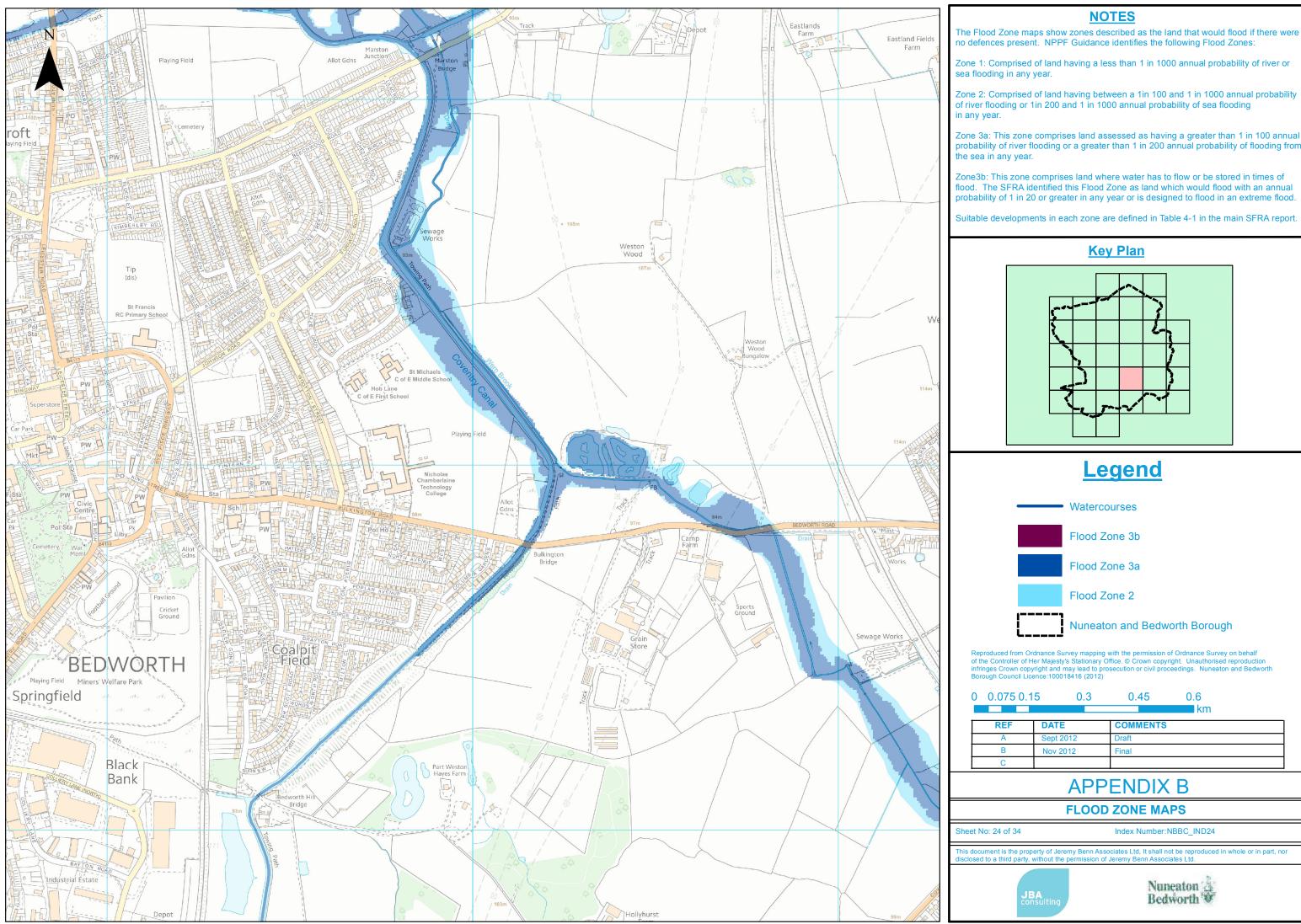
This document is the property of Jeremy Benn Associates Ltd, It shall not be reproduced in whole or in part, nor disclosed to a third party, without the permission of Jeremy Benn Associates Ltd.







075 0.1	5 0.3	0.45	0.6	
			km	
REF	DATE	COMMENTS		
А	Sept 2012	Draft		
В	Nov 2012	Final		
С				



075 0.1	5 0.3	0.45	0.6	
			km	
REF	DATE	COMMENTS		
А	Sept 2012	Draft		
В	Nov 2012	Final		
С				



Offices at

Atherstone

Doncaster

Edinburgh

Haywards Heath

Limerick

Newcastle upon Tyne

Newport

Saltaire

Skipton

Tadcaster

Thirsk

Wallingford

Warrington

Registered Office South Barn Broughton Hall SKIPTON North Yorkshire BD23 3AE

t:+44(0)1756 799919 e:info@jbaconsulting.com

Jeremy Benn Associates Ltd Registered in England 3246693







Visit our website www.jbaconsulting.com