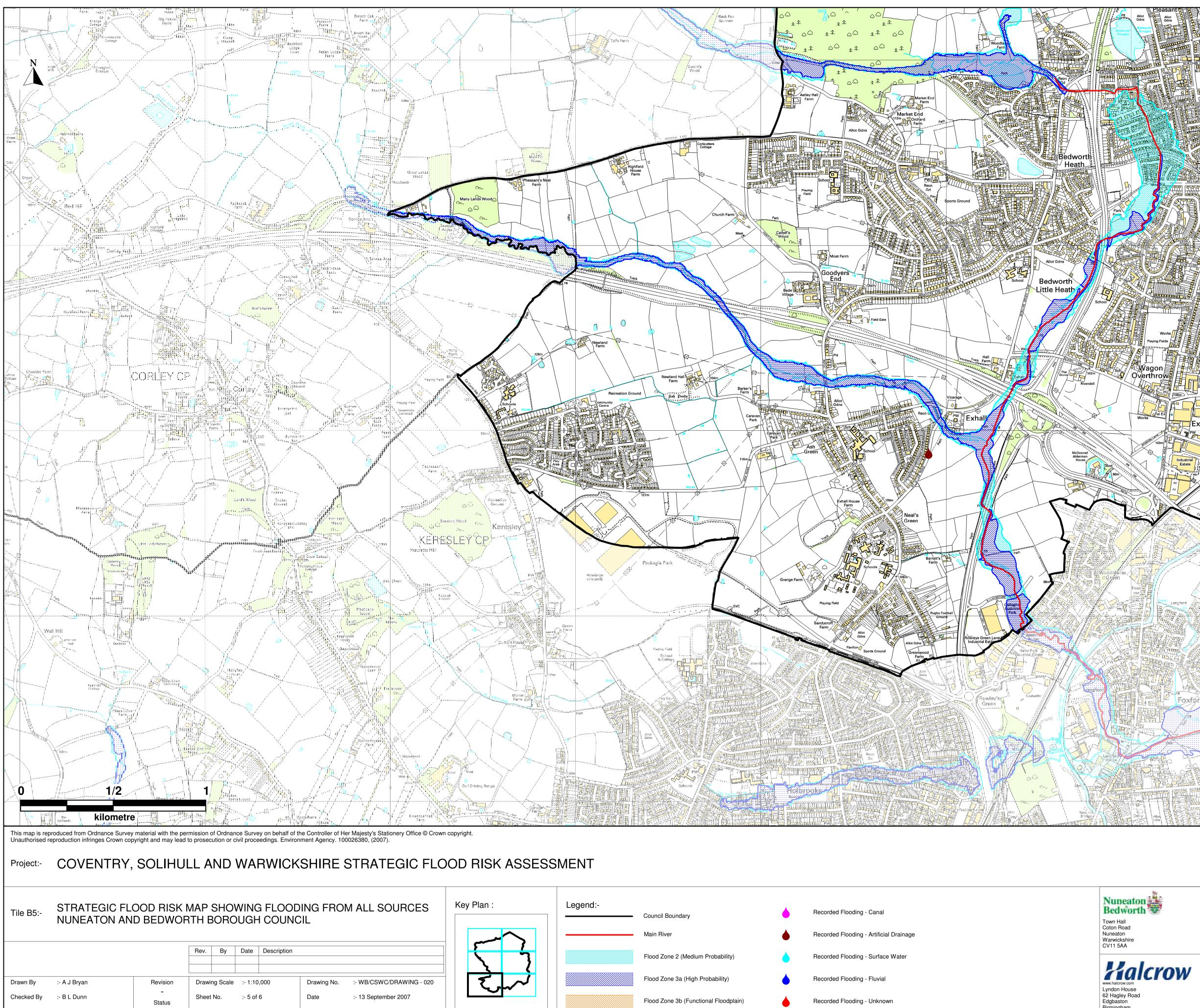


7	Legend:-	Council Boundary		Recorded Flooding - Canal	Nuneaton Bedworth
		Main River	•	Recorded Flooding - Artificial Drainage	Town Hall Coton Road Nuneaton Warwickshire CV11 5AA
		Flood Zone 2 (Medium Probability)	•	Recorded Flooding - Surface Water	
		Flood Zone 3a (High Probability)	•	Recorded Flooding - Fluvial	www.halcrow.com Lyndon House
		Flood Zone 3b (Functional Floodplain)	٢	Recorded Flooding - Unknown	62 Hagley Road Edgbaston Birmingham B16 8PE

V	flood Risk Inerability assification	Essential Infrastructure	Water Compatible	Highly Vulnerable	More Vulnerable	Less Vulnerable
	Zone 1	✓	~	√	~	~
Zone	Zone 2	~	~	Exception Test Required	~	~
Flood	Zone 3a	Exception Test Required	~	×	Exception Test Required	~
	Zone 3b "functional floodplain"	Exception Test Required	~	×	×	×

Essential Infrastructure	 Essential transport infrastructure (including mass evacuation routes) which has to cross the area at risk, and strategic utility infrastructure, including electricity generating power stations and grid and primary substations.
Highly Vulnerable	 Police stations, Ambulance stations and Fire stations and Command Centres and telecommunications installations required to be operational during flooding. Emergency dispersal points. Basement dwellings. Caravans, mobile homes and park homes intended for permanent residential use. Installations requiring hazardous substances consent.19
More Vulnerable	 Hospitals. Residential institutions such as residential care homes, children's homes, social services homes, prisons and hostels. Buildings used for: dwelling houses; student halls of residence; drinking establishments; nightcubs; and hotels. Non-residential uses for health services, nurseries and educational establishments. Landfill and sites used for waste management facilities for hazardous waste.20 Sites used for holiday or short-let caravans and camping, subject to a specific warning and evacuation plan.
Less Vulnerable	 Buildings used for: shops; financial, professional and other services restaurants and cafes; hot food takeaways; offices; general industry; storage and distribution; non-residential institutions not included in 'more vulnerable'; and assembly and leisure. Land and buildings used for agriculture and forestry. Waste treatment (except landfill and hazardous waste facilities). Minerals working and processing (except for sand and gravel working). Water treatment plants. Sewage treatment plants (if adequate pollution control measures are in place).
Water-compatible Development	 Flood control infrastructure. Water transmission infrastructure and pumping stations. Sewage transmission infrastructure and pumping stations. Sand and gravel workings. Docks, marinas and wharves. Navigation facilities. MOD defence installations. Ship building, repairing and dismantling, dockside fish processing and refrigeration and compatible activities requiring a waterside location. Water-based recreation (excluding sleeping accommodation). Lifeguard and coastguard stations. Amenity open space, nature conservation and biodiversity, outdoor sports and recreation and essential facilities such as changing rooms. Essential ancillary sleeping or residential accommodation for staff required by uses in this category, subject to a specific warning and evacuation plan.



Approved By :- J R Parkin

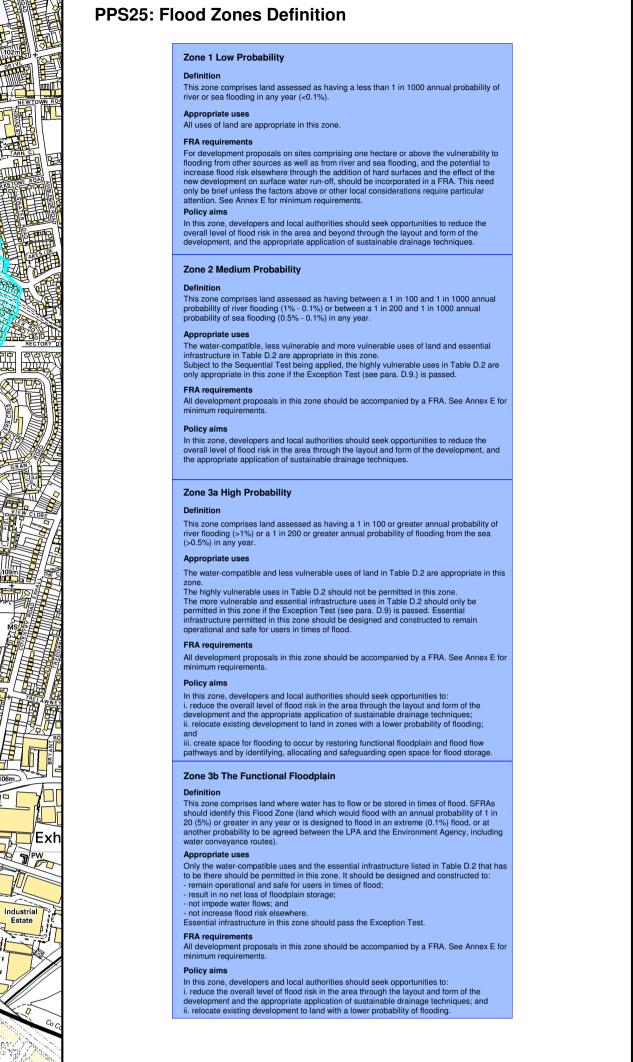
Plot Scale

DRAFT

:- 1:1 @ A1

Issuing Office :- Birmingham

1	Legend:-	Council Boundary	•	Recorded Flooding - Canal	Nuneaton Bedworth
		Main River	٢	Recorded Flooding - Artificial Drainage	Town Hall Coton Road Nuneaton Warwickshire CV11 5AA
		Flood Zone 2 (Medium Probability)	6	Recorded Flooding - Surface Water	
		Flood Zone 3a (High Probability)		Recorded Flooding - Fluvial	www.halcrow.com Lyndon House
		Flood Zone 3b (Functional Floodplain)		Recorded Flooding - Unknown	62 Hagley Road Edgbaston Birmingham B16 8PE



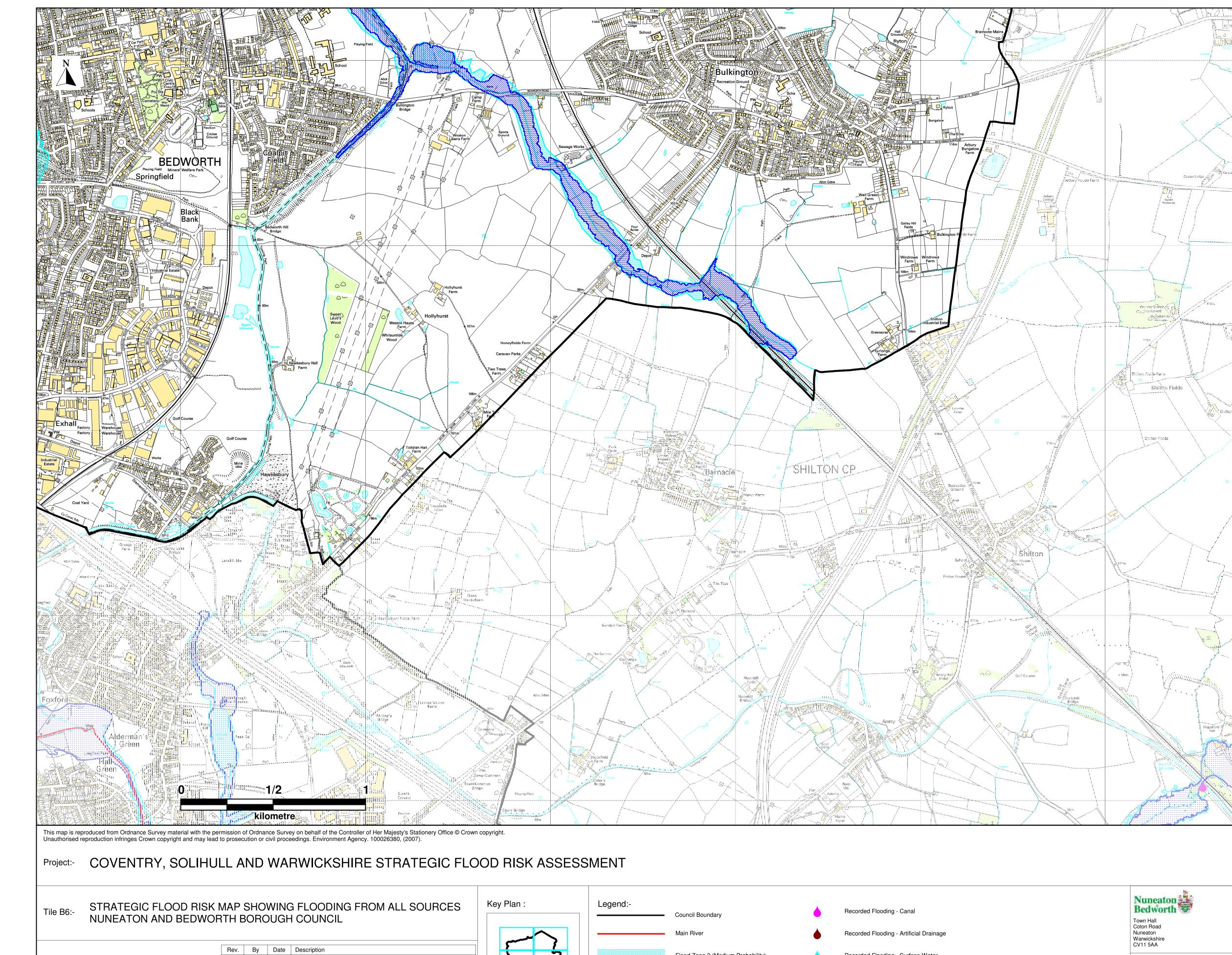
PPS25: Flood Risk Vulnerability and Flood Zone "Compatibility"

lood Risk Inerability ssification	Essential Infrastructure	Water Compatible	Highly Vulnerable	More Vulnerable	Less Vulnerable
Zone 1	~	√	√	~	~
Zone 2	~	~	Exception Test Required	~	~
Zone 3a	Exception Test Required	~	×	Exception Test Required	~
Zone 3b "functional floodplain"	Exception Test Required	~	×	×	×
	Inerability ssification Zone 1 Zone 2 Zone 3a Zone 3b "functional	Infrastructure Infrastructure	Infrastructure Compatible Infrastructure Compatible Zone 1 ✓ Zone 2 ✓ Zone 3a Exception Test Required Zone 3b Exception Test Infrastructure ✓	Inerability ssificationInfrastructureCompatibleVulnerableZone 1Image: CompatibleImage: CompatibleImage: CompatibleImage: CompatibleZone 2Image: CompatibleImage: CompatibleImage: CompatibleImage: CompatibleZone 2Image: CompatibleImage: CompatibleImage: CompatibleImage: CompatibleZone 3aException Test RequiredImage: CompatibleImage: CompatibleImage: CompatibleZone 3bException Test Image: CompatibleImage: CompatibleImage: CompatibleImage: CompatibleZone 3bException TestImage: Compatible Image: CompatibleImage: CompatibleImage: Compatible	Infrastructure Compatible Vulnerable Vulnerable Zone 1 Image: Compatible Image: Compatible Image: Compatible Image: Compatible Zone 1 Image: Compatible Image: Compatible Image: Compatible Image: Compatible Zone 2 Image: Compatible Image: Compatible Image: Compatible Image: Compatible Zone 2 Image: Compatible Image: Compatible Image: Compatible Image: Compatible Zone 3a Exception Test Image: Compatible Image: Compatible Zone 3b Exception Test Image: Compatible Image: Compatible Image: Image: Compatible Exception Image: Compatible Image: Compatible Image: Compatible Image: Image: Compatible Exception Image: Compatible Image: Compatible Image: Compatible Image: Image: Compatible Exception Image: Compatible Image: Compatible Image: Compatible Image: Image: Compatible Exception Image: Compatible Image: Compatible Image: Compatible Image: Compatible Exception Image: Compatible Image: Compatible Image: Compatible Image: Compatible Exception Image: Compatible Image: Compatible Image: Compatible

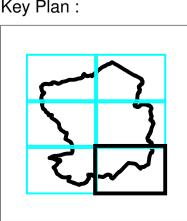
: Development should not be permitted

PPS25: Flood Risk Vulnerability Classification

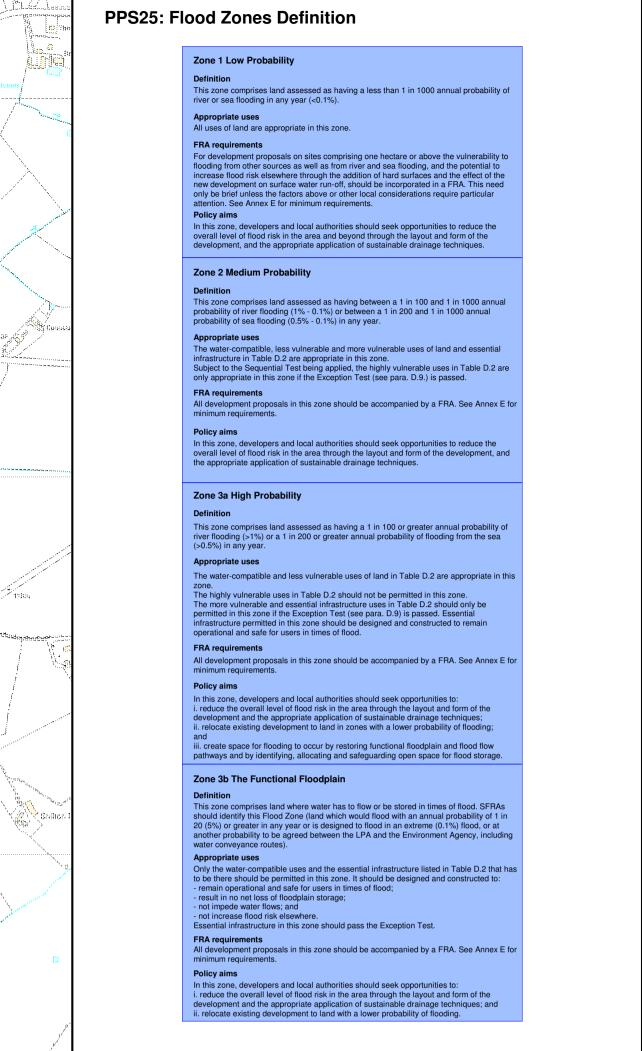
Essential Infrastructure	 Essential transport infrastructure (including mass evacuation routes) which has to cross the area at risk, and strategic utility infrastructure, including electricity generating power stations and grid and primary substations.
Highly Vulnerable	Police stations, Ambulance stations and Fire stations and Command Centres and telecommunications installations required to be operational during flooding. Emergency dispersal points. Basement dwellings. Caravans, mobile homes and park homes intended for permanent residential use. Installations requiring hazardous substances consent.19
More Vulnerable	 Hospitals. Residential institutions such as residential care homes, children's homes, social services homes, prisons and hostels. Buildings used for: dwelling houses; student halls of residence; drinking establishments; nightclubs; and hotels. Non-residential uses for health services, nurseries and educational establishments. Landfill and sites used for waste management facilities for hazardous waste.20 Sites used for holiday or short-let caravans and camping, subject to a specific warning and evacuation plan.
Less Vulnerable	 Buildings used for: shops; financial, professional and other services; restaurants and cafes; hot food takeaways; offices; general industry; storage and distribution; non-residential institutions not included in 'more vulnerable'; and assembly and leisure. Land and buildings used for agriculture and forestry. Waste treatment (except landfill and hazardous waste facilities). Minerals working and processing (except for sand and gravel working). Water treatment plants. Sewage treatment plants (if adequate pollution control measures are in place).
Water-compatible Development	 Flood control infrastructure. Water transmission infrastructure and pumping stations. Sewage transmission infrastructure and pumping stations. Sand and gravel workings. Docks, marinas and wharves. Navigation facilities. MOD defence installations. Ship building, repairing and dismantling, dockside fish processing and refrigeration and compatible activities requiring a waterside location. Water-based recreation (excluding sleeping accommodation). Lifeguard and coastguard stations. Amenity open space, nature conservation and biodiversity, outdoor sports and recreation and essential facilities such as changing rooms. Essential ancillary sleeping or residential accommodation for staff required by uses in this category, subject to a specific warning and evacuation plan.



			Rev.	Ву	Date	Description		
Drawn By	:- A J Bryan	Revision	Drawi	ng Scale	:- 1:10	,000	Drawing No.	:- WB/CSWC/DRAWING - 020
Checked By	:- B L Dunn	- Status	Sheet	No.	:- 6 of	6	Date	:- 13 September 2007
Approved By	:- J R Parkin	DRAFT	Plot S	cale	:- 1:1	@ A1	Issuing Office	:- Birmingham



1	Legend:-	Council Boundary		Recorded Flooding - Canal	Nuneaton Bedworth
		Main River	•	Recorded Flooding - Artificial Drainage	Town Hall Coton Road Nuneaton Warwickshire
		Flood Zone 2 (Medium Probability)	•	Recorded Flooding - Surface Water	CV11 5AA
		Flood Zone 3a (High Probability)		Recorded Flooding - Fluvial	www.halcrow.com
		Flood Zone 3b (Functional Floodplain)	۵	Recorded Flooding - Unknown	Lyndon House 62 Hagley Road Edgbaston Birmingham B16 8PE



PPS25: Flood Risk Vulnerability and Flood Zone "Compatibility"

Vu	lood Risk Inerability assification	Essential Infrastructure	Water Compatible	Highly Vulnerable	More Vulnerable	Less Vulnerable
	Zone 1	~	√	√	✓	✓
Zone	Zone 2	~	1	Exception Test Required	~	~
Flood	Zone 3a	Exception Test Required	1	×	Exception Test Required	~
	Zone 3b "functional floodplain"	Exception Test Required	~	×	×	×

: Development should not be permitted

PPS25: Flood Risk Vulnerability Classification

Essential Infrastructure	 Essential transport infrastructure (including mass evacuation routes) which has to cross the area at risk, and strategic utility infrastructure, including electricity generating power stations and grid and primary substations. 					
Highly Vulnerable	 Police stations, Ambulance stations and Fire stations and Command Centres and telecommunications installations required to be operational during flooding. Emergency dispersal points. Basement dwellings. Caravans, mobile homes and park homes intended for permanent residential use. Installations requiring hazardous substances consent.19 					
More Vulnerable	 Hospitals. Residential institutions such as residential care homes, children's homes, social services homes, prisons and hostels. Buildings used for: dwelling houses; student halls of residence; drinking establishments; rightclubs; and hotels. Non-residential uses for health services, nurseries and educational establishments. Landfill and sites used for waste management facilities for hazardous waste.20 Sites used for holiday or short-let caravans and camping, subject to a specific warning and evacuation plan. 					
Less Vulnerable	Buildings used for: shops; financial, professional and other services; restaurants and cafes; hot food takeaways; offices; general industry; storage and distribution; non-residential institutions not included in 'more vulnerable'; and assembly and leisure. Land and buildings used for agriculture and forestry. Waste treatment (except landfill and hazardous waste facilities). Minerals working and processing (except for sand and gravel working). Water treatment plants. Sewage treatment plants (if adequate pollution control measures are in place).					
Water-compatible Development	 Flood control infrastructure. Water transmission infrastructure and pumping stations. Sewage transmission infrastructure and pumping stations. Sand and gravel workings. Docks, marinas and wharves. Navigation facilities. MOD defence installations. Ship building, repairing and dismantling, dockside fish processing and refrigeration and compatible activities requiring a waterside location. Water-based recreation (excluding sleeping accommodation). Lifeguard and coastguard stations. Amenity open space, nature conservation and biodiversity, outdoor sports and recreation and essential facilities such as changing rooms. Essential ancillary sleeping or residential accommodation for staff required by uses in this category, subject to a specific warning and evacuation plan. 					

